Road Transport (General) Application of Road Transport Legislation Declaration 2011 (No 6)

Disallowable instrument DI2011—286

made under the

Road Transport (General) Act 1999, section 12 (Power to include or exclude areas in road transport legislation)

1 Name of instrument

This instrument is the *Road Transport (General) Application of Road Transport Legislation Declaration 2011 (No 6).*

2 Commencement

This instrument commences on 28 October 2011.

3 Declaration

I declare that the road transport legislation does not apply to a road or road related area that is a special stage of the 2011 National Capital Rally.

4 Period of effect of declaration

The declaration has effect on 28 and 29 October 2011 in relation to a special stage for the event for any period beginning when an event official declares (however described) the stage active for a testing session, media event, corporate ride day or rally competition and ending when an event official declares (however described) the stage inactive.

5 Definitions

In this instrument:

event means the:

- a) 2011 National Capital Rally media day on 28 October 2011; and
- b) 2011 National Capital Rally on 29 October 2011.

special stage, for the event, means a road or road related area identified for the event on the attached maps:

- Special Stage A Media Day;
- Special Stage B Media Day;

- Special Stage 1 East West;
- Special Stage 2 Oakey Creek;
- Special Stage 3 Old Kowen Road I;
- Special Stage 4 River Road I;
- Special Stage 5 Fearnside Way I;
- Special Stage 6 Old Kowen Road II;
- Special Stage 7 River Road II; and
- Special Stage 8 Fearnside Way II.

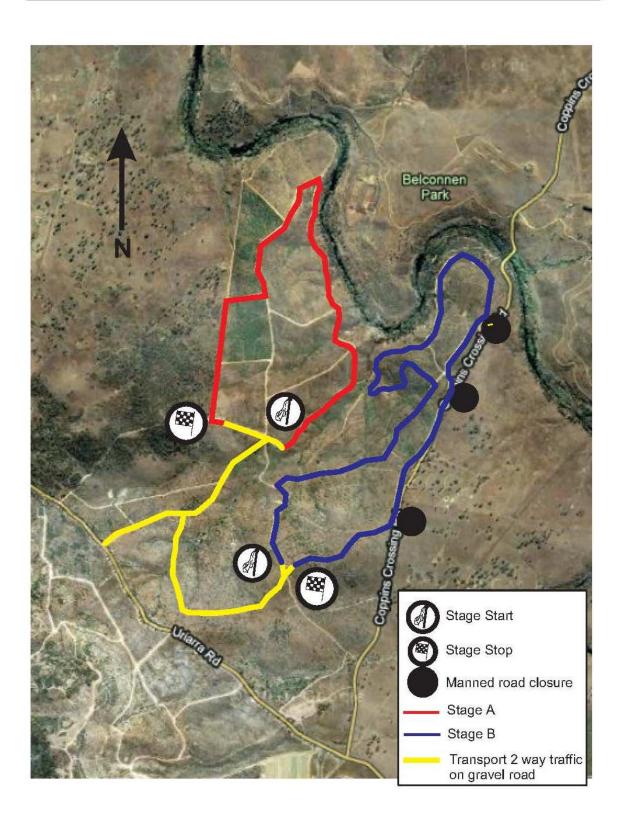
6 Expiry

This instrument expires on 30 October 2011.

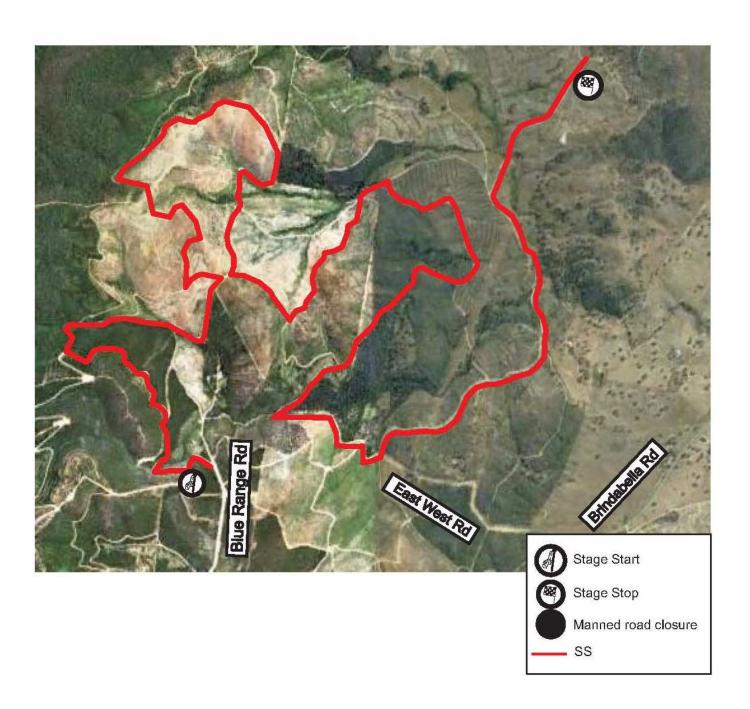
Simon Corbell Attorney General

25 October 2011

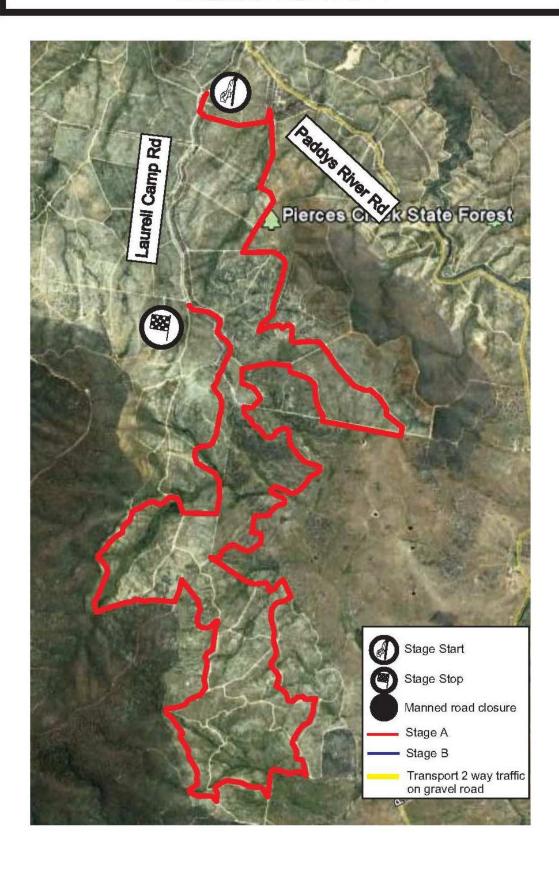
2011 National Capital Rally Media Day SS A & SS B Bluetts October 28 2011

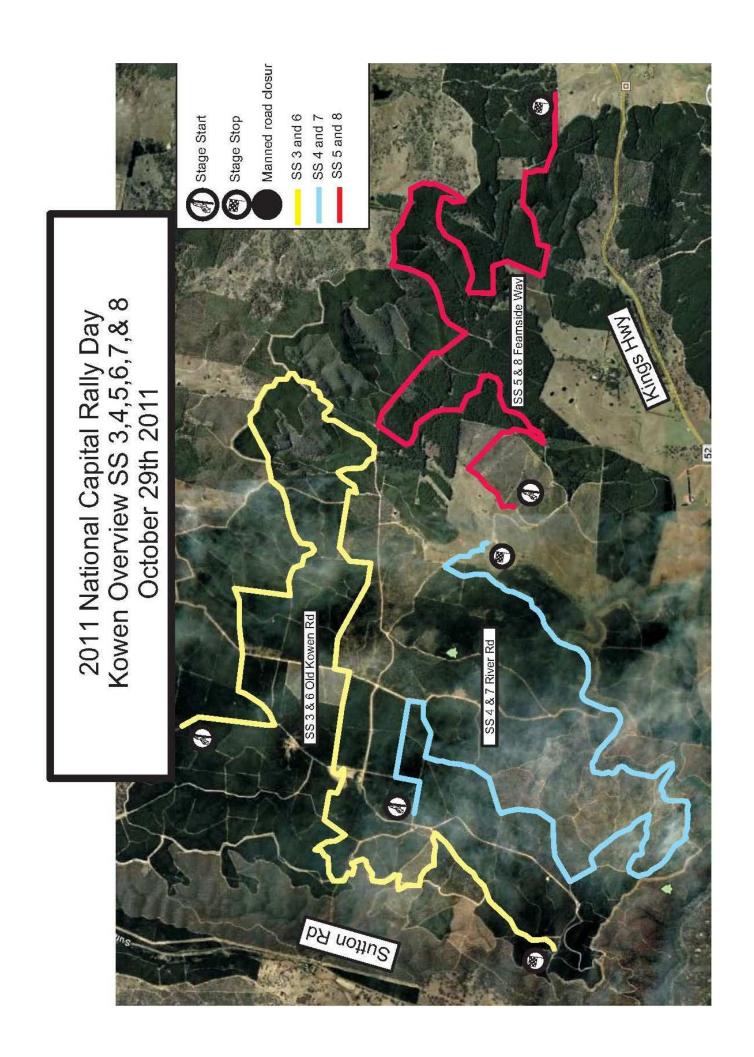


2011 National Capital Rally Day SS 1 East West October 29th 2011



2011 National Capital Rally SS 2 Oakey Creek October 29th 2011





Stage Name Comp in Time Fig. Comp in Time Comp in Time						Itine	Itinerary						
Stage Name Krns Krns Krns Time Ave. Speed "00" Slewards "00" Car 1 Start Time Car 7 Time Car 7 Allowed Speed Slewards "00" Slewards "00" Car 1 "00" Car 1 Start Time Car 7 Time Car 7 Time Car 7 Allowed Speed Car 7 "00" Car 7 Car 7 <th></th> <th></th> <th></th> <th></th> <th>2011 NA</th> <th>Z9/10</th> <th>CAPITA 0/2011</th> <th>IL RALI</th> <th>>. \ \ \ \ \ \ \ \ \ \ \ \ \ \ \ \ \ \ \</th> <th>f</th> <th></th> <th></th> <th></th>					2011 NA	Z9/10	CAPITA 0/2011	IL RALI	>. \ \ \ \ \ \ \ \ \ \ \ \ \ \ \ \ \ \ \	f			
Liaison 1 35.00 0.00 0.10 210.00 10:30 10:35 11:15 11:30 12:28 Cast West SS 1 31.31 15.85 0:15 125.24 10:30 10:35 11:36 11:36 12:34 12:41 Coakey Creek SS 2 80.77 27.14 0:45 107.69 11:01 11:26 11:46 12:49 12:47 Piewer Road I SS 3 16.24 15.17 0:20 48.72 12:42 13:07 13:27 12:49 13:47 Fearnside Ways I SS 3 4.81 15.17 0:20 48.72 12:42 13:07 13:07 13:07 14:40 Fearnside Ways I SS 6 4.81 15.25 31:63 13:05 13:05 14:30 14:35 15:49 15:03 Liason 2 2.25 0:50 29:10 15:04 15:29 16:34 17:05 Piewer Road II SS 7 16.24 15:17 16:25 16:24 16:35		Stage Name	Dist in Kms	Comp in Kms	Service Time minutes	Time	Ave. Speed	000	"00" Closed to Stewards	0	Start Time Car 1	Start Time Car 30	Start Control Close
East West SS 1 31.31 15.85 0:15 125.24 10:43 11:08 11:28 11:43 11:43 12:41 Oakey Creek SS 2 80.77 27.14 0:45 0:45 107.69 11:01 11:26 11:46 12:04 12:59 Pold kowen Rd I SS 3 18.24 15.17 0:20 48.72 12:42 13:07 13:24 13:40 13:40 Fearnside Ways I SS 3 44.81 15.42 35 1:25 31.63 13:05 13:07 14:05 15:03 Liaison 2 4.81 15.42 35 1:25 31.63 13:05 15:33 16:04 17:02 Old Kowen Rd II SS 6 24.25 18.62 25 0:50 29.10 15:04 15:04 17:05 Pearnside Way II SS 8 56.68 15.17 48.72 15:57 16:25 16:45 16:04 17:55 Pearnside Way II SS 8 56.68 15.17 48.72 15:57	TC: 0	Liaison 1	35.00	0.00		0:10	210.00	10:30	10:55	11:15	11:30	12:28	12:48
Old kowen Rd I SS 2 80.77 27.14 0.45 107.69 11:01 11:26 11:46 12:01 12:59 Old kowen Rd I SS 3 24.25 18.62 25 0:50 58.20 11:49 12:14 12:34 12:49 13:47 Fearnside Ways I SS 3 16.24 15.17 0:20 48.72 12:42 13:07 13:42 14:40 Fearnside Ways I SS 3 44.81 15.42 35 1:25 31.63 13:07 13:07 14:30 15:03 Liaison 2 4.28 0.00 20 20 14:33 14:58 15:33 16:34 Old Kowen Rd II SS 6 24.25 18.62 25 0:50 29:10 15:04 15:04 17:05 Fearnside Way II SS 8 56.68 15.17 48.58 16:20 16:25 16:45 16:57 16:57 16:57 16:30 18:30 19:28	TC: 1	East West SS 1	31.31	15.85		0.15	125.24	10:43	11:08	11:28	11:43	12:41	13:01
Cold kowen Rd I SS 3 24.25 18.62 25 0.50 58.20 11.49 12.14 12.34 12.49 13.47 River Road I SS 4 15.17 2.2 0.20 48.72 12.42 13.07 13.27 14.40 14.40 Fearnside Ways I SS 5 44.81 15.42 35 1.25 31.63 14.58 15.18 14.40 15.03 14.40 15.03 14.40 15.03 16.31 16.32 16.32 16.32 16.34 16.34 16.34 16.34 16.34 16.34 16.34 16.34 16.34 16.34 16.34 16.34 <	TC: 2	Oakey Creek SS 2	80.77	27.14		0:45	107.69	11:01	11:26	11:46	12:01	12:59	13:19
Fearnside Ways I SS 5 44.81 15.17 15.42 35 12.54 31.63 12.42 13.05 13.07 13.05 13.27 13.05 13.24 14.05 14.40 15.03 Fearnside Ways I SS 6.68 15.24 16.24 15.17 15.42 35 12.55 31.63 13.05 14.58 15.13 14.58 15.13 15.18 15.33 15.33 16.31 15.03 16.31 Liaison 2 4.28 0.00 0.00 0.05 0.05 51.36 15.04 15.04 15.41 15.42 15.05 15.42 15.04 15.05 15.04 15.05 15.04 15.05 17.02 16.34 15.05 17.02 16.34 15.05 17.10 16.30 16.35 16.30 16.35 17.10 16.30 16.30 16.35 16.30 16.35 17.10 16.30 16.35 16.30 16.30 16.35 16.35 16.35 16.30 16.3	TC: 3	Old kowen Rd I SS 3	24.25	18.62	25	03:0	58.20	11:49	12:14	12:34	12:49	13:47	14:07
Fearnside Ways I SS 5 44.81 15.42 35 1.25 31.63 13:05 13:50 14:05 15:03 15:03 15:03 15:03 15:03 15:03 15:03 15:03 15:03 15:03 15:03 15:03 15:03 15:03 15:03 15:03 16:24 15:15 15:15 15:24 15:24 15:24 15:24 15:25 16:24 15:25 16:24 17:02 17:02 17:02 17:02 17:25 18:18 17:25 17:25 17:25 18:18 17:25 18:18 17:25 17:25 18:18 17:25 18:18 17:25 18:18 17:25 18:18 18:18 18:18 18:18 18:18 18:18 18:18 18:18 18:18 18:18 18:18 18:18 18:18	TC: 4	River Road I SS 4	16.24	15.17		0:50	48.72	12:42	13:07	13:27	13:42	14:40	15:00
Maximum time will be commander will be commander will be commander by the command of the	TC: 5	Fearnside Ways I SS 5	44.81	15.42	35	1:25	31.63	13:05	13:30	13:50	14:05	15:03	15:23
3 Liaison 2 4.28 0.00 0.05 51.36 14:56 15:21 15:41 15:56 16:54 15:56 16:54 15:56 16:54 15:56 17:02 17:55 16:54 15:49 15:49 15:49 17:55 17:55 17:55 17:55 17:55 17:55 17:55 18:18 18:18 18:18 18:18 18:28 18:18 18:30 19:28 18:28 18:20 18:30 19:28	TC: 5A	Regroup	ш	aximum tir	1200	0:50		14:33	14:58	15:18	15:33	16:31	16:51
Old Kowen Rd II SS 6 24.25 18.62 25 0.50 29.10 15.04 15.29 15.49 16.04 17.02 17.02 River Road II SS 7 16.24 15.17 0.20 48.72 15.57 16.22 16.42 17.55 17.55 17.55 17.30 17.55 18.18 18.18 19.28	TC: 5B	Liaison 2	4.28	0.00		0:05	51.36	14:56	15:21	15:41	15:56	16:54	17:14
River Road II SS 7 16.24 15.17 0:20 48.72 15.57 16:22 16:42 16:45 17:55 17:55 17:55 17:55 17:55 18:18 18:18 Weston Finish 16.24 15.42 16:20 16:20 16:45 17:05 17:30 17:35 18:18 18:18	TC: 6	Old Kowen Rd II SS 6	24.25	18.62	25	05:0	29.10	15:04	15:29	15:49	16:04	17:02	17:22
Fearnside Way II SS 8 56.68 15.42 1.10 48.58 16.20 16.45 17.05 17.20 18.18 Weston Finish 15.42 17.30 17.55 18.15 18.30 19.28	TC: 7	River Road II SS 7	16.24	15.17		0:20	48.72	15:57	16:22	16:42	16.57	17:55	18:15
Weston Finish 19:28	TC: 8	Fearnside Way II SS 8	56.68	15.42		1:10	48.58	16:20	16:45	17:05	17:20	18:18	18:38
	1C: 9	Weston Finish						17:30	17:55	18:15	18:30	19:28	19:48