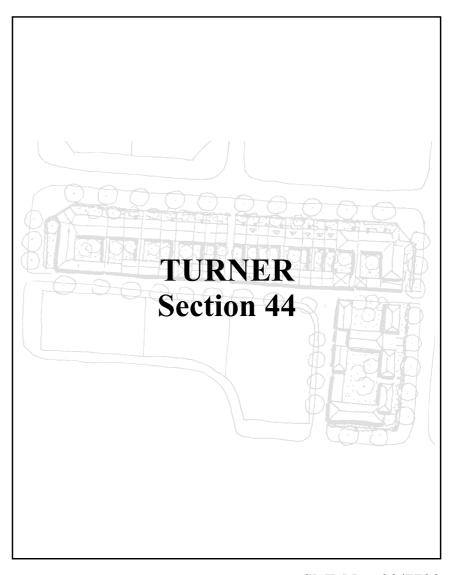
# MASTER PLAN



SMP No. 99/7729



Planning and Land Management February 2000



# **CONTENTS**

INTRODUCTION	3
Background	
Implications of the section master plan	3
Statutory basis	
Effect	
Interpretation	4
CONTEXT	5
Public amenities	
Street pattern and indicative traffic volumes	6
Heritage issues	8
ANALYSIS	9
Relationship to Existing LAPAC, Community Value Statement	9
Existing Configuration	
Existing vegetation	12
Existing hydraulic services & electrical supply	13
Existing driveways, footpaths and street parking zones	14
Block Dimensions	
Known lessee information	
IMPLEMENTATION	17
Control Plan	
Development outcome drawings	
Required improvements to public and private areas	

Housing type guidelines
Architectural guidelines
Urban design principles
- Attachment A
- Attachment B
- Attachment C

#### INTRODUCTION

The Section Master Plan is a comprehensive, integrated plan for the incremental renewal of Section 44, Turner (Residential Area B11). The Section Master Plan is required before an application for residential redevelopment (other than for single houses and dual occupancies) can be approved in these areas.

## **Background**

Over the last two years the Planning and Land Management (PALM) has undertaken a number of studies of the inner North Canberra B1 Area. These studies have included input from professional associations, the Ministers Urban Design Advisory Committee, the development and construction industries, individual lessees and residents, resident associations in inner North Canberra and Local Area Planning Advisory Committees. In addition, a separate and comprehensive investigation of all residential codes and guidelines (the ACT Code Review) is underway. The first outcome of that review process was Variation to the Territory Plan No:109 which establishes new redevelopment areas and policies for selected parts of inner north Canberra.

The Standing Committee on Planning and Environment, of the ACT Legislative Assembly, reinforced the need for section master plans in their report to the Assembly (November 1997). The Committee recommended that section master plans should be prepared for B11 and B12 areas of North Canberra in consultation with the community. In particular, this Committee recommended that PALM be responsible for the preparation of section master plans.

Section master plans may be reviewed at any time in the future, however any amendment would be subject to the same public consultation and approval process as required in preparing the original section master plan.

## Implications of the section master plan

The section master plan will assist:

- lessees who do not wish to redevelop to contribute to the planning framework for their section
- developers in understanding the requirements for retaining residential amenity in their proposal.

In particular, the section master plan addresses issues for blocks where lessees are:

- considering redevelopment at some time in the future, and are not opposed to the
  adjoining lessee maximising their development opportunities consistent with the
  approved section master plan such lessees may support the adjoining lessee building to
  the side boundary (ie a designed and constructed future shared wall), consistent with the
  Control Plan.
- 2. not considering redevelopment of their block in the foreseeable future and wish to retain their amenity this will mean that adjoining lessees will need to have particular regard to overshadowing, overlooking, setbacks, landscape retention etc. In such cases both lessees are unlikely to achieve the maximum redevelopment potential from their properties (eg. plot ratio may be less than that permitted by the Territory Plan).

## **Statutory basis**

Under section 8 of the *Land (Planning and Environment) Act 1991* (the Act) the Territory, the Executive, a Minister or a Territory authority shall not do any act or approve the doing of any act that is inconsistent with the Territory Plan. Following the approval/gazettal of the draft Variation to the Territory Plan No.109 a consequential Executive Direction under s.37 of the Act was published in the Gazette of 20 July 1998. In response Planning and Land Management prepared a Practice Direction (No.6/98) establishing the procedure for the drafting, notification and approval of Master Plans.

The Territory Plan specifies, in relation to the B11 and B12 areas, that multi-unit development consisting of more than two dwellings shall be in accordance with an approved Section Master Plan.

#### **Effect**

In considering a proposal for multi-unit development for more than two dwellings in the B11 and B12 Areas, PALM will assess the development against the relevant approved Section Master Plan for the area (as provided for by section 2.2, Part A3 of the Territory Plan).

In assessing dual occupancy proposals, any existing approved Section Master Plan for that area will be treated as a matter for consideration under Part 1.1 (t) of Appendix I of the Territory Plan.

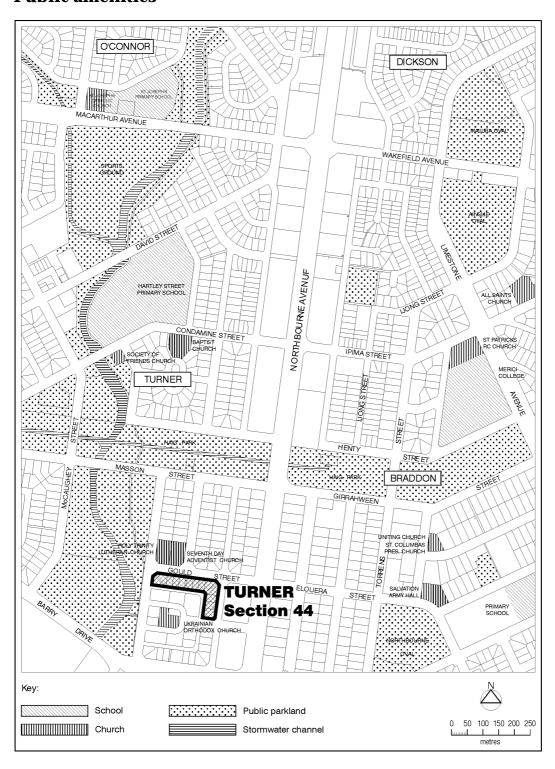
## Interpretation

Specific provisions of the Implementation section of the Section Master Plan are considered "*Acceptable Standards*" under the Code. The Acceptable Standards are the standards considered to satisfy the relevant "*Performance Criteria*" so that, generally, no further evidence of performance is required.

Unless the contrary intention appears, strict compliance with the provisions of the implementation Section of this Master Plan is not required, provided the Proponent can demonstrate to the satisfaction of the relevant authority that the proposal will substantially comply with the intention of this Master Plan. Only formal and minor deviations from a strict interpretation of the Master Plan will be considered.

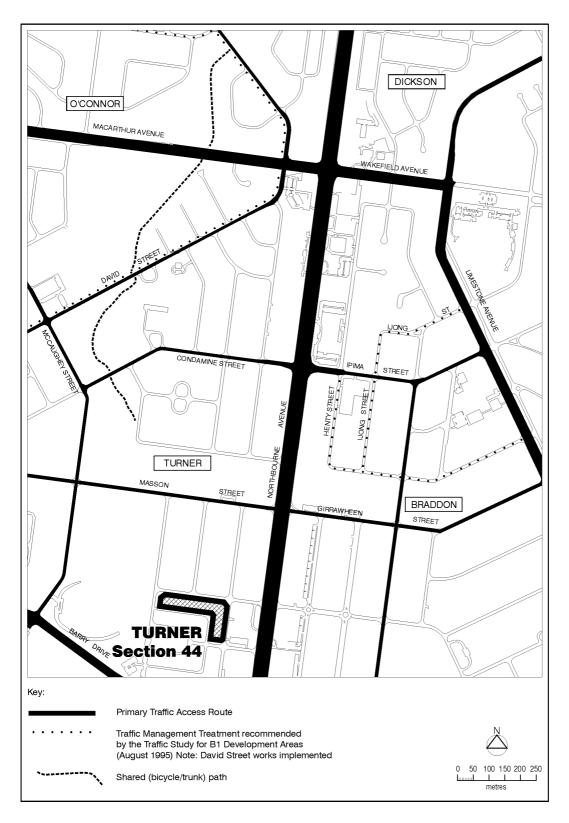
## CONTEXT

#### **Public amenities**



The major amenities in the area are Haig Park and the Sullivans Creek open space corridor. This corridor provides a pedestrian/cycle link between the employment and commercial centres areas of Dickson, Australian National University and Civic. The section is adjacent to Haig Park and near the Sullivans Creek open space corridor which contains a trunk cycle path, footpaths and playgrounds, and connects to major facilities such as Lyneham High School, St Josephs Primary School and Turner Primary School. A number of community facilities are located in the immediate area, including a childcare centre, senior citizens club, and three churches.

## Street pattern and indicative traffic volumes



The ACT Government policy to implement the B11 and B12 Area Specific Policy is based, in part, on good existing traffic management and road infrastructure. This is documented in:

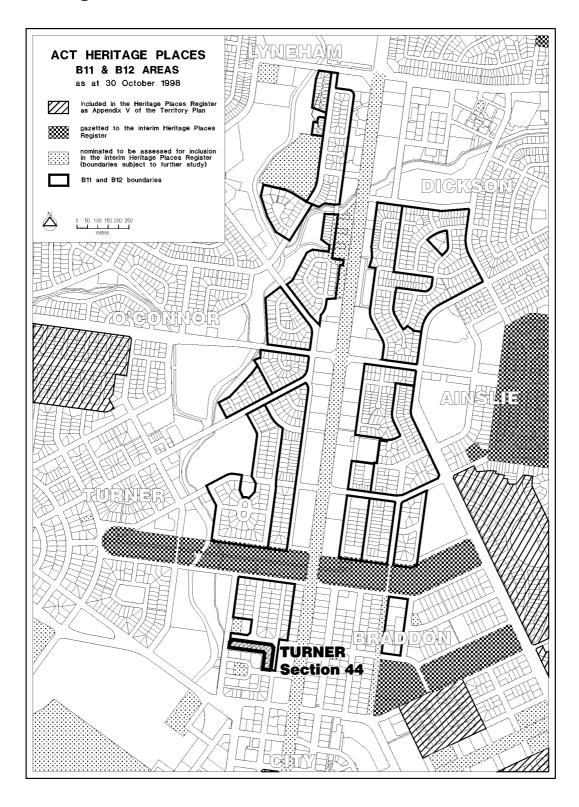
- "Having a Say" Report on community consultation on the Gungahlin External Travel Study: Lansley, Hayes and Storer Pty Ltd (1989)
- Northbourne Avenue Traffic Management Strategy: Arup Transportation Planning (1995)

- Traffic Study for B1 Development Areas North Canberra: Arup Transportation Planning (1995)
- Mouat/Ginninderra Drive Review: R J Nairn and Partners Pty Ltd et al (1996)
- Series of recent local area traffic management (LATM) studies in Watson and Downer (1996), Lyneham, O'Connor and Turner (1996) and Ainslie and Dickson (1997).
- John Dedman Parkway Preliminary Assessment: Maunsell Pty Ltd (1997)
- Recent traffic volume counts in the B11 and B12 Areas

These studies collectively support the potential development provided in the B11 and B12 Areas. They provide the basis for determining that the traffic flows on streets in these areas will not increase above reasonable levels and will not significantly affect the level of residential amenity, having regard to the over-riding policy objective associated with urban consolidation.

Local Area Traffic Management devices (LATM's) are being installed as part of ongoing management program for these areas (such as the works constructed in David Street, Turner and Torrens Street Braddon). Other LATM's will be installed as necessary or as identified through the section master plan process.

# Heritage issues



For this section there are no sites included on the

- Heritage Place Register (Appendix V of the Territory Plan)
- Gazetted in the Interim Heritage Places Register, or
- Nominated to be assessed for inclusion in the Heritage Places Register.

## **ANALYSIS**

## Relationship to Existing LAPAC, Community Value Statement

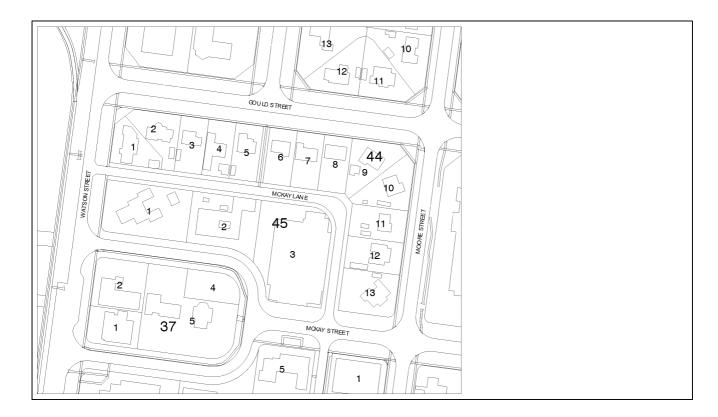
This section master plan has been prepared in the context of the Local Area Planning Advisory Committee (LAPAC) Area 1, "*Community Value Statement for Turner, O'Connor and Lyneham*" 1996 (Note: while the boundaries of the LAPAC's in north Canberra have changed, this Community Value Statement is still relevant to this area).

The section master plan is consistent with a number of the specific values held by the community for the area. The following summarises the response to specific values:

- 1. *Nature strips* the plan aims to protect existing street trees by generally retaining and upgrading existing driveways in the same material
- 2. *Trees and landscaping* the plans identify street trees and significant trees on blocks which are required for retention in development schemes
- 3. *Solar access* the plans identify building types suitable for particular block orientations to maximise solar access for new dwellings. In some cases optimum solar access is "traded-off" to ensure provision of street frontage and useable private open space (see 7 and 11 below)
- 4. *Footprint* implementation of the Territory Plan policies for the area by varying plot ratios and height restrictions. The policy introduced for the B11 and B12 Areas is intended to reduce the scale and quantity of development the further a block is from commercial, employment centres and the Northbourne Avenue corridor. Specifically, the plans aim to restrict building footprints and nominate preferred outcomes to retain gardens, indicate development locations for primary building envelopes, garages, access and open space
- 5. *Traffic* the plan minimises access to blocks along higher traffic volume roads and provides opportunities for local area traffic management
- 6. *Parking* the plan requires parking areas to be generally located to the rear of blocks to minimise the visual impact of garages on the street. Basement parking areas are located to minimise basement ventilation openings and impacts on adjacent residents
- 7. *Streetscape/setback* the buildings are limited to three storeys (12.0 metres). Setbacks respond to the existing built and landscape character along streets. Materials and colours of proposals are to be sympathetic to the built character of the area
- 8. *Block amalgamation* the plan provides options for block amalgamations or individual redevelopment of blocks. Any proposals for redevelopment must address the intentions of the section master plan
- 9. *Social equity and diversity* the plan provides options for a range of dwelling types, sizes and locations, including variety of private gardens and private open space

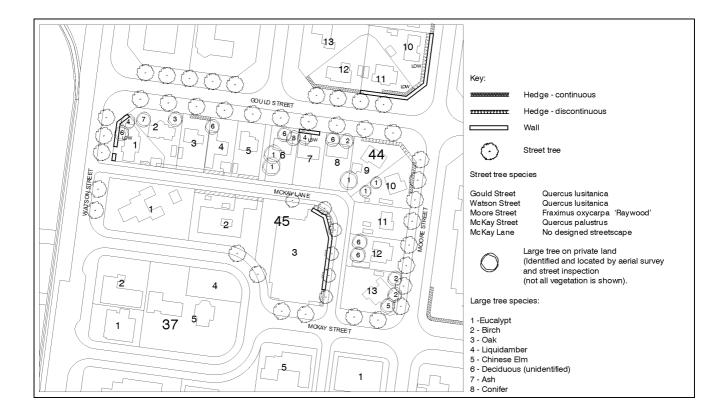
- 10. Architectural quality the plan requires buildings to respond to existing built and landscape character. Sustainable building forms which address issues such as solar access, natural ventilation, energy efficiency, diversity, public amenity and safety, privacy are encouraged
- 11. *Community interaction* the plan encourages dwelling types which maintain individual privacy between residents while providing active frontages to streets and passive surveillance from dwellings over public land
- 12. *Protection of amenity during construction* the plan identifies those blocks which are required to have an integrated and concurrent development proposal (say for existing attached dwellings) and/or block amalgamations to protect the amenity of attached lessees
- 13. *Consultation* the results of the lessee questionnaire, individual meetings with lessees, LAPAC meetings and other public meetings is incorporated where appropriate. The section master plans reflect the known intentions of those lessees which have indicated that they do not wish to redevelop. The plans take this information into account and indicate possible options for the non-redevelopment of these blocks. In addition, formal public notification of the draft section master plans is undertaken.

# **Existing Configuration**



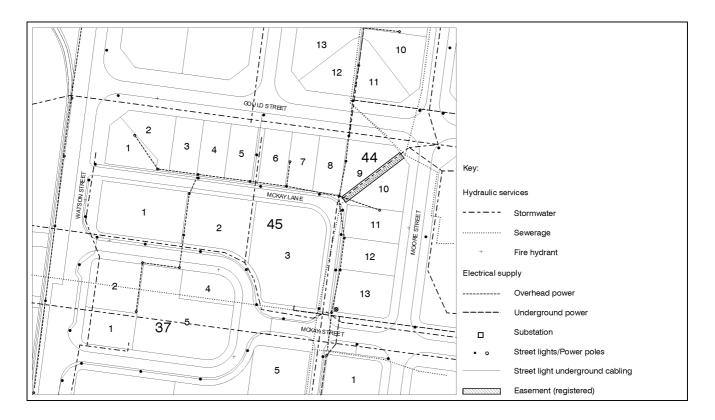
- Section 44 is bounded by Watson Street (west), Gould Street (north), Moore Street (east) and McKay Lane (south)
- Sullivans Creek Reserve is across Watson Street
- A number of community facilities are located directly adjacent to Section 44, including a childcare centre, the Seventh Day Adventist Church, the Finnish Holy Trinity Lutheran Church and the Ukrainian Orthodox Church.
- There are 13 residential blocks which contain single detached dwellings
- Block 10 is used for home business purposes.

## **Existing vegetation**



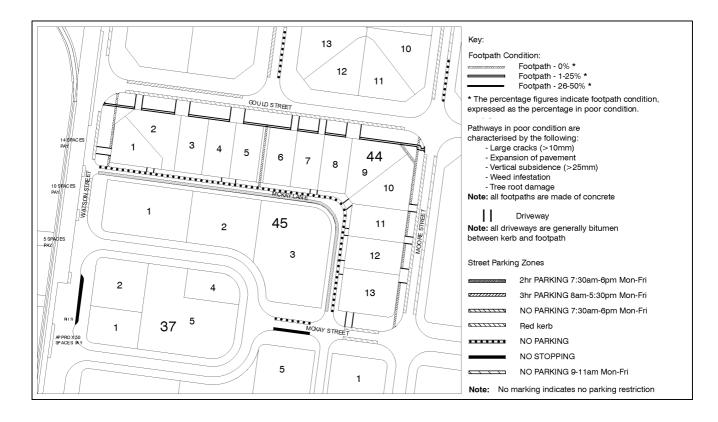
- Street trees are in generally good condition on the streets bounding the section.
   However, it should be noted that Canberra Urban Parks and Places have commenced a street tree replacement program in Moore Street
- McKay Lane has no designed street tree theme. Some small trees are established on the opposite verge, bounding Section 45
- Hedges provide an attractive frontage and privacy to a number of blocks.

# **Existing hydraulic services & electrical supply**



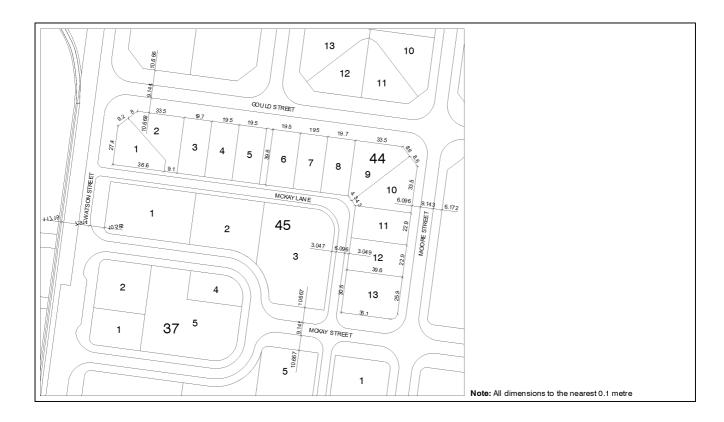
- Stormwater and sewerage are provided to the section. An easement for sewerage runs between Blocks 9 and 10
- Street/pedestrian lighting is provided to streets surrounding the section
- Overhead power lines are generally located along McKay Lane.

# Existing driveways, footpaths and street parking zones



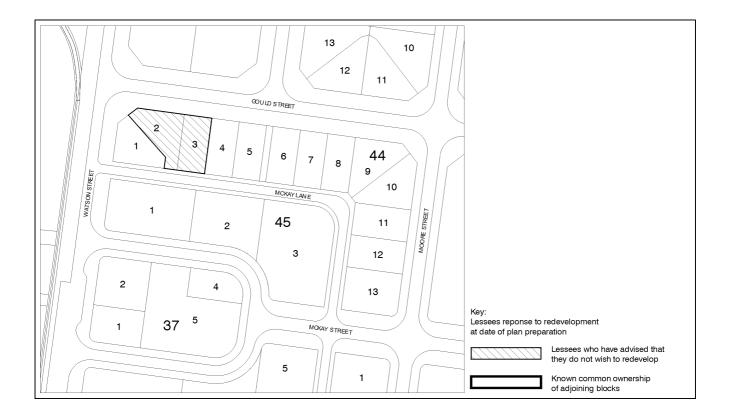
- The footpath to Gould Street has up to 25% poor condition
- Parking restrictions apply along all bounding verges. The opposite side of McKay Lane has 2-hour meter parking. Portions of Watson Street, McKay Lane and Gould Street have either time restricted parking or pay parking.
- A bus stop is situated nearby on Watson Street.

## **Block Dimensions**



• The block depths are around 39 metres, and frontages are between 19 and 36 metres. The blocks are generally regular in shape, with the exception of Blocks 1, 2, 9 and 10.

## **Known lessee information**



# • There is no known common ownership of blocks

As a result of the lessee questionnaire undertaken, individual meetings with lessees and public meetings some lessees have indicated that they do not wish to redevelop. Possible development outcomes drawings take into account this information and indicate a possible development outcome excluding these blocks.

## **IMPLEMENTATION**

#### Design criteria

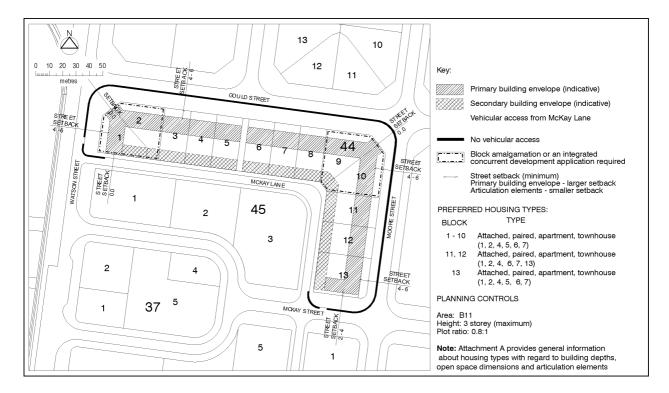
Specific provisions of this Control Plan are "Acceptable Standards" under the Code.

The criteria used to produce the Control Plan for this section are as follows:

- Protect the amenity of residents that do not want to redevelop
- Retain street trees
- Provide for planting and retention of medium to large trees with spreading crowns
- Provide passive surveillance of the streets (including McKay Lane) and Sullivans Creek Reserve
- Utilise McKay Lane for vehicular access and garaging
- Restrict access from Masson Street and Gould Street
- Avoid garages dominating Gould Street, Moore Street, Watson Street and McKay Street frontage
- Maximise street address for new dwellings
- Encourage main dwelling entries to face streets and secondary pedestrian entries to McKay Lane
- Identify appropriate building types
- Identify appropriate parking provision
- Establish an appropriate streetscape
- Provide range of dwelling types on larger development sites.

#### **Control Plan**

The Control Plan is consistent with the Urban Design Principles at Attachment C and the above design criteria.



#### Setbacks

The street setbacks have been established after consideration of site specific issues including; existing building locations, block orientation, existing vegetation, likely private open space location and existing features (such as fences, trees and hedges etc). The two street setback dimensions indicate the minimum setback and the minimum off-set to achieve vertical and horizontal articulation.

The following table sets out other minimum setbacks required to the boundaries of those lessees who have advised that they do not wish to redevelop. These setbacks are considered to meet the Performance Criteria of the Code (Daylight and Sunlight provisions - Section P6.6), and can be applied subject to the documented support of the adjoining lessee .

Section 44 Block	Acceptable standard	
1	Block amalgamation or integrated development required with Block 2	
4	Setback to the western boundary - GFL - 1.0m (min)*	
	UFL (1) – 2.5m (min)**	
	UFL (2) - 7.0m (min)**	
Notes:	Street setbacks are indicated on the Control Plan	
	These setbacks apply only where there is written support for the proposal from the	
	adjoining lessee, otherwise the Acceptable Standard A6.6.3 shall apply.	
	Notwithstanding compliance with the above setbacks, the wall height and roof pitch of	
	buildings shall minimise the overshadowing impact on adjoining blocks.	
	Except where otherwise stated the Code applies	
	Differences in building height between existing dwellings on the adjacent block and	
	dwellings in new development (closest to those existing dwellings) are not more than	
	one storey when viewed from the street, for the full length of the block.	
	The above requirements (setback and building height) may be varied where the	
	development intentions of the adjoining lessee changes, and that change (supporting	
	the proposal) is documented as part of a development application	
	GFL/UFL - means ground floor level/upper floor level	
	* - to be blank walls, windows with high sill windows (minimum 1.7m high) or with	
	obscure glazing or screen walls.	
	** - overlooking provisions of the Code also apply.	

#### Dual occupancies

Where dual occupancy is proposed, the placement of buildings are to have regard for the Design Criteria and are to apply Housing Types 1, 2 or 9 (see Attachment A for details).

#### McKay Lane

To encourage habitable space overlooking the lane, building height to the lane is to be a minimum of two storey (except where basement car parking provided). Garages fronting the lane are permitted. One pedestrian entrance per existing block is to be provided to the lane.

#### Parking

The draft ACT Parking and Access Guidelines (October 1997) set out the objectives for the provision of parking and the minimum parking provision rates for developments. A lesser provision may be accepted if it can be demonstrated that the objectives can still be met by a lesser rate. Specifically, the guidelines allow for a reduction in rates where there is good accessibility to public transport and social, commercial use and employment etc.

The objectives for provision of parking and vehicular access in Residential Land Use Policy areas of the Territory Plan are to ensure:

- Amenity is not unacceptably affected and design and siting requirements are met
- Safety no traffic hazards are created by parking and access, safety of all users especially pedestrians and cyclist is considered and the surveillance of parking areas by people using neighbouring areas is created
- Efficiency the parking generated does not unacceptably affect the efficient functioning of traffic and access to neighbouring areas and adequate parking is provided for the demand generated
- Access is safe and efficient for residents and visitors
- Non-residential uses the amenity of surrounding residential areas and the character of the streetscape will not be adversely affected by the provision of parking and access

This section is located in close proximity to:

- employment (particularly Civic, Braddon mixed use commercial area, education and research (ANU, CSIRO), Northbourne Avenue corridor)
- commercial uses (shops, offices, services etc)
- community facilities (schools, child care, churches, health facilities, open space etc), and
- shared (trunk) cycle paths.

In addition, the section has:

- good access to public transport
- some on-street parking restrictions to bounding streets, and
- generally a low vehicle speed environment.

These factors are considered to demonstrate that the objectives of the draft ACT Parking and Vehicular Access Guidelines are met by the following provision:

Resident parking (minimum)

- 1.0 space/unit for single bedroom dwellings (this provision rate is consistent with the draft Guidelines)
- 1.0 spaces/unit for dwellings with two or more bedrooms (*draft Guidelines provision rate is 2 spaces*)
- Visitor parking (at the draft Guidelines rate of 1 space per 4 dwellings) may be permitted on-street where short stay parking (two to three hours) traffic control devices are installed (this locational requirement is consistent with the draft Guidelines)

#### • Block amalgamation or Integrated Development requirements

The Control Plan generally allows any block to be redeveloped at any time. However, some blocks have awkward boundary configurations and/or shared walls with adjoining dwellings. In response to these type of blocks and in order to achieve the intentions of the Control Plan, the lessee are required to:

- 1. amalgamate their blocks into a single block OR
- 2. lodge concurrent development applications for each block where:
  - the proposal is consistent with the Control Plan
  - the development application is based on an integrated plan
  - the proposal has the written consent of all affected lessees.

### Housing Mix

On sites larger than 4000m2 a range of dwelling type and sizes are to be provided (ie one, two and three bedroom apartments and townhouses).

### Shared driveways and accessways

Where shared driveways and internal accessways are proposed by one or more lessee's, they are required to:

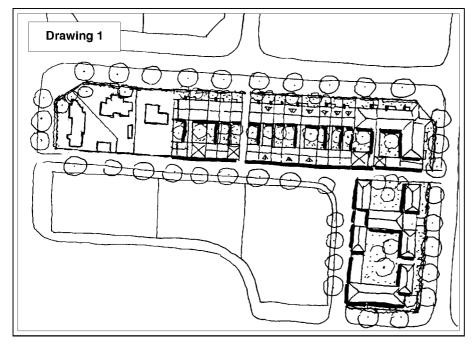
- be consistent with the Control Plan
- vary their lease(s) to include clauses which address issues such as, elements to be provided (eg. lighting, landscaping), easements, access and maintenance.

#### Mixed use commercial

Opportunities for mixed use commercial purposes are available to developments subject to the provisions of draft Variation to the Territory Plan No:139 and which address Gould Street, Moore Street McKay Street

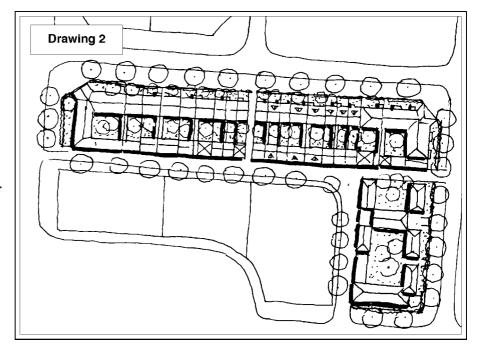
## **Development outcome drawings**

These drawings illustrate how the redevelopment of the section may proceed within current known constraints such as lessee intentions, tree retention and other factors (Drawing No:1). As these constraints change over time the development may move towards an eventual development outcome (Drawing No:2) which is considered to meet the intentions of the Control Plan.

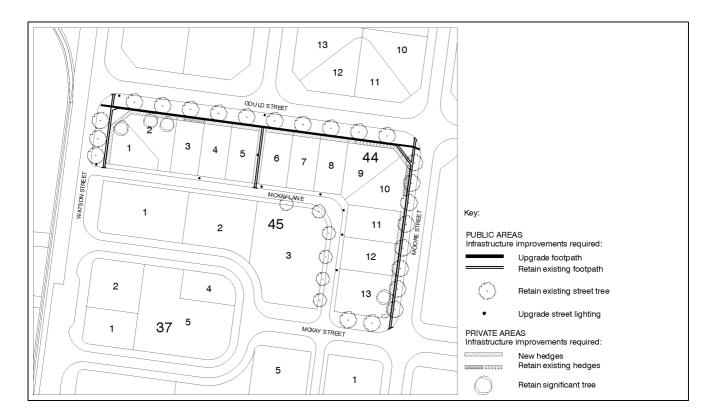


Possible development outcomes drawing No:1 illustrates a possible outcome based on the Control Plan, and takes into account the known desires of those lessees who do not wish to redevelop their properties, at the time of preparing the section master plan.

Possible development outcomes drawing No:2 illustrates a possible later outcome for the section when all blocks are redeveloped. The drawing illustrates the operation of the control Plan in achieving integrated development of the section.



## Required improvements to public and private areas



#### Public areas

Proponents will be required to contribute to relevant elements of the following improvements as part of development approvals in this section.

- The footpaths to Gould Street are to be replaced (minimum 1.5 wide)
- The streetlights are to be upgraded
- Street trees to generally are in good condition. Note: a street tree replacement program is underway in Moore Street
- Small street trees (6 to 8 metres Flowering Cherry) are to be established along McKay Lane
- Short stay parking (two to three hours) traffic control devices are to be installed in Gould Street, Moore Street and McKay Street to the satisfaction of the relevant authority
- Verge planting is to be grass and street trees, all other planting/gardens (not approved) are to be removed
- Replacement driveways are to be in bitumen to reinforce the existing streetscape character.
- Existing driveways are to be removed and the verge regrassed when blocks are redeveloped.

#### • Private areas

#### Landscape

Significant trees are to be retained. These trees have been identified by aerial photography and confirmed by street inspection. A comprehensive survey accurately locating all trees and hedges and assessing condition, value and life expectancy, will be required as part of the development application. The survey and report is to be undertaken and prepared by a suitably qualified person (eg. horticulturalist, arborist).

There are other large trees in the section which are not identified as "*significant trees to be retained*". They include trees that are;

- not "significant" in neighbourhood or streetscape qualities
- in poor condition
- damaged or inappropriate form
- adversely affecting solar access of neighbouring dwellings, etc.

The long term retention of both significant and non-significant trees and other vegetation will be determined at the development application stage.

Side/rear boundary setback areas are to include screen planting.

Hedges (which may include gates) should be retained. Establishment of further hedges are encouraged. Shrub species proposed for hedges (replacement or extension) are not to be weed species.

#### **Basements entries**

Basement entries are to be located on McKay Lane so as to limit impact of basement entries and ramps on the streetscape

#### **Garbage enclosures**

Garbage bin storage areas and enclosures are not to face public areas. These areas and structures are to be located to the rear of dwellings or incorporated into the building itself.