

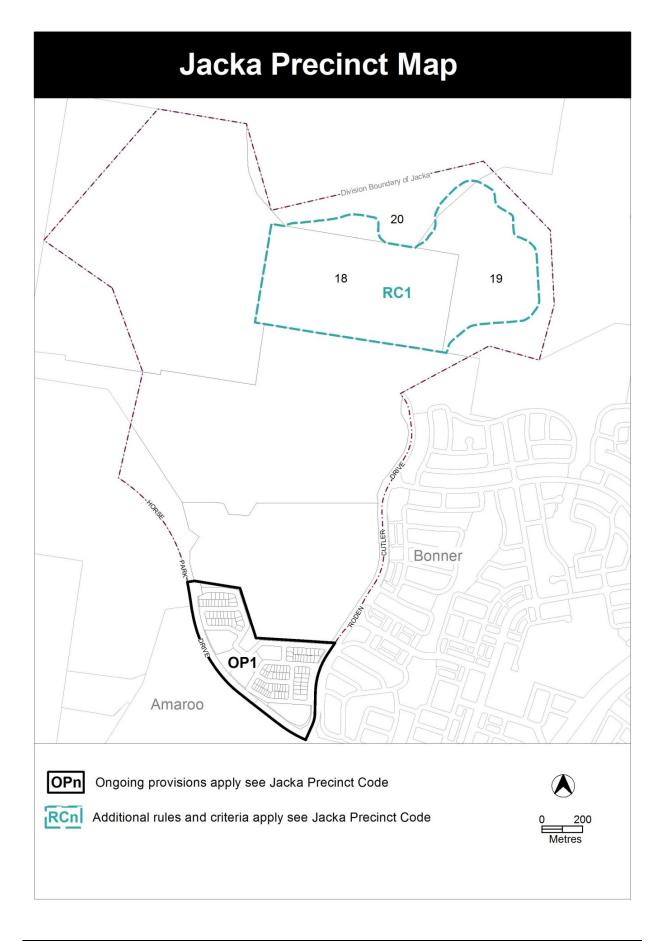


Environment and Sustainable Development

Jacka Precinct Map and Code

10.1 Suburb Precinct Maps and Codes

This page is intentionally blank



Assessment Tracks

No additional provisions apply.

Jacka Precinct Code

Contents

Introduction5				
Additional rules and criteria7				
RC1 – Non urba	n area	7		
Element 1:	Development	7		
	1.1 Development			
Other ongoing provisions		8		
OP1 – Jacka residential area 1				

Figures

Figure 1 Jacka residential area 1	Figure 1	Jacka	residential area 1	8
-----------------------------------	----------	-------	--------------------	---

This page is intentionally blank.

Introduction

Name

The name of this code is Jacka Precinct Code.

Application

The code applies to the Division of Jacka.

Purpose

This code provides additional planning, design and environmental controls for specific areas or blocks and may also contain references to provisions in other codes.

In conjunction with other relevant codes it will be used by the *Authority* to assess development applications and offer guidance to intending applicants in designing development proposals and preparing development applications.

Structure

This code contains additional rules and/or criteria for particular blocks or parcels identified as areas RCn on the precinct map, to be read in conjunction with the relevant development code. It may also contain sub-parts.

Each element has one or more rules and, unless the respective rule is mandatory, each rule has an associated criterion. Rules provide quantitative, or definitive, controls. By contrast, criteria are chiefly qualitative in nature.

In some instances rules are mandatory. Such rules are accompanied by the words "This is a mandatory requirement. There is no applicable criterion." Non-compliance with a mandatory rule will result in the refusal of the development application. Conversely, the words "There is no applicable rule" is found where a criterion only is applicable.

Code hierarchy

Under the *Planning and Development Act 2007*, where more than one type of code applies to a development, the order of precedence if there is inconsistency of provisions between codes is: precinct code, development code and general code.

If more than one precinct code applies to the site, the most recent precinct code takes precedence to the extent of any inconsistency.

Definitions

Defined terms, references to legislation and other documents are italicised.

Definitions of terms used in this code are listed in part 13 of the Territory Plan or, for terms applicable only to this code, associated with the respective rule.

Acronyms ACTPLA	Planning and Land Authority within the ACT Environment and Sustainable Development Directorate	
EPA	ACT Environment Protection Authority	
NI2008-27	10.1 Suburb Precinct Maps and Codes	p

- ESA ACT Emergency Services Agency
- ESDD ACT Environment and Sustainable Development Directorate
- NCA National Capital Authority
- P&D Act Planning and Development Act 2007
- TAMS ACT Territory and Municipal Services Directorate

Additional rules and criteria

This part applies to blocks and parcels identified in the Jacka Precinct Map (RCn). It should be read in conjunction with the relevant zone development code and related codes.

RC1 – Non urban area

This part applies to blocks and parcels identified in area RC1 shown on the Jacka Precinct Map.

Element 1: Development

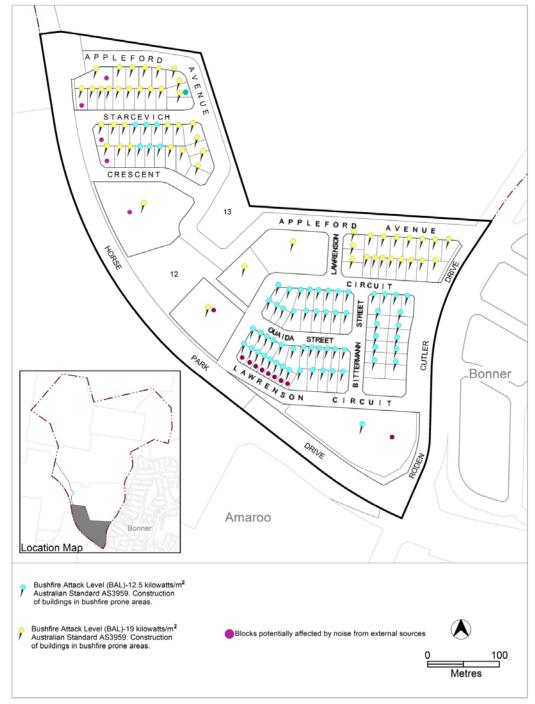
Rules	Criteria
1.1 Development	
There is no applicable rule.	C1 Any development required to be undertaken is in accordance with the Gungahlin Strategic Assessment as approved by the Commonwealth Government.

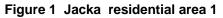
Other ongoing provisions

This part applies to blocks and parcels identified as ongoing provisions (OPn) in the Jacka Precinct Map. It should be read in conjunction with the relevant zone development code and related codes.

OP1 – Jacka residential area 1

This part applies to blocks and parcels identified in area OP1 shown on the Jacka Precinct Map.





NI2008-27