

Residential Zones – Single Dwelling Housing Development Code

Contents

Introduction		. 1
Part A - Zone Sp	pecific Controls	. 3
Part A(1) - R2	Z1 - Suburban Zone	. 3
Element 1:	Restrictions on Use 1.1 Subdivision or Consolidation of Blocks (Including Unit Title Subdivision)	
Element 2:	Building and Site Controls 2.1 Height 2.2 Building Envelope 2.3 Plot Ratio	.4 .5
Part A(2) - R2	Z2 - Suburban Core Zone	. 7
Element 2:	Building and Site Controls 2.1 Height 2.2 Building Envelope 2.3 Plot Ratio on Standard Blocks	.7 .7
Element 4:	Parking and Site Access	
Part A(3) – R	Z3 - Urban Residential Zone	10
Element 2:	Building and Site Controls 2.1 Height 2.2 Building Envelope 2.2	10
Part A(4) - R2	Z4 Medium Density Residential Zone	12
Element 2:	Building and Site Controls 2.1 Height 2.2 Building Envelope 2.2	12
Part A(5) - R2	Z5 – High Density Residential Zone	14
Element 2:	Building and Site Controls 2.1 Height 2.2 Building Envelope	14 14
Part B - General	I Development Controls	16
Element 1:	Restrictions on Use 1.1 Subdivision of Existing Residential Leases	16
Element 2:	 Building and Site Controls 2.2 National Capital Plan Requirements 2.3 Development proposals where there are pre-existing approved Lease and Development Conditions 	17
	2.4 Development proposals where the Estate Development Plan is subject to a Precinct Code	18
	2.5 Height	
Element 6:	Environment	19 19 19
Element 7:	Services	20

Part C - Develo	oment Type Controls	21
Part C(1) - S	ngle Dwelling Housing	21
Element 2:	Building and Site Controls 2.1 Front Street Setback 2.2 Side Setback 2.3 Rear Setback 2.4 Allowable encroachments	21 23 24 28
Element 3:	Built Form	29
Element 4:	Parking and Site Access 4.1 Vehicle Access 4.2 Parking	31
Element 5:	Amenity 5.1 Solar Access 5.2 Private Open Space	36
Element 6:	Environment 6.1 Water Sensitive Urban Design	37
Part C(2) – S	ingle Dwelling Housing - Additional Controls for Deakin and Forrest	
Element 2:	Building and Site Controls	
	 2.1 Height (Additional Control) 2.2 Plot Ratio (Replaces A(1) R4 and Additional Control for RZ2) 	
	 2.2 Plot Ratio (Replaces A(1) R4 and Additional Control for R22) 2.3 Front Street Setbacks (Replaces R30) 	
	2.4 Side and Rear Setbacks (Replaces R31 and R32)	
Element 3:	Built Form	
	3.1 Materials and Finish (Additional Control)	
Element 5:	Amenity	40
	5.1 Landscaping (Additional Control)	40
Part C(3) - S	ngle Dwelling Housing - Compact Blocks in New Estates	41
Element 2:	Building and Site Controls	41
	2.1 Height – RZ1 Zone	
	2.2 Height – Other Zones	
	2.3 Front Street Setback (including both frontages on a corner block)	
	2.4 Rear Setback2.5 Side Setback	
	2.6 Side Setback – Corner Block	
Element 3:	Built Form	
	3.1 Materials and Finishes	
	3.2 Interface	44
Element 4:	Parking and Site Access	45
	4.1 Vehicle Access	-
	4.2 Parking	
	4.3 Circulation/Pedestrian Access	
Element 5:	Amenity	
	5.1 Solar Access5.2 Private Open Space	
Element 6:	Environment	
	6.1 Water Sensitive Urban Design	
Element 7:	Services	
	7.1 Site Facilities	

Introduction

Application of this code

This Development Code applies to development for single dwelling housing in the Residential Zones being RZ1 – Suburban Zone, RZ2 – Suburban Core Zone, RZ3 - Urban Residential Zone, RZ4 - Medium Density Residential Zone and RZ5 - High Density Residential Zone.

Part C(1) of this Code also applies to development for single dwelling housing in the Commercial Zones being CZ1 – Core Zone, CZ2 – Business Zone, CZ3 – Services Zone, CZ4 - Local Centre Zone, CZ5 – Mixed Use Zone and CZ6 – Leisure and Accommodation Zone and the NUZ2 – Rural Zone. Part C (1) applies in conjunction with the relevant Commercial Development Code or Precinct Code in Volume 1 at Sections 4.1 – 4.8 and Section 10.2 and the Non-Urban Zones Development Code at Section 9.2.

Single dwelling housing is identified in the zones' development tables as being within the code or merit assessment tracks.

Purpose of codes

Codes provide additional planning, design and environmental controls to support the zone objectives and assessable uses in the development tables.

The Codes are used by the Authority to assess development applications. The Codes therefore also provide guidance to intending applicants in designing their developments and preparing their development applications.

Each Code's controls are expressed as either **rules**, which are definitive and generally quantitative, or as qualitative **criteria**.

- Proposals in the code track must comply with all rules relevant to the development.
- Proposals in the **merit track** and **impact track** have the option to comply with the rules or criteria, unless the rule is mandatory. Where it is proposed to meet the criteria, the onus is on the applicant to demonstrate, by supporting plans and written documentation, that the proposed development satisfies the criteria and therefore the intent of the element.
- Proposals in the **impact track** also have the option to justify any non-compliance with the rules and the criteria, unless the rule is mandatory. Where it is proposed to not meet the rules and the criteria, the onus is on the applicant to justify the non-compliance by demonstrating that the proposed development is consistent with the relevant principles of the Statement of Strategic Directions. Supporting plans and written documentation, providing consideration of the relevant Intents of the Code and the Zone objectives, are to accompany the development application.

Structure of codes

The Residential Zones – Single Dwelling Housing Development Code is divided into three Parts:

Part A – Zone Specific Controls provide any specific controls for each Residential Zone.

Part B – General Development Controls provide general controls that are applicable to all single dwelling housing within the Residential Zones.

Part C – Development Type Controls provide the specific controls for single dwelling housing. This Part is divided into three sub-parts to differentiate between types of single dwelling housing and area specific requirements:

- **Part C(1) Single dwelling housing** provide the controls for all single dwelling housing, except in those circumstances where Parts C(2) or C(3) would apply.
- Part C(2) Single dwelling housing Additional Controls for part of Deakin and Forrest applies to individual Sections in Deakin and Forrest where certain additional controls, or substitute controls, to Part C(1) are necessary to guide the development outcome in these historic sectors of South Canberra
- **Part C(3) Single dwelling housing Compact Blocks in New Estates** provide the controls for single dwelling housing on residential blocks with a site area of 250m² or less in new estates.

Care is needed to check whether any specific controls apply to individual sites.

Each Part is divided into sections referred to as **Elements**, although each Part may not include provisions for every Element. The Elements describe the various issues for consideration:

- 1. Restrictions on Use
- 2. Building and Site Controls
- 3. Built Form
- 4. Parking and Site Access
- 5. Amenity
- 6. Environment
- 7. Services

Each Element consists of Intents and Items under which are Rules and Criteria.

Intent describes the purpose of the development controls

Rules provide the quantitative, or definitive, controls for development

Criteria provide the qualitative controls for development

In some instances, there are rules that are mandatory. For clarity of use, the mandatory rules are emphasised by the following words: **"This is a mandatory requirement. There is no applicable criterion"**. Non-compliance with these provisions will result in the refusal of a development application. Conversely, the words **"There is no applicable rule"** is used when controls cannot be quantitative or definitive and only criteria exist.

Any application of a **General Code** to a development proposal, is identified as part of the relevant rule or criteria.

Where more than one type of Code applies to a development, the order of precedence when there is inconsistency of provisions between Codes, as defined by the Act, is **Precinct Code**, then **Development Code**, and then **General Code**.

Further information

Please refer to the Planning Explained Guide, for more information on preparing applications under the Territory Plan, including the use of assessment codes.

Part A - Zone Specific Controls

This Part of the Code provides the specific controls that apply to each individual Residential Zone. Parts B and C of the Code also apply. Part A does not apply to Compact Blocks in New Estates (refer Part C (3)).

Part A(1) - RZ1 - Suburban Zone

Element 1: Restrictions on Use

Intent:

a) To allow a limited level of flexibility to accommodate a variety of additional housing to meet changing community needs and preferences whilst ensuring development is of a density compatible with adjoining development

Rules	Criteria
1.1 Subdivision or Consolidation of Blocks (Inc	luding Unit Title Subdivision)
R1	
Consolidation of a lease of a standard block with another block (including another standard block) may only be permitted where the land is not registered on the Heritage Register and where the development is for supportive housing (see also <i>Residential Zones – Multi-unit</i> <i>Dwelling Housing Development Code</i> , Part D – Element 1.6)	This is a mandatory requirement. There is no applicable criterion.
Subdivision of a lease of a standard block (or a block resulting from the consolidation of these blocks) to provide for more than one dwelling may only be permitted where:	
a) For land registered on the Heritage Register - all dwellings were lawfully constructed, approved or had been the subject of a development application for the construction of the dwellings that had been lodged by 1 September 2002 and subsequently approved; or	
 b) For land not registered on the Heritage Register - all dwellings were lawfully constructed, approved or had been the subject of a formally commenced High Quality Sustainable Design process (Planning and Land Management; June 2001) by 17 June 2003 and for which a development application for the construction of the dwellings had been lodged by 1 September 2003 and 	

Rules	Criteria
subsequently approved.	
Note 1: Notwithstanding the provisions of this rule, subdivision (including unit title subdivision) of a standard block may be permitted where the development is located on land that was subject to the A10 Residential Core Area Specific Policy under the Territory Plan at the time the development was approved.	
Note 2: Subdivision or consolidation of land subject to the Heritage Act 2004 may only be permitted where not specifically prohibited by a guideline, order or agreement made under that Act.	
Note 3: Nothing in this rule prevents the subdivision or consolidation of blocks that are not standard blocks.	
Note 4: See also Rule R14.	

Element 2: Building and Site Controls

- a) To ensure buildings are compatible with, and complement, the built form, siting and scale of surrounding properties and are of an appropriate residential character
- b) To ensure buildings are designed and sited to:
 - i) provide privacy between neighbours and between occupants and the public
 - ii) provide adequate light and natural ventilation between dwellings
 - iii) provide opportunities for additional landscaping and to deliver quality open space
 - iv) maintain or enhance the streetscape character in existing areas
 - v) establish appropriate and attractive streetscapes in new residential areas
- c) To ensure the amenity of surrounding properties is maintained, particularly in relation to privacy, overshadowing and solar access

Rules	Criteria
2.1 Height	
R2	
Buildings do not exceed 2 storeys.	This is a mandatory requirement. There is no
On a <i>standard block</i> attics or basement car parking are not permitted where they are located directly above or below any 2 storey element of the dwelling	applicable criterion.

Rules		Criteria
2.2 Building Envelope		
R3		C3
	dings are sited wholly within the building elope (refer Figure A1) defined by:	The built form does not adversely impact on the amenity of neighbouring properties by ensuring:
a)	Boundaries that are the north facing boundary of an adjoining residential block:	 a) sufficient spatial separation between adjoining developments
	 i) within the <i>primary building zone (PBZ)</i>, planes projected at 45 degrees above horizontal from a height of 2 m above natural ground level at the side boundaries, up to a maximum building height of 8.5 m above natural ground level 	 b) the protection of a reasonable amount of privacy and solar access to adjacent dwellings and their associated private open space.
	ii) within the <i>rear zone (RZ)</i> , planes projected at 30 degrees above horizontal from a height of 2 m above natural ground level at the side and rear boundaries, up to a maximum of 8.5 m above natural ground level.	
b)	All other side and rear boundaries:	
	i) within the <i>primary building zone (PBZ)</i> , planes projected at 45 degrees above horizontal from a height of 3.5 m above natural ground level at the side boundaries, up to a maximum building height of 8.5 m above natural ground level	
	ii) within the <i>rear zone (RZ)</i> , planes projected at 30 degrees above horizontal from a height of 3.5 m above natural ground level at the side and rear boundaries, up to a maximum of 8.5 m above natural ground level.	

2.3 Plot Ratio R4 Maximum site density, on a standard block, does This is a mandatory requirement. There is no not exceed a plot ratio of 50%. applicable criterion. 8.5m 8.5m max max 45 2m or 3.5m* 2m or 3.5m* 45 Within Primary Building Zone Within Primary Building Zone 8.5m max 2m or 3.5m* 8.5m 30 30 max 30 2m or 3.5m Within Rear Zone Within Rear Zone Flat Site Sloping Site Figure A1 Building Envelope

*2 metres where the boundary is a north facing boundary of an adjoining residential block, or 3.5 metres for other side or rear boundaries

Note. Where a maximum plot ratio is specified the gross floor area of the development used in the calculation of the plot ratio shall be taken to be the gross floor area of the buildings plus $18m^2$ for each roofed open car space or car port provided to meet Territory requirements for resident car parking (not including basement car parking) and the area of any balcony that is roofed and substantially enclosed by solid walls.

Part A(2) - RZ2 - Suburban Core Zone

Element 2: Building and Site Controls

- a) To ensure buildings are compatible with, and complement, the built form, siting and scale of surrounding properties and are of an appropriate residential character
- b) To ensure buildings are designed and sited to:
 - i) provide privacy between neighbours and between occupants and the public
 - ii) provide adequate light and natural ventilation between dwellings
 - iii) provide opportunities for additional landscaping and to deliver quality open space
 - iv) maintain or enhance the streetscape character in existing areas
 - v) establish appropriate and attractive streetscapes in new residential areas
- c) To ensure the amenity of surrounding properties is maintained, particularly in relation to privacy, overshadowing and solar access

Rules	Criteria	
2.1 Height		
R5		
Buildings do not exceed 2 storeys. An attic and/or basement may be permitted in addition to 2 storeys.	This is a mandatory requirement. There is no applicable criterion.	
2.2 Building Envelope		
R6	C6	
 Buildings are sited wholly within the building envelope (refer Figure A2) defined by: a) Boundaries that are the north facing boundary of an adjoining residential block: i) within the <i>primary building zone (PBZ)</i>, planes projected at 45 degrees above horizontal from a height of 2 m above natural ground level at the side boundaries, up to a maximum building height of 8.5 m above natural ground level 	 The built form does not adversely impact on the amenity of neighbouring properties by ensuring: a) sufficient spatial separation between adjoining developments b) the protection of a reasonable amount of privacy and solar access to adjacent dwellings and their associated private open space. 	
 ii) within the rear zone (RZ), planes projected at 30 degrees above horizontal from a height of 2 m above natural ground level at the side and rear boundaries, up to a maximum of 8.5 m above natural ground level. 		

Rules	Criteria
 b) All other side and rear boundaries: i) within the <i>primary building zone (PBZ)</i>, planes projected at 45 degrees above horizontal from a height of 3.5 m above natural ground level at the side boundaries, up to a maximum building height of 8.5 m above natural ground level ii) within the <i>rear zone (RZ)</i>, planes projected at 30 degrees above horizontal from a height of 3.5 m above natural ground level at the side and rear boundaries, up to a maximum of 8.5 m above natural ground level at the side and rear boundaries, up to a maximum of 8.5 m above natural ground level. 	
45° 8.5m max 45° 2m or 3.5m*	45° 45° 2m or 3.5m*
Within Primary Building Zone	Within Primary Building Zone
	Within Rear Zone
Flat Site	Sloping Site
Figure A2 Building Envelope *2 metres where the boundary is a north facing boundary rear boundaries	of an adjoining residential block, or 3.5 metres for other side or
Rules	Criteria
2.3 Plot Ratio on Standard Blocks	
R6A	
Maximum site density, on a standard block (or a	This is a mandatory requirement. There is no

block resulting from the consolidation of these blocks), does not exceed a plot ratio of 50%

This is a mandatory requirement. There is no applicable criterion.

page 8

NI2008-27

Element 4: Parking and Site Access

Intent:

- a) To encourage design of access and parking as part of the overall design of the development
- b) To provide sufficient, convenient, accessible and safe parking to meet the needs of the residents and visitors
- c) To ensure that parking facilities do not detract from streetscape amenity and surveillance of the street

Rules	Criteria	
4.1 Vehicle Access		
R7	C7	
On a standard block (or a block resulting from the consolidation of these blocks), ramps accessing basement car parking are not permitted forward of the building line, where the block is less than 30 m wide. Ramps comply with the relevant Australian Standard.	Ramps to be limited in their extent to maintain streetscape amenity and allow safe and efficient vehicle and pedestrian movement.	

NI2008-27

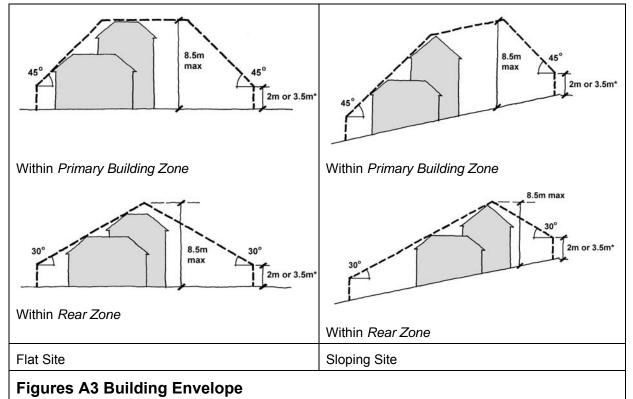
Part A(3) – RZ3 - Urban Residential Zone

Element 2: Building and Site Controls

- a) To ensure buildings are compatible with, and complement, the built form, siting and scale of surrounding properties and are of an appropriate residential character
- b) To ensure buildings are designed and sited to:
 - i) provide privacy between neighbours and between occupants and the public
 - ii) provide adequate light and natural ventilation between dwellings
 - iii) provide opportunities for additional landscaping and to deliver quality open space
 - iv) enhance the streetscape character in existing areas
 - v) establish appropriate and attractive streetscapes in new residential areas
- c) To ensure the amenity of surrounding properties is maintained, particularly in relation to privacy, overshadowing and solar access

Rules	Criteria		
2.1 Height			
R8 Buildings do not exceed 2 storeys. An attic and/or basement may be permitted in addition to 2 storeys.	This is a mandatory requirement. There is no applicable criterion.		
2.2 Building Envelope			
 R9 Buildings are sited wholly within the building envelope (refer Figure A3) defined by: a) Boundaries that are the north facing boundary of an adjoining residential block: i) within the <i>primary building zone (PBZ)</i>, planes projected at 45 degrees above horizontal from a height of 2 m above natural ground level at the side boundaries, up to a maximum building height of 8.5 m above natural ground level ii) within the <i>rear zone (RZ)</i>, planes projected at 30 degrees above horizontal from a height of 2 m above natural ground level at the side and rear boundaries, up to a maximum of 8.5 m above natural ground level 	 C9 The built form does not adversely impact on the amenity of neighbouring properties by ensuring: a) sufficient spatial separation between adjoining developments b) the protection of a reasonable amount of privacy and solar access to adjacent dwellings and their associated private open space. 		

Rules		Criteria
b)	All other side and rear boundaries:	
	i) within the <i>primary building zone (PBZ)</i> , planes projected at 45 degrees above horizontal from a height of 3.5 m above natural ground level at the side boundaries, up to a maximum building height of 8.5 m above natural ground level	
	ii) within the <i>rear zone (RZ)</i> , planes projected at 30 degrees above horizontal from a height of 3.5 m above natural ground level at the side and rear boundaries, up to a maximum of 8.5 m above natural ground level.	



*2 metres where the boundary is a north facing boundary of an adjoining residential block, or 3.5 metres for other side or rear boundaries

Part A(4) - RZ4 Medium Density Residential Zone

Element 2: Building and Site Controls

- a) To provide for a range of residential forms that respect the residential character of the locality
- b) To ensure buildings are designed and sited to:
 - i) provide privacy between neighbours and between occupants and the public
 - ii) provide adequate light and natural ventilation between dwellings
 - iii) provide opportunities for additional landscaping and to deliver quality open space
 - iv) enhance the streetscape character in existing areas
 - v) establish appropriate and attractive streetscapes in new residential areas
- c) To ensure the amenity of surrounding properties is optimised, particularly in relation to privacy, overshadowing and solar access
- d) To provide a staging plan for Inner North Canberra to enable efficient and effective redevelopment to occur

Rules	Criteria	
2.1 Height		
R10		
Buildings do not exceed 3 storeys. An attic and/or basement may be permitted in addition to 3 storeys.	This is a mandatory requirement. There is no applicable criterion.	
2.2 Building Envelope		
R11	C11	
Buildings are sited wholly within the building envelope defined by:	The built form does not adversely impact on the amenity of neighbouring properties by ensuring:	
 Boundaries that are the north facing boundary of an adjoining residential block: 	 a) sufficient spatial separation between adjoining developments 	
 i) within the <i>primary building zone (PBZ)</i>, planes projected at 45 degrees above horizontal from a height of 2 m above natural ground level at the side boundaries, up to a maximum building height of 12 m above natural ground level 	 b) the protection of a reasonable amount of privacy and solar access to adjacent dwellings and their associated private open space. 	
 ii) within the rear zone (RZ), planes projected at 30 degrees above horizontal from a height of 2 m above natural ground level at the side and rear boundaries, up to a maximum height of 12 m above natural ground level. 		

Ru	les	Criteria
b)	for all other side and rear boundaries:	
	 i) within the <i>primary building zone (PBZ)</i>, planes projected at 45 degrees above horizontal from a height of 3.5 m above natural ground level at the side boundaries, up to a maximum building height of 12 m 	
	ii) within the <i>rear zone (RZ)</i> , planes projected at 30 degrees above horizontal from a height of 3.5 m above natural ground level at the side and rear boundaries, up to a maximum of 12 m above natural ground level.	

Part A(5) - RZ5 – High Density Residential Zone

Element 2: Building and Site Controls

- a) To ensure buildings are designed and sited to:
 - i) provide privacy between neighbours and between occupants and the public
 - ii) provide adequate light and natural ventilation between dwellings
 - iii) provide opportunities for additional landscaping and to deliver quality open space
 - iv) enhance the streetscape character in existing areas
 - v) establish appropriate and attractive streetscapes in new residential areas
- b) To ensure the amenity of surrounding properties is optimised, particularly in relation to privacy, overshadowing and solar access

Rules	Criteria		
2.1 Height			
R12	C12		
Buildings do not exceed 3 storeys.	Buildings to be limited in height to ensure compatibility with adjacent development and may include a basement and/or an attic.		
2.2 Building Envelope			
R13	C13		
 Buildings are sited wholly within the building envelope defined by: a) Boundaries that are the north facing boundary of an adjoining residential block: i) within the <i>primary building zone (PBZ)</i>, planes projected at 45 degrees above horizontal from a height of 2 m above natural ground level at the side boundaries, up to a maximum building height of 12 m above natural ground level ii) within the <i>rear zone (RZ)</i>, planes projected at 30 degrees above horizontal from a height of 2 m above natural 	 The built form does not adversely impact on the amenity of neighbouring properties by ensuring: a) sufficient spatial separation between adjoining developments b) the protection of a reasonable amount of privacy and solar access to adjacent dwellings and their associated private open space. 		
ground level at the side and rear boundaries, up to a maximum height of 12 m above natural ground level.			

Ru	les	Criteria
b)	for all other side and rear boundaries:	
	i) within the <i>primary building zone (PBZ)</i> , planes projected at 45 degrees above horizontal from a height of 3.5 m above natural ground level at the side boundaries, up to a maximum building height of 12m.	

Part B - General Development Controls

This Part of the Code provides the general controls that are applicable to all development. Parts A and C also apply.

Element 1: Restrictions on Use

Intent:

a) To ensure future development can be accommodated on subdivided blocks

Rul	es	Criteria
1.1	Subdivision of Existing Residential Leases	
R14		
a)	Subdivision of existing residential leases is only permitted where the subdivision is part of an integrated housing development and it is demonstrated that any building on a consequent lease is or can be designed in accordance with the relevant sections of this code.	This is a mandatory requirement. There is no applicable criterion.
b)	Subdivision of a lease under the <i>Unit Titles</i> <i>Act 2001</i> may only be permitted where the lease expressly provides for the number of units or dwellings provided for in the proposed subdivision.	
boun	1: In this rule subdivision does not include a minor dary adjustment that does not provide for the creation of dditional residential lease.	
Note 2: See also Rule R1 in relation to subdivision of a standard block in the RZ1 Zone.		

Element 2: Building and Site Controls

- a) To ensure buildings are compatible with, and complement, the built form, siting and scale of surrounding properties and are of an appropriate residential character
- b) To ensure buildings are designed and sited to:
 - i) provide privacy between neighbours and between occupants and the public
 - ii) provide adequate light and natural ventilation between dwellings
 - iii) provide opportunities for additional landscaping and to deliver quality open space
 - iv) maintain or enhance the streetscape character in existing areas
 - v) establish appropriate and attractive streetscapes in new residential areas
- c) To ensure the amenity of surrounding properties is maintained, particularly in relation to privacy, overshadowing and solar access

Rules	Criteria		
2.2 National Capital Plan Requirements			
	C16		
There is no applicable rule.	Where a development is subject to Special Requirements under the National Capital Plan, or any relevant Development Control Plan prepared under the National Capital Plan, the development is not inconsistent with the Special Requirements or Development Control Plan. Where any provision of this code is inconsistent with Special Requirements under the National Capital Plan, or any relevant Development Control Plan prepared under the National Capital Plan, that provision has no effect.		
2.3 Development proposals where there are proceeding Conditions	e-existing approved Lease and Development		
R17	C17		
The development proposal complies with any relevant pre-existing approved Lease and Development Conditions and any required developer's consent has been provided. To the extent of any inconsistency, the requirements of the Lease and Development Conditions will take precedence over any Rules in the Single Dwelling Housing Development Code as listed below. • Plot Ratio	The development meets the intent of the Lease and Development Conditions.		
Building Envelope			
Building Height			
Front Street Setback			
Side Setback			
Rear Setback			
Materials and Finish			
Interface			
Vehicle Access			
Parking			
Solar Access			
Private Open Space			
Water Sensitive Urban Design			

Rules	Criteria		
2.4 Development proposals where the Estate Development Plan is subject to a Precinct Code			
R18	C18		
The development proposal complies with all relevant rules in the relevant Precinct Code (if any).	The development meets all relevant criteria in the relevant Precinct Code (if any).		
2.5 Height			
	C19		
There is no applicable rule.	Notwithstanding any other provision relating to height, on land where a lawfully constructed building exceeds two storeys in height, a new building or buildings up to the height of the existing building may be permitted subject to consideration of any adverse impact resulting from any increase in building bulk.		
2.6 Plot Ratio			
	C20		
There is no applicable rule.	Notwithstanding any other provision relating to plot ratio, on land where a lawfully constructed building exceeds the stipulated maximum plot ratio, a new building or buildings up to the same plot ratio may be permitted:		
	 a) subject to consideration of any adverse impact resulting from increase in building bulk 		
	 b) if, and only if, the development does not involve an increase in the number of dwellings on the land. 		

Note. Where a maximum plot ratio is specified the gross floor area of the development used in the calculation of the plot ratio shall be taken to be the gross floor area of the buildings plus $18m^2$ for each roofed open car space or car port provided to meet Territory requirements for resident car parking (not including basement car parking) and the area of any balcony that is roofed and substantially enclosed by solid walls.

Element 6: Environment

- a) To identify and mitigate potential on-site and off-site environmental impacts of development and incorporate alternative design options where necessary
- b) Buildings are designed to provide for the retention of existing significant vegetation and minimise impact on landform
- c) To ensure preservation of areas, or items, of heritage significance that are valued by the community

Rules	Criteria		
6.1 Heritage			
R21	C21		
In accordance with section 148 of the <i>Planning</i> <i>and Development Act 2007</i> , applications for developments on land or buildings subject to provisional registration or registration under s.41 of the <i>Heritage Act 2004</i> are accompanied by advice from the Heritage Council stating that the development meets the requirements of the <i>Heritage Act 2004</i> .	If advice from the Heritage Council is required, but not provided, then the application will be referred to the Heritage Council in accordance with the requirements of the <i>Planning and</i> <i>Development Act 2007.</i>		
6.2 Trees			
R22	C22		
In accordance with section 148 of the <i>Planning</i> <i>and Development Act 2007</i> , where the development proposal requires groundwork within the tree protection zone of a protected tree, or is likely to cause damage to or removal of, any protected trees, the application is accompanied by a Tree Management Plan approved under the <i>Tree Protection Act 2005</i> .	If an approved Tree Management Plan is required, but not provided, then a draft Tree Management Plan is to accompany the application. The draft Tree Management Plan will be referred to the relevant agency in accordance with the requirements of the <i>Planning and</i> <i>Development Act 2007.</i>		
Note: 'Protected tree' is defined under the <i>Tree</i> <i>Protection Act 2005</i> .			
6.3 Erosion and Sediment Control			
R23	C23		
For sites less than 0.3 of a hectare, a plan is provided to demonstrate that the development complies with the <i>Best Practice Guidelines</i> – <i>Prevent Pollution From Residential Building Sites,</i> <i>March 2006.</i>	If a plan is not provided, the application will be referred to the relevant agency in accordance with the requirements of the <i>Planning and Development Act 2007</i> .		
R24	C24		
For development on a site greater than 0.3 of a hectare, the application is accompanied by an Erosion and Sediment Control Plan endorsed by the ACT Environment Protection Authority.	If an endorsed Sediment and Erosion Control Plan is not provided the application will be referred to the relevant agency in accordance with the requirements of the <i>Planning and</i> <i>Development Act 2007</i> .		
6.4 Signs			
	C25		
There is no applicable rule.	Signs comply with the Signs General Code.		

Element 7: Services

- a) To ensure adequate provision of services to cater for demand from residents
- b) To protect easements and service reservations

Rule	9S	Criteria			
7.1	7.1 Waste Management				
R26		C26			
Where the development will generate a total of 20 cubic metres or greater of demolition waste, the application is accompanied by a Statement of Compliance from the Department of Territory and Municipal Services stating that the waste facilities and management associated with the development are in accordance with the current version of the Development Control Code for Best Practice Waste Management in the ACT.		Development is in accordance with the current version of the <i>Development Control Code for</i> <i>Best Practice Waste Management in the ACT.</i> If the development will generate a total of 20 cubic metres or greater of demolition waste and a Statement of Compliance is not provided, the application will be referred to the Department of Territory and Municipal Services in accordance with the requirements of the <i>Planning and</i> <i>Development Act 2007</i> for assessment against the above code.			
7.2	Utilities				
R28		C28			
There is no applicable rule.		Where a development encroaches into a registered easement the application will be referred to the relevant utility provider in accordance with the requirements of the <i>Planning and Development Act 2007</i> .			
R29					
a)	Electricity supply lines within existing residential areas are underground or along the rear spine or side of blocks.	This is a mandatory requirement. There is no applicable criterion.			
b)	No continuous rows of electricity supply poles are erected on residential streets or streets with residential access.				

Part C - Development Type Controls

This part of the Code provides the controls for single dwelling housing. It is divided into three subparts.

Part C(1) Single Dwelling Housing provide the controls for single dwelling housing in all residential zones, except where provided for by Parts C(2) or C(3). Part C(1) also applies to the commercial zones and the rural zone. As such, it is the default position for single dwelling housing.

Part C(2) provide additional controls to, or controls that are to be applied in lieu of, those in C(1) for single dwelling housing in parts of Deakin and Forrest due to the distinctive environmental quality of these historic Sections of South Canberra. This part applies to Deakin, Sections 5-8 and Forrest, Sections 20-22 and 26-27.

Part C(3) provide the controls for single dwelling housing on residential blocks with a site area of 250m² or less in new estates.

Part C(1) - Single Dwelling Housing

This part of the code applies to development applications for single dwelling housing in all residential zones, except where provided for by Parts C(2) or C(3). It also applies to the commercial zones and the rural zone. As such, it is the default position for single dwelling housing. It is to be read in conjunction with Parts A and B for the residential zones.

Element 2: Building and Site Controls

- a) To ensure buildings are compatible with, and complement, the built form, siting and scale of surrounding properties and are of an appropriate residential character
- b) To ensure buildings are designed and sited to:
 - i) provide privacy between neighbours and between occupants and the public
 - ii) provide adequate light and natural ventilation between dwellings
 - iii) provide opportunities for additional landscaping and to deliver quality open space
 - iv) maintain or enhance the streetscape character in existing areas
 - v) establish appropriate and attractive streetscapes in new residential areas
- c) To ensure the amenity of surrounding properties is maintained, particularly in relation to privacy, overshadowing and solar access

Rules	Criteria	
2.1 Front Street Setback		
R30	C30	
Minimum front setbacks are as specified in Tables 1 and 2. Refer Figures C1-3.	The front setback: a) reflects the existing or proposed streetscape character	

Rules	Criteria	
	b) provides for the most efficient use of the site	
	 will not significantly compromise the amenity of residents of the proposed building and residents of adjoining and adjacent dwellings 	
	 d) is related to the height of the building and to the width of the street to ensure pedestrian scale at street level 	
	e) space is provided for street trees to grow to maturity	
	 f) parking and garages do not dominate the frontage of the development. 	

Table 1: Front Street Setback (Refer Figures C1-3)

Floor level		Exceptions			
	subdivisions approved		Corner blocks		Open space or
	after bet 18 October 18 Oc	before 18 October 1993	before ≤500 m ² , long street frontage	>500 m ² , long street frontage	pedestrian paths wider than 6m
Lower floor level	4 m	6 m	3 m	4 m	4 m
Upper floor level	6 m	7.5 m	3 m	6 m	4 m

Notes: The minimum setbacks for corner blocks apply only to the street frontage nominated. Setbacks to any other street frontage are to comply with the minimum requirements stated in the respective columns for blocks in subdivisions approved post or pre 18 October 1993. If street frontages on corner blocks are of equal length, the minimum setbacks only apply to one street frontage.

Table 2: Front Street Setback to Garages (Refer Figures C1-3)

Item	Blocks in subdivisions approved after 18 October 1993	Blocks is subdivisions approved before 18 October 1993	
Garage	5.5 m with a minimum of 1.5 m behind the front building line	6 m	

Rules	Criteria
2.2 Side Setback	
R31	C31
Minimum side setbacks are as specified in Tables 3 to 4. Refer Figures C1-3 and Definitions for a dictionary of terms used in the Tables.	 Buildings and other structures are sited and reflect residential (suburban) scale, height and length to ensure:
	 sufficient spatial separation between adjoining developments
	 ii) the protection of a reasonable amount of privacy and solar access to the dwelling (or adjacent dwellings) and outdoor spaces (or adjacent outdoor spaces).
	 b) Setbacks are progressively increased as wall heights increase to reduce bulk and scale of the building.

Table 3: Side Setbacks for Lower Floor Level (Refer Figures C1-3)

Block Size	Side boundary 1	Side boundary 2	Exception to boundary 2 within the Rear Zone (RZ)
Block > 250 - ≤500m ²			
< 15 m wide North to front/rear	3 m	0 m	1.5 m
≥ 15 m wide North to front/rear	3 m	1.5 m	
North to side	1.5 m	3 m on Northern side	
Block > 500m ²	1.5 m	3 m	

Note: Minimum side setback requirements apply to buildings and Class 10 structures, except for Boundary 2 on blocks >800m², where the minimum side setback for Class 10 structures is 1.5 m.

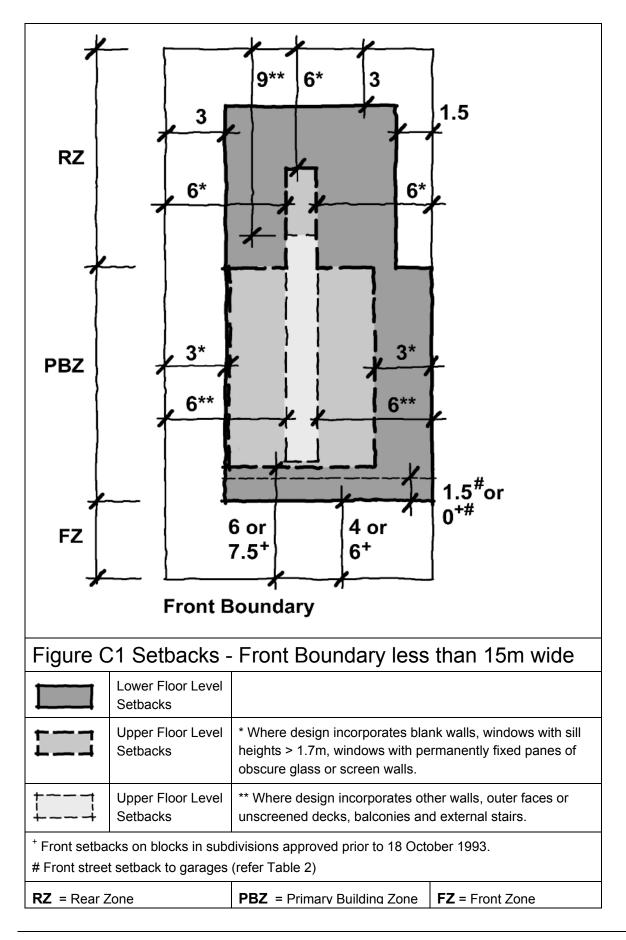
Table 4: Side Setbacks for Upper Floors (refer Figures C1-3)

Block Size	Side boundary 1 within the Primary Building Zone	Side boundary 2 within the Primary Building Zone	Side boundaries within the Rear Zone
Block > 250m ²			
Upper floor level*	3 m	3m	6 m
Upper floor level**	6 m	6m	9 m

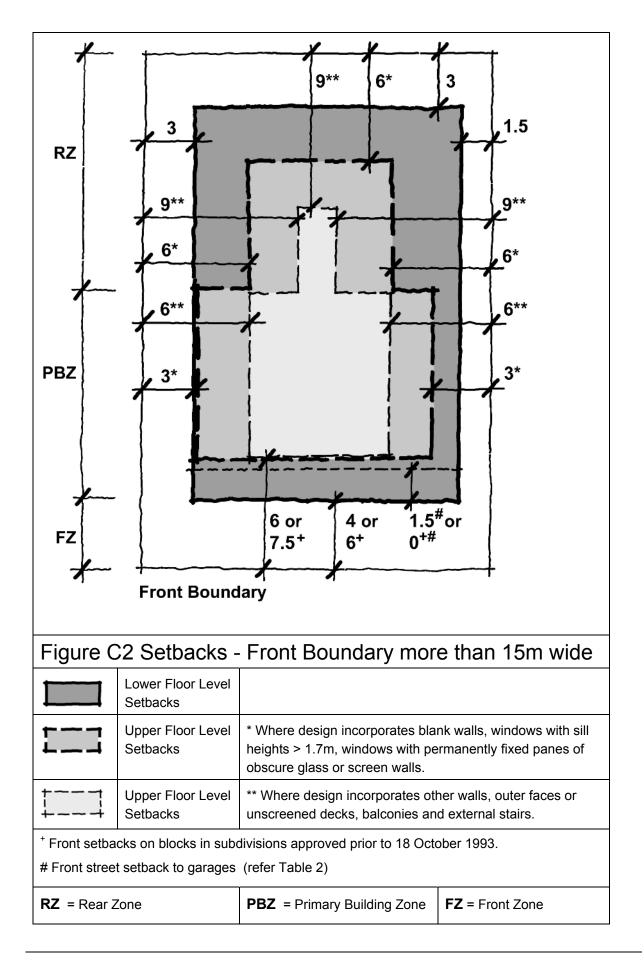
* Where design incorporates blank walls, windows with sill heights ≥ 1.7m from the floor, windows with permanently fixed panes of obscure glass or screened decks.

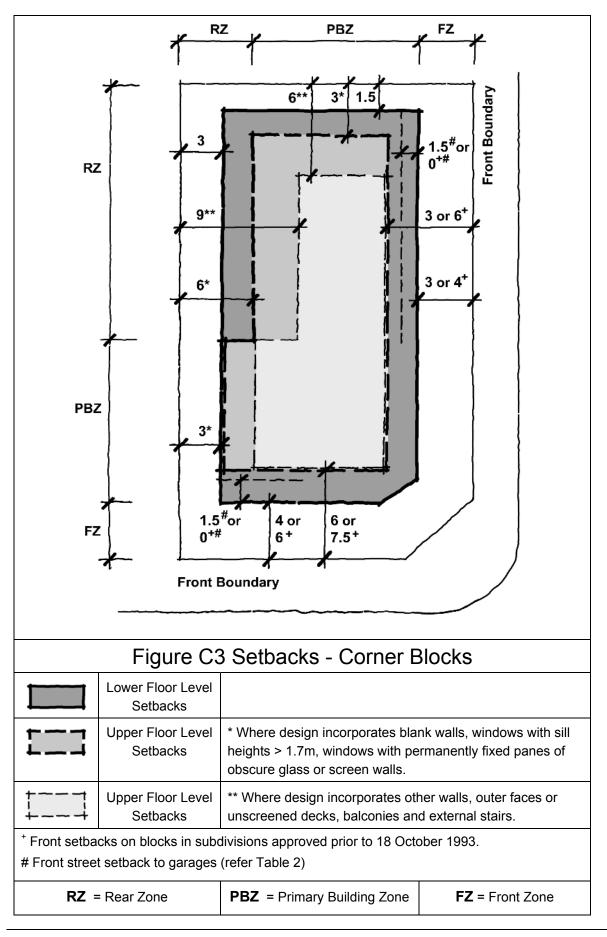
** Where design incorporates other walls, outer faces or unscreened decks, balconies and external stairs.

Rules	Criteria
2.3 Rear Setback	
R32	C32
Rear setbacks are a minimum of:	Buildings and other structures are sited and
a) 3 m to the lower floor level	reflect residential (suburban) scale, height and length to ensure:
b) 6m* or 9m** to the upper floor level.	a) sufficient spatial separation between
c) Refer Figures C1-3	adjoining developments
* Where design incorporates blank walls, windows with sill heights ≥ 1.7m from the floor, windows with permanently fixed panes of obscure glass or screened decks	b) the protection of a reasonable amount of privacy and solar access to the dwelling (or
** Where design incorporates other walls, outer faces or unscreened decks, balconies and external stairs	adjacent dwellings) and outdoor spaces (or adjacent outdoor spaces).



3.2 Residential Zones - Single Dwelling Housing Development Code Effective: 21 August 2009





NI2008-27

3.2 Residential Zones - Single Dwelling Housing Development Code Effective: 21 August 2009 page 27

Rul	es	Criteria	
2.4	2.4 Allowable encroachments		
R32	A	C32A	
a)	The following building elements may extend within the minimum setbacks:i) Fascias, gutters, downpipes	Buildings and other structures are sited and reflect residential (suburban) scale, height and length to ensure:	
	ii) Eaves	a) sufficient spatial separation between adjoining developments	
b)	iii) Window shades and screensThe following building elements may extend within the minimum side or rear setback and/or beyond the building envelope:	 b) the protection of a reasonable amount of privacy and solar access to the dwelling (or adjacent dwellings) and outdoor spaces (or adjacent outdoor spaces). 	
	i) Structures and building elements that, if they were a stand alone development, are considered exempt under the <i>Planning and Development Act 2007</i> .		

Element 3: Built Form

Intent:

- a) To ensure that the design of buildings are compatible with, and complement, the built form of surrounding properties
- b) To allow flexibility in design and use of materials and colours and encourage high quality architectural standards that contribute to visually harmonious and attractive streetscapes
- c) To ensure that rear and side fencing will assist in providing privacy to open space areas
- d) To ensure buildings are designed and sited to provide privacy between neighbours and between occupants and the public
- e) To provide adequate light and natural ventilation between dwellings
- f) To ensure that the design of buildings provides visual variety and interest within overall harmony with surrounding development

Note: Under the *Building Act 2004* most buildings need to meet the requirements of the Building Code of Australia. For certain classes of buildings, this will include prescribed energy requirements.

Rules	Criteria	
3.1 Materials and Finish		
R33	C33	
Metal roofing and/or metal walling is painted or pre-coloured other than in white or off-white. A finish is white or off-white when, compared to <i>Australian Standard AS 2700 – Colour Standards</i> <i>for General Purposes</i> , the colour which under that standard that most closely matches the finish is any of the following colour codes or names under that standard:	Roofing and/or wall finish to avoid glare.	
a) Y31 (Lily Green), Y33 (Pale Primrose), or Y35 (Off White);		
b) X33 (Warm White);		
c) R32 (Apple Blossom), R33 (Ghost Gum);		
d) B33 (Mist Blue), or B35 (Pale Blue		
e) G42 (Glacier);		
f) N14 (White).		
R34	C34	
Structures and plant and equipment situated on the roof is not visible from the street frontage or unleased territory land unless exempt under <i>Planning & Development Act 2007.</i> This includes water tanks, solar energy devices, evaporative cooling or air conditioning devices, a radio mast or aerial, or a satellite dish.	Any structures and plant and equipment situated on or visible above the roofline is as inconspicuous as possible or does not significantly impact on the amenity of the streetscape or neighbours.	

Rul	es	Criteria
R35	5	C35
bou	ages and carports within 15 m of the front ndary are constructed with the same material he corresponding elements of the dwelling.	The construction of garages and carports are compatible with the dwelling design in terms of materials and colours.
3.2	Interface	
R36)	C36
forw	e standing walls or fencing are not permitted vard of the building line except where one or e of the following apply: previously approved in an estate	Fences may be permitted where the proposal meets the requirements contained in the Residential Boundaries Fences General Code.
α,	development plan	
b)	consistent with a relevant precinct code	
c)	it is a gate to a maximum height of 1.8m in an established, vigorous hedge	
d)	it is a courtyard wall that meets the requirements of R37/C37.	
R37	,	C37
Cou	irtyard walls forward of the building line have:	a) Courtyard walls forward of the building line
a)	a total length not exceeding 50% of the width of the block, or 70% in the case of blocks less than 12m wide, at the line of the	may be considered where the existing front building facade is maintained as the dominant built element in the streetscape.
b)	wall a minimum setback from the front boundary of not less than 50% of the minimum front	 b) The courtyard wall reads as a secondary built element of appropriate proportions and character with respect to:
	street setback	i) height
c)	a maximum height not exceeding 1.8m	ii) relationship to verge footpath
d)	brick, block or stonework construction, any of which may be combined with feature	iii) total proportion relative to the building width
	panels	iv) colour and design features
e)	the area between the wall and the front	v) transparency and articulation
	boundary planted with shrubs	vi) protection of existing desirable landscape features
f)	courtyard walls do not obstruct site lines for vehicles and pedestrians on public paths on driveways in accordance with A2890.1- <i>The</i>	vii)tree and shrub planting forward of the wall
AL	Australian Standard for Off-Street Parking.	 courtyard walls do not obstruct sight lines for vehicles and pedestrians on public paths or driveways in accordance with AS2890.1- The Australian Standard for Off-Street Parking.

Rules	Criteria
R38	
Fences are permitted in accordance with the <i>Common Boundaries Act 1981.</i>	This is a mandatory requirement. There is no applicable criterion.

Element 4: Parking and Site Access

- a) To encourage design of access and parking as part of the overall design of the development
- b) To provide sufficient, convenient, accessible and safe parking to meet the needs of the residents and visitors
- c) To ensure that parking facilities do not detract from streetscape amenity and surveillance of the street
- d) To ensure that parked vehicles do not obstruct the passage of vehicles on the carriageway or create traffic hazards

Rules	Criteria	
4.1 Vehicle Access		
R39	C39	
There is one driveway and kerb crossing for each block.	Provided all other rules in this element are met, more than one driveway and kerb crossing over the verge may be permitted for:	
	 a) forward entry to roads carrying greater than 3000 vpd; or 	
	 b) large blocks where the visual impact to the streetscape is not adversely affected, provided the site access is of appropriate proportions and character with respect to: 	
	i) relationship to verge footpath	
	ii) total proportion of the width of the access relative to the building width	
	iii) design features	
	iv) protection of existing landscape features.	

Ru	les	Criteria
R40)	C40
	e location and design of residential driveway ge crossings are: 1.2 m horizontally clear of stormwater sumps and other services	If the development proposal does not comply with R40 the application will be referred to the Department of Territory and Municipal Services in accordance with the requirements of the <i>Planning</i>
b)	1.5 m horizontally clear of transformers, bus stops, public light poles	and Development Act 2007.
c)	6.0 m horizontally clear of the tangent point of the radius of the curve on a corner block (excluding locations with roundabouts and signalised intersections, which require separate formal approval and support from Asset Acceptance)	
d)	uphill grade of less than 17% as measured from the kerb; downhill grade of less than 12% as measured from the kerb	
e)	at a right angle to the kerb line with a maximum 10% deviation	
f)	a maximum of 5.5 m width, and a minimum of 5 m width at the kerb, a minimum 3 m width at the front boundary, and a maximum width no greater than the width at the kerb	
g)	outside of the drip line of mature trees, and a minimum of 3 m clear of small and new street trees	
h)	compliant with AS 2890.1 – <i>The Australian</i> <i>Standard for Off Street Parking</i> as amended from time to time, having particular regard for sightlines and cross fall of the site	
i)	where there is a public footpath across the driveway verge crossing, the footpath is continuous (i.e. the footpath is to have precedence). If the existing footpath is replaced, it is to be constructed at the same level in the same material and colour as the original.	

Rules	Criteria	
4.2 Parking		
R42	C42	
Two car-parking spaces are provided on the site.	Parking complies with the requirements of the Parking and Vehicular Access General Code and ensures:	
	 a) the amenity of neighbouring residential areas and streetscapes is not unacceptably affected by the provision of parking and access 	
	 b) no traffic hazards are created by the provision of access and parking facilities for a development 	
	 c) the safety of all users, especially pedestrians and cyclists, is considered 	
	 the creation of community surveillance of car parking areas by people using neighbouring areas 	
	 e) parking generated by a development does not unacceptably affect the safe and efficient functioning of traffic and access to neighbouring areas 	
	 f) adequate supply of parking for the level of demand generated by the development 	
	 g) safe and efficient access for all users, with the needs of residents and visitors being catered for by the on-site provision of adequate parking. 	

Rules		Criteria
R43	· · · · · · · · · · · · · · · · · · ·	C43
a)	Car-parking spaces: i) can be in tandem where they belong to	Parking complies with the requirements of the Parking and Vehicular Access General Code and ensures:
	the same dwelling, except for visitor parking where requiredii) do not encroach any property	 a) the amenity of neighbouring residential areas and streetscapes is not unacceptably affected by the provision of parking and
b)	boundaries. One space is capable of being roofed and be behind the front zone.	 access b) no traffic hazards are created by the provision of access and parking facilities for
C)	Minimum dimensions of on-site car parking spaces are:i) 6.0 x 3.0 m single roofed space	a developmentc) the safety of all users, especially pedestrians and cyclists, is considered
	ii) 6.0 x 5.5 m double roofed space	 the creation of community surveillance of car parking areas by people using neighbouring areas
	iii) 5.5 x 3.0 m unroofed space (unless for multiple spaces side by side, in which case, minimum 5.5 x 2.6 m per unroofed space is required)	 areas parking generated by a development does not unacceptably affect the safe and efficient functioning of traffic and access to
	iv) 6.7 x 2.3 m parallel parking spacesv) 2.1 m minimum height to any overhead	 neighbouring areas f) adequate supply of parking for the level of demand generated by the development
d)	structure Sightlines for off-street car-parking facilities are designed in accordance with the relevant requirements in AS2890.1 - <i>The</i> <i>Australian Standard for Off Street Parking.</i>	 g) safe and efficient access for all users, with the needs of residents and visitors being catered for by the on-site provision of adequate parking.
R44		C44
ope	maximum total width of garage door nings and external width of carports is 6m, or o of the frontage of the dwelling, whichever is	Parking complies with the requirements of the Parking and Vehicular Access General Code and ensures:
less		 a) the amenity of neighbouring residential areas and streetscapes is not unacceptably affected by the provision of parking and access
		 b) no traffic hazards are created by the provision of access and parking facilities for a dwelling
		 c) the safety of all users, especially pedestrians and cyclists, is considered
		 d) parking generated by a dwelling does not unacceptably affect the safe and efficient functioning of traffic and access to neighbouring areas

3.2 Residential Zones - Single Dwelling Housing Development Code Effective: 21 August 2009

Rules	Criteria
	 e) safe and efficient access for all users, with the needs of residents and visitors being catered for by the on-site provision of adequate parking.
R45 Provision for vehicle parking is not permitted on verges.	This is a mandatory requirement. There is no applicable criterion.

Element 5: Amenity

- a) Development is sited and designed to promote energy efficiency and maximise solar access to private open space and living areas of dwellings
- b) Dwellings are provided with private and useable private open space that is integrated with, and directly accessible from, the living areas of the dwelling

Rules	Criteria	
5.1 Solar Access		
R46 Development is sited to allow a minimum of 3 hours of direct sunlight onto the floor or internal wall of the main daytime living area of the dwelling between the hours of 9.00 am and 3.00 pm on 21 June (winter solstice).	This is a mandatory requirement. There is no applicable criterion.	
5.2 Private Open Space		
R47	C47	
The development provides 60% of the area of the block, less 50m ² , as private open space.	Private open space is of dimensions to suit the projected requirements of the dwelling's occupants and to accommodate both outdoor recreation needs as well as providing space for service functions such as clothes drying and domestic storage.	
R48	C48	
 At least one area of private open space is provided on-site to meet the following minimum area and dimension requirements: a) 10% of the area of the block b) 6 m x 6 m. 	Private open space is of dimensions to suit the projected requirements of the dwelling's occupants and to accommodate both outdoor recreation needs as well as providing space for service functions such as clothes drying and domestic storage.	
R49	C49	
 An area of private open space with a minimum dimension of at least 6 metres is: a) screened from public view b) not forward of the building line except where permitted by, and illustrated in, an approved estate development plan 	 a) Private open space is capable of enabling an extension of the function of the dwelling for relaxation, dining, entertainment, recreation, and it is directly accessible from the dwelling. b) Private open space forward of the front building line ensures the amenity of the 	
 c) located (i) not to the south, south-east or south-west of the dwelling, or 	private open space and the dwelling is protected whilst maintaining opportunities for passive surveillance.	

Rules	Criteria
 (ii) to maintain a minimum three hours sunlight onto 50% of the ground between the hours of 9:00am and 3:00pm on 21 June (winter solstice) d) at ground level and directly accessible from a main daytime living area of the dwelling 	c) Private open space is to take account of outlook, natural features of the site and neighbouring buildings or open space and to provide for maximum year round use.
R50	C50
A minimum of 50% of the private open space is to be retained as planting area.	Unpaved or unsealed areas are provided to facilitate on-site infiltration of stormwater run-off and provision of landscaping.

Element 6: Environment

Intent:

a) To encourage harvesting of rainwater and the efficient use of water resources

Note: Refer to the Water Ways: Water Sensitive Urban Design General Code for more information on Water Sensitive Urban Design

Ru	les	Criteria
6.1	Water Sensitive Urban Design	
R5	1	
a)	For all new dwellings (including in established areas), as well as extensions and alterations that increase the gross floor area by more than 50%, evidence is provided that shows the development achieves a minimum 40% reduction in mains water consumption compared to an equivalent development constructed in 2003, using the ACTPLA on- line assessment tool or another tool as included in the Water Ways: Water Sensitive Urban Design General Code. The 40% target is met without any reliance on landscaping measures to reduce consumption	This rule, or Rule 52 or Rule 53, are mandatory requirements. There is no applicable criterion.
b)	Rule 52 or Rule 53 applies.	

Rules			Criteria
R5	R52		
If Rule 51 or Rule 53 is not met for all new dwellings (including in established areas), as well as extensions and alterations that increase the gross floor area by more than 50%, then water storage of the following capacity are provided on- site for each dwelling:		gs (including in established areas), as well nsions and alterations that increase the oor area by more than 50%, then water of the following capacity are provided on-	This rule, or Rule 51 or Rule 53, are mandatory requirements. There is no applicable criterion.
a)	<30	00m ² block	
	i)	No minimum water storage requirement	
	ii)	minimum $\star\star\star$ rated plumbing fixtures	
b)	sm	all block: 300 – 499m ²	
	i)	minimum storage: 2000 litres	
	ii)	50% or 75m ² of roof area, whichever is the lesser, is connected to the tank and the tank is connected to at least the toilet, laundry cold water and all external taps	
C)	me	dium block: 500-800m ²	
	i)	minimum storage: 4000 litres	
	ii)	50% or 100m ² of roof area, whichever is the lesser, is connected to the tank and the tank is connected to at least the toilet, laundry cold water and all external taps	
d)	larg	ge block: >800m ²	
	i)	minimum storage: 10,000 litres	
	ii)	50% or 125m ² of roof area, whichever is the lesser, is connected to the tank and the tank is connected to at least the toilet, laundry cold water and all external taps	
R53			
If Rule 51 or Rule 52 is not met for all new dwellings (including in established areas), as well as extensions and alterations that increase the gross floor area by more than 50%, a greywater system captures all bathroom and laundry greywater and treats it to Class A standard. The treated greywater is connected to all laundry cold water, toilet flushing and all external taps.		gs (including in established areas), as well nsions and alterations that increase the oor area by more than 50%, a greywater captures all bathroom and laundry ter and treats it to Class A standard. The greywater is connected to all laundry cold	This rule, or Rule 51 or Rule 52, are mandatory requirements. There is no applicable criterion.

Part C(2) – Single Dwelling Housing - Additional Controls for Deakin and Forrest

This part of the Code applies to development applications for single dwelling housing in Deakin, Sections 5-8 and Forrest, Sections 20-22 and 26-27. It provides additional controls to, or controls that are to be applied in lieu of, those in C(1) for single dwelling housing. The controls have been applied due to the distinctive environmental quality of these historic Sections of South Canberra, particularly in relation to streetscape, block size, on site landscape and built form.

These controls are either in addition to, or in lieu of, those in Part C(1). Where a control is in addition to one contained in Part C(1) it will be identified with the words **'Additional Control'** in the Item title bar. Where a control is in lieu of one contained in Part C(1) it will identify which control it replaces.

Parts A, B and C(1) of this Code also apply.

Element 2: Building and Site Controls

Intent:

- a) To ensure that buildings are compatible, and complement, the built form, siting and scale of surrounding properties and are of an appropriate residential character.
- b) To ensure buildings are designed and sited to provide privacy between neighbours

Rules	Criteria	
2.1 Height (Additional Control)		
R54		
Buildings do not exceed 11.5 m in height above natural ground level.	This is a mandatory requirement. There is no applicable criterion.	
2.2 Plot Ratio (Replaces A(1) R4 and A(2) R6A)		
R55		
Maximum site density does not exceed a plot ratio of 35%.	Buildings to be limited in scale to ensure compatibility with adjacent development.	
2.3 Front Street Setbacks (Replaces R30)		
R56	C56	
Buildings are setback a minimum of 10 m from the front street boundary.	Front street setbacks respect the established building lines of surrounding properties.	
2.4 Side and Rear Setbacks (Replaces R31 and R32)		
	C57	
There is no applicable rule.	Buildings and other structures are sited and designed to protect a reasonable amount of privacy and solar access to adjacent dwellings and their private open space.	

3.2 Residential Zones - Single Dwelling Housing Development Code Effective: 21 August 2009

Element 3: Built Form

Intent:

a) To ensure that buildings are compatible, and complement, the built form, siting and scale of surrounding properties and are of an appropriate residential character.

Rul	es	Criteria
3.1	Materials and Finish (Additional Control)	
R58		C58
Buil	dings are constructed:	Building materials are compatible and
a)	of masonry materials	complement adjacent development.
b)	with pitched roofs, except where alterations and/or additions are proposed to existing flat roofed houses.	

Element 5: Amenity

Intent:

New development blends into the landscape setting and character of the locality

Rules	Criteria
5.1 Landscaping (Additional Control)	
There is no applicable rule.	C59 An evaluation of exiting trees is undertaken and a comprehensive landscape design, indicating the size and type of species proposed, is submitted for consideration.

Part C(3) - Single Dwelling Housing - Compact Blocks in New Estates

This part of the Code applies to development applications for single dwelling housing on Compact Blocks, ie. blocks having a site area 250m² or less. Part B of the Code also applies. Part A of the Code does not apply.

Residential compact blocks provide opportunities within Residential Zones for small household blocks of up to, and including, 250m². Residential compact blocks aim to increase the range of housing alternatives in new estates and entry price points to meet the diverse housing requirements of the Canberra community. Single dwelling housing on compact blocks is one tool for the delivery of affordable housing.

Element 2: Building and Site Controls

- a) To ensure buildings complement the built form, siting and scale of surrounding properties and are of an appropriate residential character
- b) To ensure buildings are designed and sited to:
 - i) Provide privacy between neighbours and between occupants and the public
 - ii) Provide adequate light and natural ventilation between dwellings
 - iii) Contribute to attractive streetscapes

Rules	Criteria
2.1 Height – RZ1 Zone	
R60	
Buildings do not exceed 2 storeys. Attics or basement car parking are not permitted where they are located directly above or below any 2 storey element of the dwelling.	This is a mandatory requirement. There is no applicable criterion.
2.2 Height – Other Zones	
R61	
Buildings do not exceed 2 storeys. Attics, basements or basement car parking are permitted.	This is a mandatory requirement. There is no applicable criterion.
2.3 Front Street Setback (including both frontages on a corner block)	
R62	
Front setbacks are a minimum of:	This is a mandatory requirement. There is no
 a) 3m to lower floor level and upper floor level of the dwelling; 	applicable criterion.
b) 5.5m to the garage or carport.	

Rules		Criteria
Except		
c)	for a rear loading block, minimum front setback to the rear lane:	
	 Om to lower floor level and upper floor level of the dwelling; 	
	ii) 0m to the garage or carport.	
Or		
d)	Where adjoining pedestrian paths with a width of 6 metres or less, minimum front setback to the pedestrian path:	
	 Om to lower floor level and upper floor level of the dwelling; 	
	ii) 0m to the garage or carport.	
2.4	Rear Setback	
R63	3	
Rea	ar setbacks are a minimum of:	This is a mandatory requirement. There is no
a)	for single storey dwelling – 3m;	applicable criterion.
b)	for two storey dwelling – 4m to lower floor level and upper floor level.	
2.5	Side Setback	
R64	4	
Sid	e setbacks are a minimum of:	This is a mandatory requirement. There is no
a)	Lower floor level:	applicable criterion.
	i) 0 m to both side boundaries; or	
	 ii) 0 m to one side boundary and 900mm to blank wall or 1.5 m to windows or doors facing the side boundary. 	
b)	Upper floor level:	
	i) 0 m to both side boundaries; or	
	 ii) 0 m to one side boundary and 900mm to blank wall or 1.5 m to windows facing the side boundary, with sill heights to be ≥ 1.7 m from the floor or with permanently fixed panes of obscure glass. 	

Rules		Criteria
2.6	Side Setback – Corner Block	
R6	5	
Sid of:	e setbacks for a corner block are a minimum	This is a mandatory requirement. There is no applicable criterion.
a)	for <i>lower floor level</i> :	
	 i) 3m to the shorter side boundary and 0m to the longer side boundary; or 	
	 ii) 3m to the shorter side boundary and 900mm to blank walls and 1.5m to windows and doors facing the longer side boundary. 	
	Except for a rear loading block:	
	iii) 0m to both side boundaries; or	
	 iv) 0m to the shorter side boundary and 900mm to blank walls and 1.5m to windows or doors facing the longer side boundary. 	
b)	for upper floor level:	
	 i) 3m to the shorter boundary and 0m to the longer boundary; or 	
	 ii) 3m to the north facing boundary and 0m where the lower floor level is built to the side boundary, otherwise 900mm to blank walls and 1.5m to windows facing the side boundary with a sill height ≥ 1.7m above the upper floor level finished floor level or to windows with permanent fixed panes of obscure glass 	
exc	ept for a rear loading block;	
	iii) 0m where the lower floor level is built to the side boundary, otherwise 900mm to blank walls and 1.5m to windows facing the side boundary with a sill height ≥1.7m above the upper floor level finished floor level or to windows with permanent fixed panes of obscure glass.	

NI2008-27

Element 3: Built Form

- a) To provide a high amenity interface with adjacent standard block development
- b) To ensure that fencing will assist in providing privacy to open space areas
- c) To contribute to attractive streetscapes

Rules		Criteria
3.1	Materials and Finishes	
R66		C66
pre- finis <i>Aus</i> for (that is ar	al roofing and/or metal walling is painted or coloured other than in white or off-white. A h is white or off-white when, compared to <i>tralian Standard AS 2700 – Colour Standards</i> <i>General Purposes</i> , the colour which under standard that most closely matches the finish hy of the following colour codes or names er that standard:	Roofing and/or wall finish to avoid glare.
a)	Y31 (Lily Green), Y33 (Pale Primrose), or Y35 (Off White);	
b)	X33 (Warm White);	
c)	R32 (Apple Blossom), R33 (Ghost Gum);	
d)	B33 (Mist Blue), or B35 (Pale Blue	
e)	G42 (Glacier);	
f)	N14 (White).	
3.2	Interface	
R67		
Fror heig	nt fences and courtyard walls are a maximum ht:	This is a mandatory requirement. There is no applicable criterion.
a)	of 1200mm and constructed of transparent style materials with one portion up to a maximum height of 1500mm where located adjacent to the dwelling's main area or private open space; or	
b)	as specified in a Precinct Code applying to the site.	
R68		
Where a fence or courtyard wall is forward of the building line and is required to screen private open space on a corner block, the wall or fence is:		This is a mandatory requirement. There is no applicable criterion.
a)	minimum front setback: 2m;	

Rules	Criteria
b) maximum height: 1.8m	
except where permitted by the <i>Residential Boundary Fences General Code</i> .	

Element 4: Parking and Site Access

- a) To encourage design of access and parking as part of the overall design of the development
- b) To provide sufficient, convenient, accessible and safe parking to meet the needs of the residents
- c) To ensure that parking facilities do not detract from the streetscape amenity and surveillance of the street
- d) To ensure that parked vehicles do not obstruct the passage of vehicles on the carriageway or create traffic hazards

Rule	S	Criteria
4.1	Vehicle Access	
R69		
and k	<i>ront loaded blocks</i> , there is one driveway kerb crossing for each block with a width of 3 the front street boundary.	This is a mandatory requirement. There is no applicable criterion.
4.2 I	Parking	
R70		
	ithstanding the provisions of R62 & R63, car ng is provided and located on the block as vs:	This is a mandatory requirement. There is no applicable criterion.
, (for a 1 bedroom dwelling - 1 space setback 0m from the front street boundary where not provided as a garage or carport;	
	pt for a rear loading block – 1 space setback om the rear lane.	
t t	for a dwelling containing 2 or more bedrooms - 2 spaces accommodated in tandem setback 0m from the front street boundary, where not provided as a garage or carport;	
	pt for a rear loading block – 2 spaces ack 0m from the rear lane;	

Rules	Criteria
R71	
For <i>rear loaded blocks</i> , vehicle access is to be provided from a rear lane only. No car accommodation is to be provided to the front street boundary.	This is a mandatory requirement. There is no applicable criterion.
R72	
For <i>rear loaded blocks</i> , finished floor levels of car accommodation are to match the verge levels provided at the property boundary. Changes to verge levels will not be permitted.	This is a mandatory requirement. There is no applicable criterion.
R73	
No infill panels are to be provided to any carport.	This is a mandatory requirement. There is no applicable criterion.
R74	
Minimum side setback of 0 m to any carport or garage.	This is a mandatory requirement. There is no applicable criterion.
4.3 Circulation/Pedestrian Access	
R75	
Pedestrian access is to be provided from the street address.	This is a mandatory requirement. There is no applicable criterion.

Element 5: Amenity

Intent:

- a) Development is sited and designed to promote energy efficiency and maximise solar access to private open space and living areas of dwellings
- b) Dwellings are provided with private and useable private open space that is integrated with, and directly accessible from, the living areas of the dwelling

Rules	Criteria	
5.1 Solar Access		
R76	C76	
Development is sited to allow the main daytime living areas and private open space of the dwelling to have a northerly orientation.	The orientation of the dwelling optimises solar access to living areas and the private open space.	
5.2 Private Open Space		
R77		
The development provides at least one area of private open space to meet the following minimum requirements:	This is a mandatory requirement. There is no applicable criterion.	
a) At ground level and directly accessible from a main daytime living area of the dwelling		
b) A minimum dimension of 3 m x 3 m.		

NI2008-27

Element 6: Environment

Intent:

- a) To encourage the efficient use of water resources
- b) Note: Refer to Water Ways: Water Sensitive Urban Design General Code for more information on Water Sensitive Urban Design

Rules	Criteria
6.1 Water Sensitive Urban Design	
R78	
Minimum $\bigstar \bigstar \bigstar$ rated plumbing fixtures are provided to the dwelling.	This is a mandatory requirement. There is no applicable criterion.

Element 7: Services

Intent:

a) To provide site facilities and service areas and design them to be convenient and visually attractive

Rules	Criteria
7.1 Site Facilities	
R79	
A storage space for mobile garbage and recycling bins is to be provided, to allow bins to be screened from public view.	This is a mandatory requirement. There is no applicable criterion.
R80	
External clothes drying facilities are to be provided. These facilities are to be screened from public view.	This is a mandatory requirement. There is no applicable criterion.