NUZ1 - Broadacre Zone

Zone Objectives

- a) Make provision in a predominantly rural landscape setting for a range of uses which require larger sites and/or a location outside urban areas
- b) Make provision for activities requiring clearance zones or protection from conflicting development
- c) Ensure that development does not adversely impact or visually intrude on the landscape and environmental quality of the locality
- d) Ensure, where appropriate, that development and the use of land does not undermine the future use of land which may be required for urban and other purposes

NUZ1 – Broadacre Zone Development Table

EXEMPT

Development approval not required, may need building approval

Exempt Development identified in Section 20 and Schedule 1 of the *Planning and Development Regulation 2008*.

ASSESSABLE DEVELOPMENT

Development application required

MINIMUM ASSESSMENT TRACK

CODE

Development application required and assessed in the Code Track

Development Code

No development identified.

MINIMUM ASSESSMENT TRACK

MERIT

Development application required and assessed in the Merit Track, unless specified in Schedule 4 of the Planning and Development Act 2007 (as Impact Track) or listed as prohibited in the Site Specific section below

Development	Code
Agriculture	
Ancillary use	
Animal care facility	
Animal husbandry	
Caravan park/camping ground	
Cemetery	
Communications facility	
Community activity centre	
Consolidation	
Defence installation	
Demolition	
Educational establishment	
Emergency services facility	
Farm Tourism	
Health facility	
Land management facility	
MAJOR UTILITY INSTALLATION	Non-Urban Zones Development Code
Minor use	Non-orban Zones Development Code
Municipal depot	
Nature conservation area	
Outdoor recreation facility	
Parkland	
Place of worship	
Residential care accommodation	
Road	
Scientific research establishment	
Sign	
Subdivision	
Supportive housing	
Temporary use	
Tourist facility	
Transport depot	
Veterinary hospital	
Woodlot	

	evelopments that may be app the additional developments	proved subject to assessment. Thes are listed below	
Site Identifier	Additional Development		
Deakin Section 65 Block 1 and 3 (Figure 1)	Australian Mint	33.0	
o (r igaro 1)	Car park		
	Freight transport facility		
	General industry		
	Hazardous industry		
	Hazardous waste facility		
	Incineration facility		
Jerrabomberra Blocks 182,	Light industry		
2100, 2099, 2000 and 2101	Offensive industry		
Figure 2)	Recycling facility		
	Recyclable materials		
	collection		
	Store		
	Warehouse		
	Waste transfer station		
lerrabomberra Block 2031 Figure 3)	Mining industry	Non-Urban Zones Developmen Code	
,	Land fill site		
	Recycling facility		
Jerrabomerra Block 2114	Recyclable materials		
(Figure 4)	collection		
	Waste transfer station		
Lyneham and District of Gungahlin (Figure 5)	Place of assembly		
Pialligo Area 'a' (Figure 6)	Bulk landscape supplies		
rialigo Area a (rigure o)	Retail plant nursery		
Pialligo Area 'b' (Figure 6)	Produce market		
Pialligo Sections 23, 24, 25 & 26 (Figure 3)	Mining Industry		
Symonston Area 'a' (Figure 7)	Cultural facility		
Symonston Area 'b' (Figure 7)	Mobile home park		
	INIMUM ASSESSMENT T		
	olication required and assess		
Development October 1997	A1 111	Code	
Corrections facility	Non-Urbar	n Zones Development Code	
		rit Track development where the ction 134 of the Planning and	
A development that would be identified as prohibited deve		onal Capital Plan but which is	
 Development specified in Solisted as prohibited developr 		d Development Act 2007 and not	
	r Section 123 and Section 12 rohibited development in this	24 of the Planning and Development	

5. Any development not listed in this Table.

PROHIBITED

A development application can not be made

Development listed below is prohibited development except where it is listed elsewhere in the

Development Table.

Airport Liquid fuel depot

Aquatic recreation facility Light industry

Boarding house Mining industry

Bulk landscape supplies Mobile home park

Business agency Motel

Caretakers residence Multi-unit housing Car park Offensive industry

Child care centre Office

Civic administration Overnight camping area

Club Pedestrian plaza Community theatre Place of assembly

Commercial accommodation unit Plant and equipment hire establishment

Craft workshop Plantation forestry
Cultural facility Playing field
Drink establishment Produce market
Drive-in cinema Public agency

Financial establishment Public transport facility

Freight transport facility Railway use

Funeral parlour Recyclable materials collection

General industry Recycling facility

Group or organized camp Religious associated use

Guest house Relocatable unit Habitable suite Restaurant

Hazardous industry Sand and gravel extraction

Hazardous waste facility Service station

Home business SHOP

Hospital Stock/sale yard

Hotel Store

Incineration facility
Indoor entertainment facility
Indoor recreation facility
Vehicle sales
Warehouse

Industrial trades Waste transfer station Land fill site Zoological facility

Specific areas have developments that are prohibited in those areas. These areas and the additional developments are listed below

Site Identifier	Development
Jerrabomberra Blocks 2223, 2100, 2099, 2000 and 2101 (Figure 2)	Agriculture
	Animal care facility
	Animal husbandry
	Caravan park/camping ground
	Cemetery
	Community activity centre
	Corrections facility
	Educational establishment
	Farm tourism
	Health facility
	Land management facility
	Municipal depot
	Nature conservation area
	Outdoor recreation facility

9.1 NUZ1 - Broadacre Zone Development Table

NI2008-27

page 4

	Place of worship
	Road
	Scientific research establishment Residential care accomodation
	Tourist facility
Jerrabomberra Blocks 182, 2100, 2099, 2000	Transport depot
and 2101 (Figure 2)	Veterinary hospital
, ,	Woodlot
	Caravan park/camping ground
	Cemetery
	Communications facility
	Community activity centre
	Corrections facility
	Defence installation
	Educational establishment
	Emergency services facility
	Health facility
Pialligo Areas 'a' and 'b' (Figure 6)	Land management facility
Talligo Areas a and b (Figure 6)	MAJOR UTILITY INSTALLATION
	Municipal depot
	Place of worship
	Residential care accommodation
	Road
	Scientific research establishment
	Supportive housing
	Tourist facility
	Transport depot
	Woodlot
	Animal care facility
Pialligo Area 'b' (Figure 6)	Animal husbandry
	Veterinary hospital
	Animal care facility
	Caravan park/camping ground
	Cemetery
	Communications facility
Symonston Area 'a' (Figure 7)	Community activity centre
	Corrections facility
	Defence installation
	Emergency services facility
	Health facility
	Land management facility
	MAJOR UTILITY INSTALLATION
	Municipal depot
	Place of worship
	Residential care accommodation
	Residential care accommodation
	Scientific research establishment
	Supportive housing
	Tourist facility
	Transport depot
	Veterinary hospital
	Woodlot

OTHER CODES

PRECINCT CODES

Where a proposal is within an area covered by one of the following Precinct Codes, that Code applies in addition to any specified Development Code:

No Codes identified

GENERAL CODES

The following General Codes may be called up by Development Codes as relevant considerations in assessing a Development Application:

Access and Mobility	Parking and Vehicular Access
Bicycle Parking	Planning for Bushfire Risk Mitigation
Communications Facilities and Associated Infrastructure	Signs
Community and Recreation Facilities Location	Water Sensitive Urban Design
Crime Prevention Through Environmental Design	Water Use and Catchment

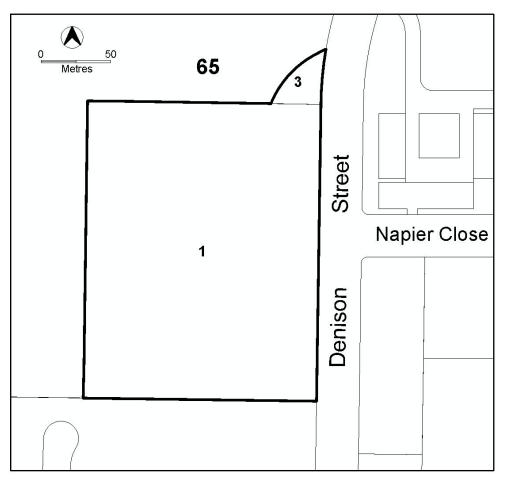


Figure 1 Australian Mint, Deakin

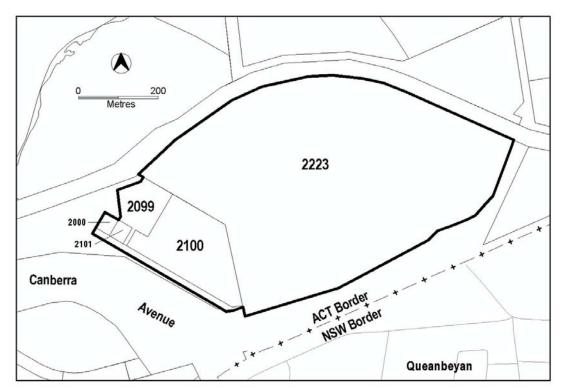
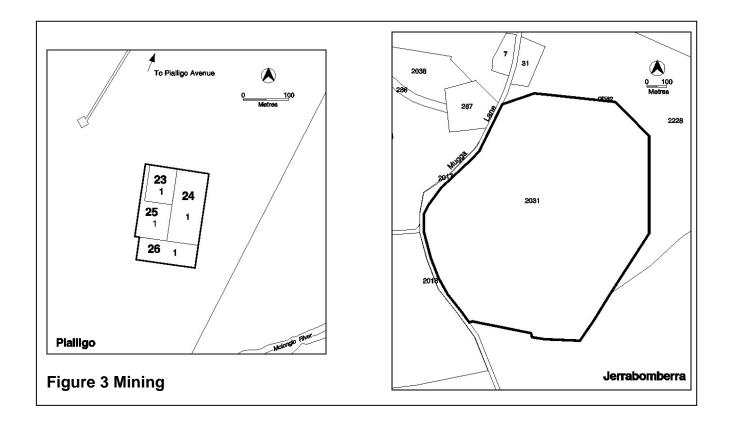


Figure 2 Harman Industrial Area, Jerrabomberra



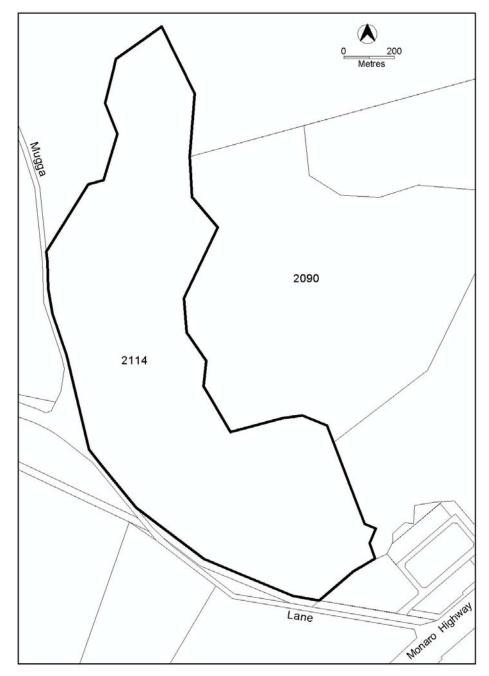


Figure 4 Mugga Lane Landfill, Jerrabomberra

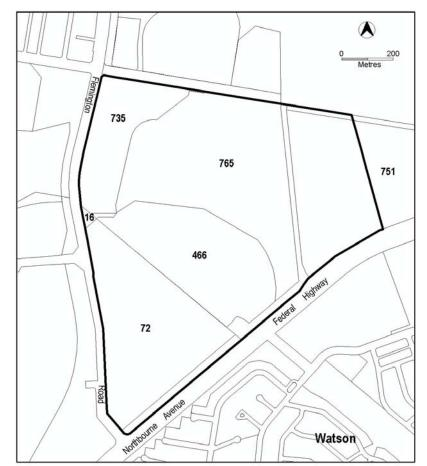


Figure 5 Lyneham and District of Gungahlin

