NUZ1 - Broadacre Zone

Zone Objectives

- a) Make provision in a predominantly rural landscape setting for a range of uses which require larger sites and/or a location outside urban areas
- b) Make provision for activities requiring clearance zones or protection from conflicting development
- c) Ensure that development does not adversely impact or visually intrude on the landscape and environmental quality of the locality
- d) Ensure, where appropriate, that development and the use of land does not undermine the future use of land which may be required for urban and other purposes

NUZ1 – Broadacre Zone Development Table

EXEMPT

Development approval not required, may need building approval

Exempt Development identified in Section 20 and Schedule 1 of the *Planning and Development Regulation 2008*.

ASSESSABLE DEVELOPMENT

Development application required

MINIMUM ASSESSMENT TRACK

CODE

Development application required and assessed in the Code Track

Development Code

No development identified.

MINIMUM ASSESSMENT TRACK

MERIT

Development application required and assessed in the Merit Track, unless specified in Schedule 4 of the Planning and Development Act 2007 (as Impact Track) or listed as prohibited in the Site Specific section below

Development	ection below Code
Agriculture	
Ancillary use	-
Animal care facility	
Animal husbandry	
Caravan park/camping ground	
Cemetery	
Communications facility	_
Community activity centre	_
Consolidation	
Defence installation	
Demolition	
Educational establishment	
Emergency services facility	
Farm Tourism	
Health facility	
Land management facility	
MAJOR UTILITY INSTALLATION	Non-Urban Zones Development Code
Minor use	Non-orban Zones Development Code
Municipal depot	
Nature conservation area	
Outdoor recreation facility	
Parkland	
Place of worship	
Residential care accommodation	
Road	
Scientific research establishment	
Sign	
Subdivision	
Supportive housing	
Temporary use	
Tourist facility	
Transport depot	
Veterinary hospital	_
Woodlot	

areas and	the additional developments	are listed below
Site Identifier	Additional Development	
Deakin Section 65 Block 1 and	<u> </u>	
3 (Figure 1)	Australian Mint	
	Car park	
	Freight transport facility	
	General industry	
	Hazardous industry	
	Hazardous waste facility	
	Incineration facility	
Jerrabomberra Blocks 182,	Light industry	
2100, 2099, 2000 and 2101	Offensive industry	
Figure 2)	Recycling facility	
	Recyclable materials	
	collection	
	Store	
	Warehouse	
	Waste transfer station	
Jerrabomberra Block 2031		Non-Urban Zones Developmen
(Figure 3)	Mining industry	Code
	Land fill site	
Jarrahamarra Black 2414	Recycling facility	
Jerrabomerra Block 2114	Recyclable materials	
(Figure 4)	collection	
	Waste transfer station	
Lyneham and District of Gungahlin (Figure 5)	Place of assembly	
Pialligo Area 'a' (Figure 6)	Bulk landscape supplies	
rialiigo Area a (rigure o)	Retail plant nursery	
Pialligo Area 'b' (Figure 6)	Produce market	
Pialligo Sections 23, 24, 25 &	Mining Industry	
26 (Figure 3)	Mining Industry	
Symonston Area 'a' (Figure 7)	Cultural facility	
Symonston Area 'b' (Figure 7)	Mobile home park	
	INIMUM ASSESSMENT I IMPACT Dication required and assess	
Development Development		Code
Corrections facility	Non-Urba	n Zones Development Code
A development that is not are	n Exempt, Code Track or Me	rit Track development where the ction 134 of the Planning and
A development that would b identified as prohibited deve		onal Capital Plan but which is
Development specified in Solisted as prohibited developed		d Development Act 2007 and not
	er Section 123 and Section 1: rohibited development in this	24 of the Planning and Development

5. Any development not listed in this Table.

PROHIBITED

A development application can not be made

Development listed below is prohibited development except where it is listed elsewhere in the Development Table.

Airport Liquid fuel depot
Aquatic recreation facility
Boarding house Mining industry
Bulk landscape supplies Mobile home park
Business agency Motel

Caretakers residence Multi-unit housing
Car park Offensive industry

Car park
Child care centre
Offensive industry
Office

Civic administration Overnight camping area

Club Pedestrian plaza Community theatre Place of assembly

Commercial accommodation unit Plant and equipment hire establishment

Craft workshop
Cultural facility
Produce market
Public agency

Drive-in cinema Public transport facility

Financial establishment Railway use

Freight transport facility Recyclable materials collection

Funeral parlour Recycling facility

General industry Religious associated use

Group or organized camp

Guest house

Relocatable unit
Restaurant

Habitable suite Sand and gravel extraction

Hazardous industry Service station

Hazardous waste facility SHOP

Home business Stock/sale yard

Hospital Store

Hotel Tourist resort
Incineration facility Vehicle sales
Indoor entertainment facility Warehouse

Indoor recreation facility

Industrial trades

Waste transfer station
Zoological facility

Land fill site

Specific areas have developments that are prohibited in those areas. These areas and the additional developments are listed below

Site Identifier	Development
Jerrabomberra Blocks 2223, 2100, 2099, 2000	Agriculture
and 2101 (Figure 2)	Animal care facility
	Animal husbandry
	Caravan park/camping ground
	Cemetery
	Community activity centre
	Corrections facility
	Educational establishment
	Farm tourism
	Health facility
	Land management facility
	Municipal depot
	Nature conservation area
	Outdoor recreation facility
	Place of worship

	Road
	Scientific research establishment
	Residential care accomodation
	Tourist facility
	Transport depot
Jerrabomberra Blocks 182, 2100, 2099, 2000 and 2101 (Figure 2)	Veterinary hospital
	Woodlot
	Caravan park/camping ground
	Cemetery
	Communications facility
	Community activity centre
	Corrections facility
	Defence installation
	Educational establishment
	Emergency services facility
	Health facility
Pialligo Areas 'a' and 'b' (Figure 6)	Land management facility
I lamge Aleas a and b (i igule 0)	MAJOR UTILITY INSTALLATION
	Municipal depot
	Place of worship
	Residential care accommodation
	Road
	Scientific research establishment
	Supportive housing
	Tourist facility
	Transport depot
	Woodlot
	Animal care facility
Pialligo Area 'b' (Figure 6)	Animal husbandry
,	Veterinary hospital
	Animal care facility
	Caravan park/camping ground
	Cemetery
	Communications facility
	Community activity centre
	Corrections facility
	Defence installation
	Emergency services facility
	Health facility
Symonston Area 'a' (Figure 7)	Land management facility
	MAJOR UTILITY INSTALLATION
	Municipal depot
	Place of worship
	Residential care accommodation
	Road Road
	Scientific research establishment
	Supportive housing
	Tourist facility
	Transport depot
	Veterinary hospital
	Woodlot

OTHER CODES

PRECINCT CODES

Where a proposal is within an area covered by one of the following Precinct Codes, that Code applies in addition to any specified Development Code:

No Codes identified

GENERAL CODES

The following General Codes may be called up by Development Codes as relevant considerations in assessing a Development Application:

Access and Mobility	Parking and Vehicular Access
Bicycle Parking	Planning for Bushfire Risk Mitigation
Communications Facilities and Associated Infrastructure	Signs
Community and Recreation Facilities Location	Water Sensitive Urban Design
Crime Prevention Through Environmental Design	Water Use and Catchment

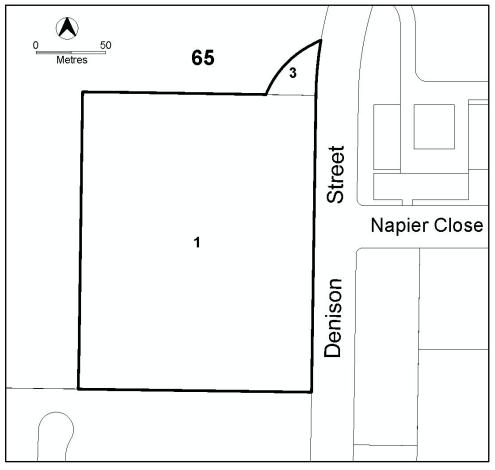


Figure 1 Australian Mint, Deakin

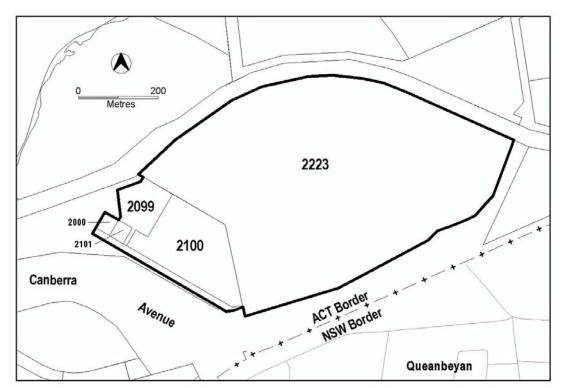
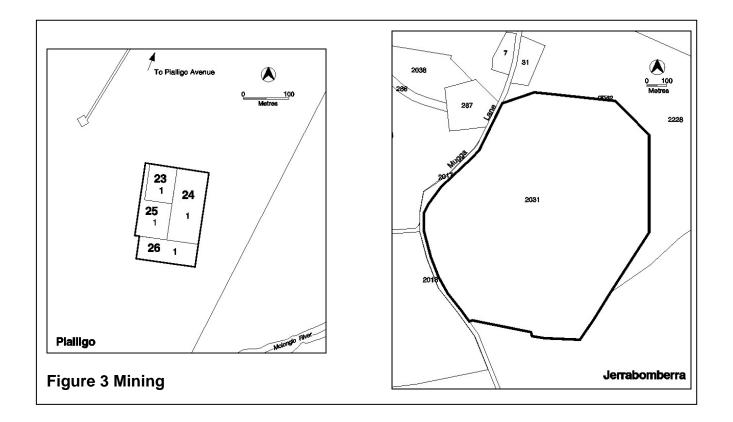


Figure 2 Harman Industrial Area, Jerrabomberra



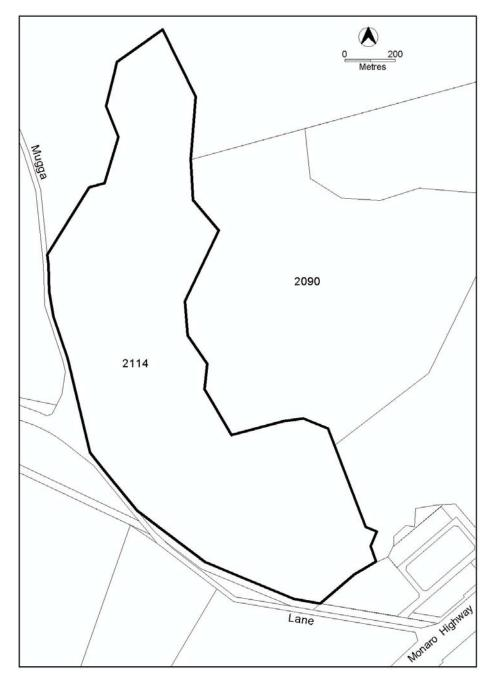


Figure 4 Mugga Lane Landfill, Jerrabomberra

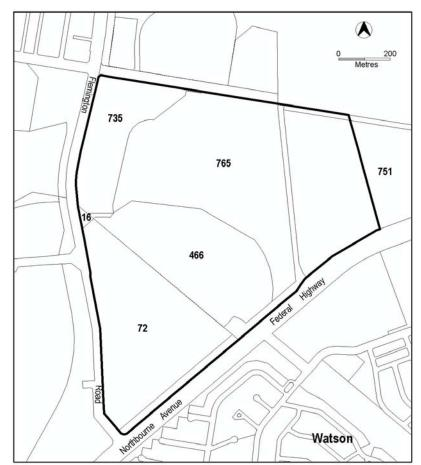


Figure 5 Lyneham and District of Gungahlin

