NUZ1 - Broadacre Zone

Zone Objectives

- a) Make provision in a predominantly rural landscape setting for a range of uses which require larger sites and/or a location outside urban areas
- b) Make provision for activities requiring clearance zones or protection from conflicting development
- c) Ensure that development does not adversely impact or visually intrude on the landscape and environmental quality of the locality
- d) Ensure, where appropriate, that development and the use of land does not undermine the future use of land which may be required for urban and other purposes

NUZ1 – Broadacre Zone Development Table

EXEMPT DEVELOPMENT

Development approval not required, may need building approval

Exempt Development identified in Section 20 and Schedule 1 of the *Planning and Development Regulation 2008*.

ASSESSABLE DEVELOPMENT

Development application required

MINIMUM ASSESSMENT TRACK

CODE

Development application required and assessed in the Code Track

Development Code

No development identified.

MINIMUM ASSESSMENT TRACK

MERIT

Development application required and assessed in the Merit Track, unless specified in Schedule 4 of the Planning and Development Act 2007 (as Impact Track) or listed as prohibited in the Site Specific section below

Development	Code
Agriculture	
Ancillary use	-
Animal care facility	
Animal husbandry	-
Caravan park/camping ground	
Cemetery	1
Communications facility	
Community activity centre	
Consolidation	
Defence installation	
Demolition	
Educational establishment	
Emergency services facility	
Farm Tourism	
Health facility	
Land management facility	
MAJOR UTILITY INSTALLATION	Non-Urban Zones Development Code
Minor use	Non-orban Zones Development Code
Municipal depot	
Nature conservation area	
Outdoor recreation facility	
Parkland	
Place of worship	
Residential care accommodation	
Road	
Scientific research establishment	
Service station	
Sign	
Subdivision	
Temporary use	
Tourist facility	
Transport depot	
Veterinary hospital	
Woodlot	

areas and	the additional developments	are listed below	
Site Identifier	Additional Development		
Deakin Section 65 Block 1 and			
3 (Figure 1)	Australian Mint		
·	Car park		
	Freight transport facility		
	General industry		
	Hazardous industry		
	Hazardous waste facility		
Lawrence Diagle 400	Incineration facility		
Jerrabomberra Blocks 182,	Light industry		
2100, 2099, 2000 and 2101	Offensive industry		
(Figure 2)	Recycling facility		
	Recyclable materials		
	collection		
	Store		
	Warehouse		
	Waste transfer station		
Jerrabomberra Block 2031 (Figure 3)	Mining industry	Non-Urban Zones Developmen Code	
	Land fill site		
	Recycling facility		
Jerrabomerra Block 2114	Recyclable materials		
(Figure 4)	collection		
	Waste transfer station		
Lyneham and District of Gungahlin (Figure 5)	Place of assembly		
	Bulk landscape supplies		
Pialligo Area 'a' (Figure 6)	Retail plant nursery		
Pialligo Area 'b' (Figure 6)	Produce market		
Pialligo Sections 23, 24, 25 &	NATE OF THE PARTY		
26 (Figure 3)	Mining Industry		
Symonston Area 'a' (Figure 7)	Cultural facility		
Symonston Area 'b' (Figure 7)	Mobile home park		
M	INIMUM ASSESSMENT T IMPACT Dication required and assess		
Development Development	modification required and assessi	Code	
Corrections facility	Non-Urbar	Tones Development Code	
·		<u> </u>	
		rit Track development where the ction 134 of the Planning and	
A development that would b identified as prohibited deve		onal Capital Plan but which is	
Development specified in Solisted as prohibited developr		Development Act 2007 and not	
	er Section 123 and Section 12 rohibited development in this	24 of the Planning and Development	

5. Any development not listed in this Table.

PROHIBITED DEVELOPMENT

A development application can not be made

Development listed below is prohibited development except where it is listed elsewhere in the Development Table.

Airport

Aquatic recreation facility

Boarding house

Bulk landscape supplies

Displace a graph of the state of the state

Business agency
Caretakers residence
Car park

Motel
Multi-unit housing
Offensive industry

Child care centre Office

Civic administration Overnight camping area

Club Pedestrian plaza Community theatre Place of assembly

Commercial accommodation unit Plant and equipment hire establishment

Craft workshop
Cultural facility
Produce market
Public agency

Drive-in cinema Public transport facility

Financial establishment Railway use

Freight transport facility Recyclable materials collection

Funeral parlour Recycling facility

General industry Religious associated use

Group or organized camp

Guest house

Relocatable unit
Restaurant

Habitable suite Sand and gravel extraction

Hazardous industry SHOP

Hazardous waste facility Stock/sale yard

Home business Store

Hospital Supportive housing
Hotel Tourist resort
Incineration facility Vehicle sales
Indoor entertainment facility Warehouse

Indoor recreation facility

Industrial trades

Waste transfer station
Zoological facility

Land fill site

Specific areas have developments that are prohibited in those areas. These areas and the additional developments are listed below

Site Identifier	Development
Jerrabomberra Blocks 2223, 2100, 2099, 2000 and 2101 (Figure 2)	Agriculture
	Animal care facility
	Animal husbandry
	Caravan park/camping ground
	Cemetery
	Community activity centre
	Corrections facility
	Educational establishment
	Farm tourism
	Health facility
	Land management facility
	Municipal depot
	Nature conservation area
	Outdoor recreation facility
	Place of worship

9.1 NUZ1 – Broadacre Zone Development Table
Effective: 29 April 2011

page 4

Scientific research establishment
Residential care accomodation
Tourist facility Transport depot
Veterinary hospital
Woodlot
Caravan park/camping ground
Cemetery Communications facility
•
Community activity centre
Corrections facility
Defence installation
Educational establishment
Emergency services facility
Health facility
Land management facility
MAJOR UTILITY INSTALLATION
Municipal depot
Place of worship
Residential care accommodation
Scientific research establishment
Supportive housing
Tourist facility
Transport depot
Woodlot
Animal care facility
Animal husbandry
Veterinary hospital
Animal care facility
Caravan park/camping ground
Cemetery
Communications facility
Community activity centre
Corrections facility
Defence installation
Emergency services facility
Health facility
Land management facility
MAJOR UTILITY INSTALLATION
Municipal depot
Place of worship
Residential care accommodation
Scientific research establishment
Supportive housing
Tourist facility
Transport depot
Veterinary hospital
Woodlot

OTHER CODES

PRECINCT CODES

Where a proposal is within an area covered by one of the following Precinct Codes, that Code applies in addition to any specified Development Code:

No Codes identified

GENERAL CODES		
The following General Codes may be called up by Development Codes as relevant considerations in assessing a Development Application:		
Access and Mobility	Parking and Vehicular Access	
Bicycle Parking	Planning for Bushfire Risk Mitigation	
Communications Facilities and Associated Infrastructure	Signs	
Community and Recreation Facilities Location	Water Sensitive Urban Design	
Crime Prevention Through Environmental Design	Water Use and Catchment	

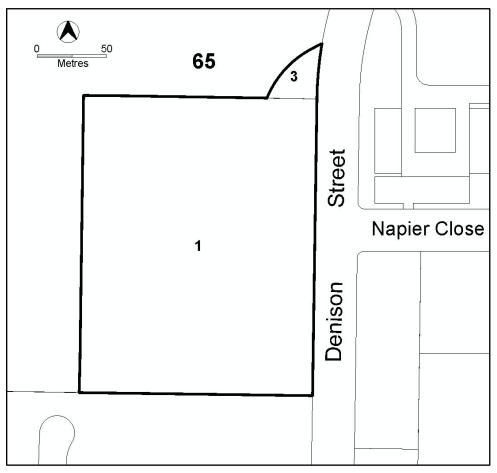


Figure 1 Australian Mint, Deakin

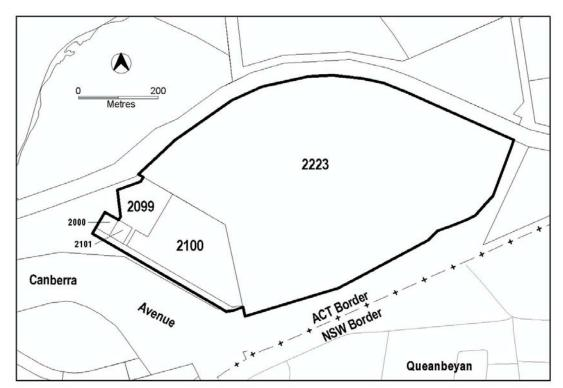
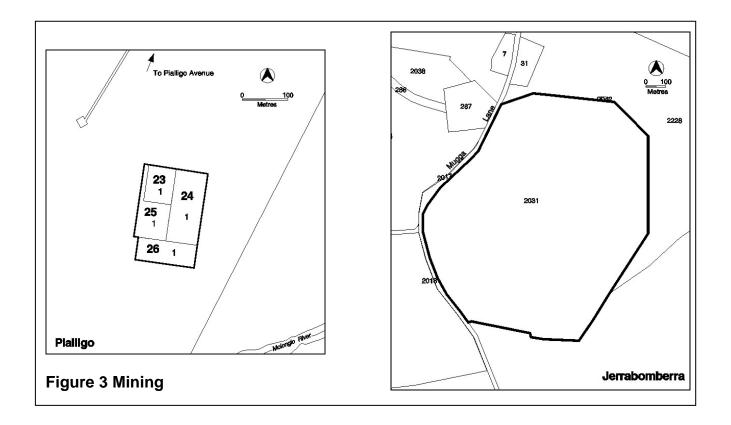


Figure 2 Harman Industrial Area, Jerrabomberra



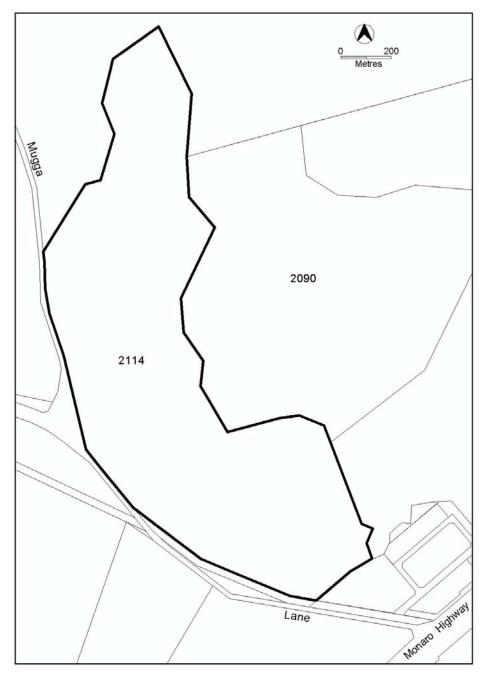


Figure 4 Mugga Lane Landfill, Jerrabomberra

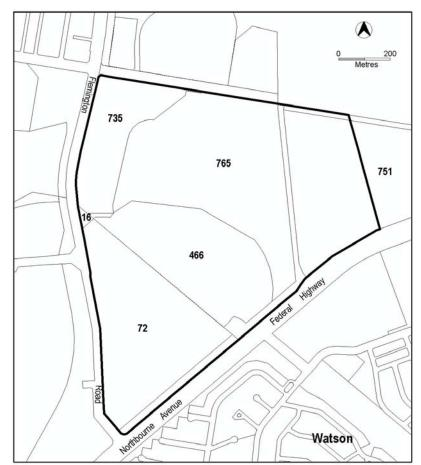
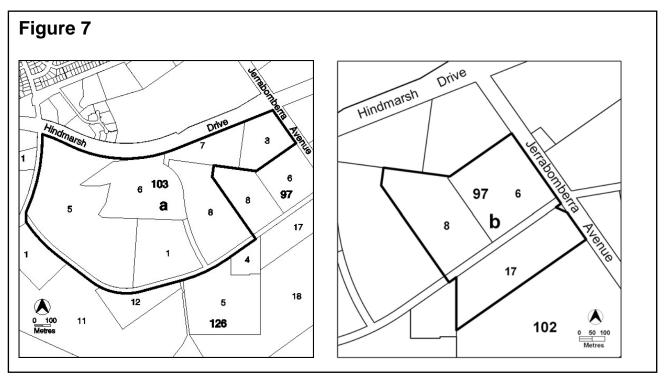


Figure 5 Lyneham and District of Gungahlin



Pialligo 'a'

Pialligo 'b'



Symonston 'a'

Symonston 'b'