

Parking and Vehicular Access General Code

Contents

1.	Intro	duction	1
	1.1	Purpose of the code	1
	1.2	Structure of the code	1
	1.3	Using the code	1
	1.4	Calculations of parking provision requirements	1
	1.5	Definitions	2
2.	Gene	eral Design and Vehicular Access Requirements	3
	2.1	Parking location	3
	2.2	Parking for people with disabilities	3
	2.2.1	Dimensions of parking spaces for people with disabilities	3
	2.2.2	Headroom	3
	2.2.3	Kerb ramps	3
	2.2.4	Percentages of parking spaces for people with disabilities – minimum parking provision rate (excluding residential zones)	
	2.3	Physical requirements	4
	2.3.1	Physical characteristics	5
	2.3.2	Vehicular access	8
	2.4	Parking for motorcycles and motor scooters	10
	2.5	Car parks and community safety	10
	2.6	Landscaping of car parks	12
	2.7	Small car spaces	14
	2.8	Tandem parking in multi unit residential apartment developments	14
	2.9	Impact and merit tracks- assessment of parking rates	14
3.	Park	ing and vehicular access	15
	3.1	Residential zones	15
	3.1.1	Objectives for residential zones	15
	3.1.2	Parking provision rates	15
	3.1.3	Calculation of parking provision requirements	16
	3.1.4	Locational requirements	16
	3.1.5	Schedules of parking provision rates for residential zones	17
	3.2	Commercial zones (excepting CZ5 mixed use zone and CZ6 leisure and accommodatio zone)	
	3.2.1	Objectives for parking and vehicular access in the commercial zones	19
	3.2.2	Parking provision rates	20
	3.2.3	Calculation of parking provision requirement	20
	3.2.4	Locational requirements	20
	3.2.5	Schedules of parking provision rates for commercial zones	21
	3.3	Commercial CZ5 mixed use zone	28
	3.3.1	Objectives for parking and vehicular access in the CZ5 mixed use zone	28
_	3.3.2	Parking provision rates	28

3.3.3	Calculation of parking provision requirement	28
3.3.4	Locational requirements	28
3.3.5	Schedule of parking provision rates for commercial mixed use zone	29
3.4	Commercial CZ6 leisure and accommodation zone	31
3.4.1	Objectives for leisure and accommodation zone	31
3.4.2	Parking provision rates	33
3.4.3	Calculation of parking provision requirements	33
3.4.4	Locational requirements	33
3.4.5	Schedules of parking provision rates for CZ6 leisure and accommodation zone	33
3.5	Industrial zones	35
3.5.1	Objectives for parking and access in the industrial zones	35
3.5.2	Parking provision rates	35
3.5.3	Calculation of parking provision requirements	35
3.5.4	Location requirements	35
3.5.5	Schedule of parking provision rates for industrial zones	36
3.6	Community facility zone	37
3.6.1	Objectives for community facility zone	38
3.6.2	Parking provision rates	38
3.6.3	Calculation of parking provision requirements	39
3.6.4	Locational requirements	39
3.6.5	Schedule of parking provision rates for community facility zone	39
3.7	Restricted access recreation zone	40
3.7.1	Objectives for parking and access in the restricted access recreation zone	40
3.7.2	Parking provision rates	41
3.7.3	Calculation of parking provision requirements	41
3.7.4	Locational requirements	41
3.7.5	Schedules of parking provision rates for restricted access recreation zone	42
3.8	Services zone	43
3.8.1	Objectives for services zone	43
3.8.2	Parking provision rates	43
3.8.3	Calculation of parking provision requirements	43
3.8.4	Locational requirements	44
3.8.5	Schedules of parking provision rates for services zone	44
3.9	Other zones	44
3.9.1	Objectives for all other zones	45
3.9.2	Parking provision rates	45
3.9.3	Calculation of parking provision requirements	45
3.9.4	Locational requirements	45
3.9.5	Schedules of parking provision rates for all other zones	45

1. Introduction

1.1 Purpose of the code

This document sets out the provision for vehicular access and parking in the ACT.

The code seeks to ensure that development achieves the relevant objectives of the Territory Plan and will be used by the Authority in the assessment of development applications involving development, redevelopment and lease variations. The code specifies vehicular access and parking requirements for development.

1.2 Structure of the code

The code is divided into three sections:

Section 1 is this introduction and advice on how to use the code;

Section 2 sets out the general requirements for the location and physical characteristics of parking and related vehicular access; and

Section 3 states the parking provision rates relating to each of the Territory Plan's zones. The relevant parking provision rates form the basis for determining the required amount of parking to be provided.

1.3 Using the code

The code adopts a performance based approach and section 3 sets out, for each of the zones, objectives relating to the provision of parking which development proposals are required to meet. The relevant schedule in section 3 defines the minimum parking provision requirements for permitted development for each of the zones.

The scale of parking provision required is derived from a set of criteria relating to safety, economic efficiency, accessibility, commercial viability and social and environmental objectives. The parking provision rates take account of factors such as the availability of public parking and the potential for shared parking with neighbouring developments, accessibility of the location to public transport, and relevant transport, economic, social and environmental policies, such as travel demand management measures.

The parking provision rates are based on a range of empirical evidence available to the Department of Territory and Municipal Services (TaMS), interstate codes and guidelines and international guidelines to set the most appropriate standards for a particular zone.

The parking provision rates in conjunction with the scale of development are used to calculate the parking requirement that, in normal circumstances, would be deemed to meet the relevant objectives.

Any specific requirements for the provision of parking and access in areas subject to the National Capital Plan or to other codes of the Territory Plan would take precedence over the requirements specified in this code.

Parking generated by a development is generally required to be accommodated on site or in a location consistent with the criteria in section 2.

In cases where the physical constraints of a site make on-site provision impracticable, or the Territory may consider it undesirable for efficiency, traffic operation, pedestrian amenity or other reasons for the specified parking to be provided totally on-site, special arrangements may be negotiated or requirements may be waived at the discretion of the Territory. In such situations the ability to consolidate parking in publicly accessible off-site locations provides a superior outcome. Costs can be reduced by eliminating the need for costly on-site basement car parking, and greater efficiency can be achieved through the increased potential for shared and complementary use.

1.4 Calculations of parking provision requirements

Total parking requirements are calculated by multiplying the relevant parking provision rates by the scale of the development, ie the gross floor area of the development in most cases. In some cases, the multiplier may be the number of practitioners, or some other unit.

However the performance approach adopted in these codes provides the flexibility to enable a proposal to be supported where the proponent can demonstrate to the satisfaction of the Territory that the objectives can be met either by provision of a lesser on-site rate or by utilising spare capacity in publicly available on-street or off-site parking. This process is summarised in Table 1 below.

The utilisation of spare capacity in on-street or off-site parking areas is at the discretion of the Authority, having regard to, *inter alia*, the potential demand which may be generated by a particular proposal as well as the potential for nearby lessees to seek to expand their activities and lay claim to a proportion of the available capacity in publicly available on-street and off-street car parking areas.

Table 1 Calculations of parking provision requirements

1. Determine the relevant development and zone under the Territory Plan.

2. Identify the parking location and access requirements relevant to the proposal (see section 2).

3. Identify parking provision rates for the proposal (see schedules in section 3 for the relevant zone).

Calculate the number of on-site parking spaces which would be deemed to meet the relevant parking and access objectives for the area (see section 3) as follows:

Parking requirement = parking provision rate X scale of development

5. Identify any on-site and other parking and access requirements necessary for approval of the development.

Note: A parking provision less than the calculated parking requirement may be considered, if it can be demonstrated that the objectives for the provision of parking in that area can still be met.

1.5 Definitions

Long stay parking means parking provision for generally longer than 4 (four) hours duration.

Short stay parking means parking provision for generally up to 4 (four) hours duration.

2. General Design and Vehicular Access Requirements

2.1 Parking location

Circumstances relating to the scale and location of a development, the traffic situation in the vicinity of the site, the practicality and desirability of consolidated parking and the achievement of transport policy objectives may dictate whether the required parking will only be permitted either on-site or offsite, or whether either location would be satisfactory.

In certain cases, the needs of specific users of a development should be carefully considered in the design of parking facilities and access points.

The locational requirements of parking for long-stay, short-stay and operational parking for certain development in each of the Zones are set out in Section 3, as relevant.

2.2 Parking for people with disabilities

Vehicular parking for people with disabilities must be provided in accordance with Australian Standard AS/NZS 2890.6:2009 Parking Facilities – Part 6: Off-street parking for people with disabilities.

Parking spaces for people with disabilities need to be much wider and longer than other parking spaces in car parks. The extra space is needed because of advances in technology for vehicle mounted equipment for loading and unloading wheelchairs. Vehicles equipped with ramps or platform hoists either at the side or rear of the vehicle allow for wheelchair-bound passengers or drivers to enter or leave the vehicle in the wheelchair.

2.2.1 Dimensions of parking spaces for people with disabilities

The dimensions for parking spaces for people with disabilities are set out in section 2.2 and figures 2.1 to 2.7 in *Australian Standard AS/NZS 2890.6:2009 Parking Facilities – Part 6: Off-street parking for people with disabilities.*

2.2.2 Headroom

In relation to safe access and egress for vehicles of people with disabilities, the path of vehicular travel from the car park entrance to all parking spaces for people with disabilities and from those spaces to the car park exit shall have a minimum headroom of 2,200mm.

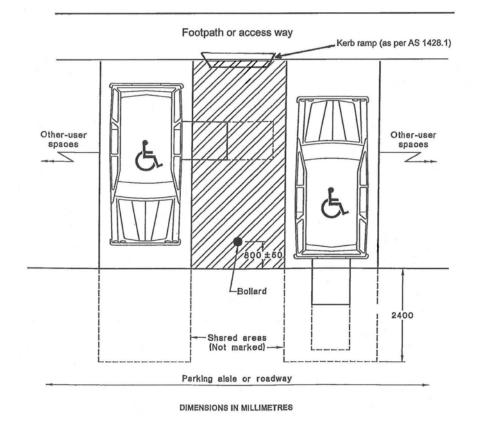
The headroom above each parking space provided for people with disabilities and the adjacent shared area, measured from the level of the parking space, shall be a minimum of 2,500mm. (The method of measuring headroom is given in section 5.3 in AS2890.1 noting particularly the requirements in section 5.3.2 – vertical clearance above disabled user spaces.)

2.2.3 Kerb ramps

Notwithstanding the provisions of section 2.5 of *Australian Standard AS/NZS 2890.6:2009 Parking Facilities – Part 6: Off-street parking for people with disabilities* in relation to the position of kerb ramps, kerb ramps shall be placed in the middle of the shared area where the parking spaces are located within a surface or multi-level, off-street car park, or at either end of the parking space in the case of on-street parking spaces.

Where the front or rear of a parking space for people with disabilities abuts a kerb which forms the edge of a footpath or access way providing assess to or egress from or within the car park, kerb ramps shall be provided from the parking spaces or shared areas to the access way or footpath (Figure 2.1).

Figure 2.1 Indicative kerb ramp position for 90 degree parking spaces for people with disabilities in cases where the parking space(s) abut a footpath or access way



- Note 1: Drawing modified from Figure 2.3 in Australian Standard AS/NZS 2890.6:2009
- Note 2: Kerb ramps are to be provided in accordance with AS 1428.1.
- Note 3: For full dimensions of parking spaces for people with disabilities and the associated shared areas, please refer to Figures 2.1 to 2.3 in AS/NZS 2890.6:2009. For kerb ramp dimensions, refer to AS 1428.1

2.2.4 Percentages of parking spaces for people with disabilities – minimum parking provision rate (excluding residential zones)

Notwithstanding any provision in the Building Code of Australia or in AS2890, parking spaces for people with disabilities are to comprise a minimum of 3% (rounded up to the nearest whole number) of the total number of parking spaces required in accordance with this code with a higher provision rate required for carparks serving health facilities and other facilities which provide services for aged persons and people with disabilities.

This requirement does not apply to the parking provided for residents in residential developments in any zone (as these are subject to adaptable housing requirements) but it does apply to visitor parking provided for such residential developments.

2.3 Physical requirements

The following matters concerning the physical quality of parking and vehicular access must be considered and applied to all areas and for all uses.

2.3.1 Physical characteristics

The physical characteristics of a car park must meet the following requirements:

a) Parking layout

 The layout of the car park should meet the requirements of AS 2890.1:2004, the Australian Standard for Parking Facilities, Part 1: Off-street Car Parking. Table 2 and Figures 2.2 and 2.3, extracts from the Australian Standard, are included for information purposes. Full reference must be given to the Australian Standard.

User class	Required door opening	Required aisle width	Examples of uses (Note 1)
1	Front door, first stop	Minimum for single manoeuvre entry and exit	Employee and commuter parking (generally, all-day parking)
1A	Front door, first stop	Three-point turn entry and exit into 90° parking spaces only, otherwise as for User Class 1	Residential, domestic and employee parking
2	Full opening, all doors	Minimum for single manoeuvre entry and exit	Long-term city and town centre parking, sports facilities, entertainment centres, hotels, motels, airport visitors (generally medium-term parking)
3	Full opening, all doors	Minimum for single manoeuvre entry and exit	Short-term city and town centre parking, parking stations, hospital and medical centres
3A	Full opening, all doors	Additional allowance above minimum single manoeuvre width to facilitate entry and exit	Short term, high turnover parking at shopping centres
4	Size requirements are specified in AS/NZS 2890.6 (Note 2)		Parking for people with disabilities

 Table 2
 Classification of off-street car parking facilities

(Source: Table 1.1 AS/NZS 2890.1:2004)

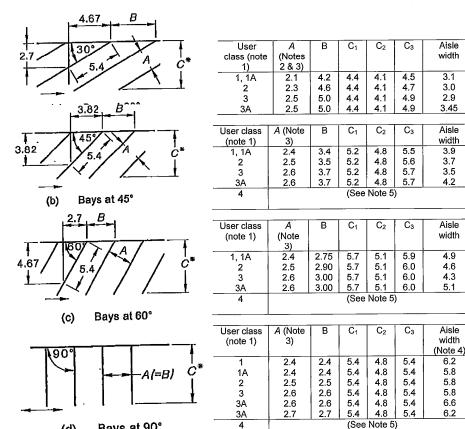
NOTES:

Except for the requirements specified in Clause 1.4 relating to User Classes 1A and 4, the examples of uses are intended to be flexible and allow for progressive improvement of both in the ease of manoeuvring into and out of parking spaces, and in leaving and re-entering the vehicle as one progresses up the user class scale from 1 to 3A. The modelling of vehicle manoeuvring into Class 1A spaces shows however, that many drivers may have difficulty driving into and out of such spaces, especially those with vehicles larger than the B85 vehicle. Furthermore, they may have difficulty entering and leaving the vehicle in the narrower spaces. Safety issues associated with delays and congestion caused by manoeuvres into and out of Class 1A spaces in large parking areas should also be taken into account. See also Appendix B, Paragraph B4.8.

2

In preparation, see footnote to Clause 1.2.

Figure 2.2: Layouts for angle parking spaces (Source: Figure 2 4 Layouts for angle parking spaces - AS/NZS 2890.1:2004)



Bays at 90° . (d)

DIMENSIONS IN METRES

* Dimension C is selected as follows (see Note 6):

C1—where parking is to a wall or high kerb not allowing any overhang. C2—where parking is to a low kerb which allows 600 mm overhang in accordance with Clause 2.4.1(a)(I).

C3--where parking is to a low ker where allows out introversing in accordance with Grause 2.-...(a)(). C3--where parking is controlled by wheelstops installed at right angles to the direction of parking, or where the ends of the parking spaces form a sawtooth pattern, e.g. as shown in the upper half of Figure 2.4(b).

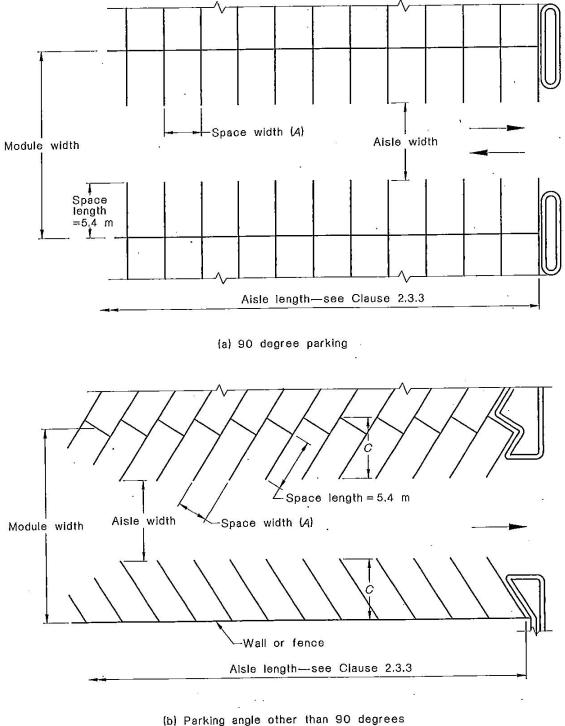
Notes:

- User class is defined in Table 1.1. The two Class 3A options given for 90 degree parking are 1 alternatives of equal standing.
- 30 degree parking spaces can be made narrower than spaces at other angles because of the 2 reduced chance of open doors hitting adjacent vehicles.
- The design envelope around each parking space, to be kept clear of obstructions, is shown in 3 Figure 5.2
- Dimensions for 90 degree parking aisles are for two-way aisles. These dimensions are required to be observed even though one-way movement along aisles is imposed for other purposes, see 4 Clause 2.3.2(a).
- Space dimensions for User Class 4 spaces (for people with disabilities) are specified in AS/NZS 5 2890.6*
- 6 The values for dimension C have been calculated as follows:

 $C_1 = 5.4 \sin \theta + 1.9 \cos \theta$ $C_2 = C_1 - 0.6 \sin \theta$

 $C_3 = C_1 + (A - 1.9) \cos \theta$

- where
 - θ = parking angle A = space width, in metres



(b) Parking angle other than 90 degrees
 Dimensions A and C are as shown in Figure 2.2
 NOTE: See also Clause 4.4.1 regarding marking of spaces.

b) Traffic controls

 Traffic control measures employed in the car park or in the access to the development and its parking areas should meet current ACT traffic policy, prepared by the Department of Territory and Municipal Services.

c) Hydraulics

 The design of any hydraulic works associated with car parking should be in accordance with the conditions set out in ACTEW Corporation Water and Sewerage Standards (WSSS) July 2000 as amended and the Design Standards for Urban Infrastructure (Edition 1 Revision 0).

d) Landscaping

i) The design of all landscaping works is required to be to the satisfaction of Territory and Municipal Services.

e) Surface treatment

 The surface of all car parks should be hard paved with materials such as bitumen or brick pavers, although in exceptional circumstances the use of paving materials such as gravel may be allowed, especially for temporary car parks.

f) Other requirements

i) Other Territory policy documents may contain special requirements which must be complied with. Although a comprehensive list is not included here, consideration should be given to a wide range of requirements including safety, lighting and access. It is the responsibility of the developer to ensure that all these matters are considered and the appropriate conditions met.

2.3.2 Vehicular access

Access to a car park must meet the following requirements, as applicable:

a) Engineering and other design guidelines

The criteria relating to the layout of access facilities are governed by engineering and other design manuals which apply to works in the Territory. The main requirements are covered in:

- i) Design Standard 10 Parking Areas (Department of Territory and Municipal Services) AS 2890.1:2004, the Australian Standard for Parking Facilities, Part 1: Off-street Car Parking
- ii) AS 2890.2:2002, the Australian Standard for Off-street Parking, Part 2 : Commercial Vehicle Facilities
- iii) Guides to Traffic Engineering Practice, National Association of Australian State Road Authorities (current issues)
- iv) For landscaping refer to 2.1.3 d) above.

b) Access point

Frontage access to highways and arterial roads shall not generally be permitted. Major developments may be considered for direct access to these classes of roads where it can be demonstrated that the efficiency and safety of the road system will not be adversely affected.

Access to other classes of roads will normally be permitted although planning controls which prohibit access may be appropriate where traffic volumes are high or visibility is restricted.

Except for single unit or dual occupancy residential blocks, ingress and egress to and from the site is to be in a forward direction for all vehicles having a regular requirement to enter the site. In the case of home businesses, this requirement would only apply where there are four or more car parking spaces on the site.

c) Sight distance

Sight distance for property access should comply with AUSTROADS intersection sight distance standards except for single dwelling or dual occupancy blocks where sight distances are specified in Department of Territory and Municipal Services guidelines.

d) Driveway location

Only one driveway per property is desirable in order to maximise on street parking supply. However, additional access points will be considered for larger scale developments. Where the property has more than one road frontage, it may be desirable to have one access to each street to split traffic loads.

Location of access points directly opposite the terminating road of a T-junction should be avoided.

Corner blocks in residential areas should have the driveway at the maximum practicable distance from the corner, and preferably on the minor road.

Driveways to corner blocks to other land uses should follow the above principle. However, if two access points are warranted, the minimum distance from the tangent point of the kerb return at the intersection to the closest edge of the driveway shall be as specified below, noting that queue length or weaving length difficulties may require greater distances.

Situation	Minimum separation (metres)
Downstream of left turn (non-arterial road)	8
Downstream of free left turn:	
- high entry angle	20
 low entry angle (no acceleration lane) 	30
 low entry angle (with acceleration lane) 	100
Upstream of left turn (non-arterial road)	8
Upstream of traffic signals or possible future signals (non-arterial road)	25
Upstream of traffic signals (arterial road)	100

e) Emergency vehicles access

Design of emergency vehicle access is to meet ACT requirements to enable ease and speed of safe access.

f) Loading facilities

It is important to cater for the needs of commercial vehicles. Although the quantitative requirements for loading facilities for commercial vehicles are not covered in this code, the provision of (un)loading facilities needs to be considered.

Reference should be made to the Australian Standard for Off-street Parking, Part 2 : Commercial Vehicle Facilities AS 2890.2:2002.

ACT NoWaste, Department of Territory and Municipal Services may need to be consulted for the location and design of facilities for waste receptacles.

g) Service stations

Particular access conditions apply to service stations:

- i) where the site is adjacent to a major road at an intersection with a lesser road, access shall be from the lesser road only, or
- ii) where the site is adjacent to a major road with a service road, access shall be from the service road and/or a lesser side road, or
- iii) where the site is adjacent to a road which is not judged to be a major road, direct access will be permitted.

h) Restaurants with drive through facilities

The queuing space for drive through facilities should be accommodated entirely on-site. The driveway must provide for a minimum queue length of 10 cars from the pick up point, including a minimum length of 4 cars from the ordering point.

The calculated on-site parking provision requirement may be reduced by two spaces for every three spaces provided for in queuing space.

2.4 Parking for motorcycles and motor scooters

The provision of parking for motorcycles needs to be considered. Three dedicated spaces per 100 car parking spaces are required, with a minimum provision of one space for carparks with a minimum of 30 car parking spaces. These spaces are to be provided in addition to the number of car parking spaces required under this code. Location considerations for motorcycle parking, particularly for long stay parking (such as work place parking) are:

- a) provision of lighting and good surveillance from other users of the space
- b) provision for a security chain to be attached to a substantial fixed object
- c) wherever possible that a wall or a fence be located on at least one side of each space

Provision of motorcycle parking spaces should comply with AS 2890 (both part 1 - Off-street and part 5 - On-street).

2.5 Car parks and community safety

Car parks are often a problem from a community safety perspective. They are regularly used by drivers who travel alone at night, making them potential targets for attack. Existing car parks often require modification to improve safety, particularly in terms of lighting and landscaping. The planning and design of new car parks should take into account principles of natural surveillance and sightlines, as well as direct access by pedestrian paths to destinations.

While different approaches are required for exterior and interior car parks, lighting is a key factor in determining how safe people will feel. This can be achieved by other measures than simply lighting fixtures. Lighter colours on ceilings can increase levels of illumination, for example. While different approaches are needed for buildings and open car parks, some of the general principles relating to sightlines, lighting and access control can increase safety levels.

A critical consideration is how the design of the car park is experienced from the pedestrian's perspective. For example, it is important that lighting enables a person to clearly identify vehicles, objects and approaching people and permit colour rendition.

A significant body of new research and standards has been developed for car park lighting. In particular *AS1680 Interior Lighting* addresses these issues. Because of the complex and highly specific requirements for lighting car parks within buildings, the following section focuses primarily on exterior or outdoor car parks. Wherever parking spaces are reserved for people with disabilities, higher levels of illumination should be specified, generally more than twice the minimum average illuminance.

Safety Issues

To maximise community safety in car parks the following design issues should be considered.

Lighting

- a) For exterior car parks with low night-time activity, provide a minimum average illuminance of 10 lux and a minimum illuminance of at least 4 lux, which is double the recommended levels in AS 158.1 Road Lighting, the SAA Public Lighting Codes (for requirements for indoor car parks, see AS1680.2).
- b) For exterior car parks with high night-time activity, provide a minimum average illuminance of 20 lux and a minimum illuminance of 10 lux, which significantly exceeds AS 1158.1 Road Lighting, the SAA Public Lighting Codes.
- c) For underground and multi-storey car parks lighting throughout the car parks must conform to AS 2890.1 and AS 1680.2 as a minimum standard.

- d) Ensure that lighting is vandal-resistant and has a wide beam of illumination which reaches to the next light.
- e) Provide minimum average illuminance of 50 lux for parking spaces in outdoor car parks for people with disabilities.
- f) For car parks used at night, ensure that lighting is such that a person can see the inside of a car's back seat before entering the car.
- g) Provide consistent lighting that does not create shadows and ensure that lighting levels are as high over parking bays as in the rest of the car park.
- h) Pay particular attention to lighting levels near exit points and pedestrian access points to reduce theft from vehicles (see AS1680 Interior Lighting, pp. 11-17.)
- i) Ensure that entries and exits to the car park are well lit.
- j) Provide lighting that illuminates both parking bays and circulation routes.
- k) Use white paint on walls and ceilings (over parking bays as well as lanes), to maximise light distribution.
- I) Design lighting so that it can be on at all hours after dark while the car park is accessible or operated on a sensor system.

Sightlines

- a) Maximise sightlines within car parks through the removal of any dense bush or tree landscaping, solid fences or signage or unnecessary structures which block views.
- b) In enclosed car parks, ensure that support pillars are as few and as slim as possible to minimise their use as hiding places. As a rule, rounded pillars are preferable to square ones. Also, if sheer walls are necessary, port-holed windows can be provided to allow sightlines through them.
- c) Where possible, provide direct access at each level of the car park to the building it serves.
- d) To maximise visibility, ensure that lift enclaves in enclosed car parks are not enclosed by concrete, but are surrounded by window glazing. Robax glass can be used in fire exit doors to facilitate supervision and natural surveillance.
- e) Arrange parking spaces in straight rows to provide sightlines.
- f) Design stairwells which are on the car park perimeter to be open or optically permeable to facilitate natural surveillance from external public areas. Use wire glass panels on stairwell doors.
- g) Use convex security mirrors in stairwells corners and corridors.

Informal surveillance

- a) Encourage informal surveillance of multi-storey or interior car parks through placement of windows of new buildings to overlook the car park and locate new car parks where they can be overlooked by shops, offices or housing.
- b) Design exterior surface car parks to be overlooked from the street and occupied buildings.

Signage

- a) Provide signs in large car parks so people can easily locate their cars. Signage which outlines security measures in place will also act as a deterrent.
- b) Provide exit and direction signs which are clearly visible from within the car park.
- c) Provide signage to encourage people to lock their cars and conceal or remove any valuables.

Design

- a) Clearly identify pedestrian routes within car parks.
- b) Attempt to integrate as much complementary activity as possible near car parks. Where possible, integrate car parking with other site uses to prevent isolation.
- c) Avoid large expanses of car parking where possible. Large car parks should be divided into sections or groups of cars, each visually distinguishable from the other (by different paving, landscaping, street furniture, etc.) to help people locate their cars quickly.

d) Where possible, these sections should be able to be opened and closed separately, thus enhancing supervision capacity and minimising opportunities for crime.

Car park size

a) Car park design should be kept to as small a size as possible. More than about 75 cars in one lot make it difficult to see and travel safely to exits. If the lot design calls for larger lots, separate the lot into segments of about 75 cars, or smaller ones, with separate entrances.

Landscaping

a) Use landscaping of a type and size which provides the widest possible view from the street of pedestrian entry/exit areas.

Access

- a) Ensure that access to the liftwell, stairwell and directions to these points are clearly visible from every car parking space.
- b) Ensure that paths to and from car parks have appropriate landscaping, lighting, signage, sightlines, etc.
- c) Use vehicle-control measures, such as boom gates, to reduce opportunities for vehicle theft. These are much more effective if exits are supervised.
- d) Employ pedestrian-control measures, such as ensuring pedestrians pass through regulated entry and exit points. If these are supervised they will reduce opportunities for theft from motor vehicles. Fire exits which can be accessed from street level increase risk considerably. Limit the number of unauthorized entry/exit points into the car park.
- e) Locate entry and exit points at ground level to maximise opportunities for natural surveillance from active uses at ground level, such as shops or cafes, as well as from a car park operator.

Safe pedestrian routes

a) Consider marking 'safe routes' for pedestrians as a walkway system throughout the facility. These can incorporate cues such as floor markings. Ceiling lights can similarly be used (by changing colour, appearance, spacing or lux levels) to create overhead route cues. Pedestrian controls such as bollards/chains, low planting, signage etc can be used to define the limits of the safe route. Safe routes help to make illegitimate users of space (car thieves, muggers etc.) stand out.

Escort Service

a) Employers should consider providing escort services for car parks which serve office buildings where staff regularly work late or where customers are likely to use them late at night. In some cases, designated parking spots for women employees have been placed near entrances or access routes to buildings to limit the distance women have to walk to their cars at night after work.

Facilities

- a) Locate facilities such as telephones and bicycle storage in the most prominent and visible areas possible.
- b) If seating is installed, locate it to reduce opportunities for loitering. Seating should not be located near toilets, but rather in highly visible locations near pedestrian entry and exit points.

Management

a) Arrange regular patrols of car parks by security personnel.

Maintenance

a) Replace broken lights on a regular basis.

2.6 Landscaping of car parks

General requirements

Car park areas should be attractive, pleasant spaces in their own right. Large, unbroken expanses of paving are aesthetically unacceptable. Maximum use should be made of vegetation within the car park areas to soften the visual impact. It is desirable that around 15% of surface car park sites be permanently landscaped with shade trees, shrubs and groundcovers.

Trees are particularly important within the overall landscape of urban areas. Car owners generally prefer to park in the shade and trees can provide summer shade. Some surface car parking spaces will be lost with tree planting.

Design and Use

The prime function of car parking, ease of access and pedestrian movement should be carefully considered in the design of car parks. The following points require specific attention:

- a) The movement routes of pedestrians accessing a car park need to be carefully thought about and incorporated in the final design layout. Pedestrian movement routes should be on all weather surfaces such as brick or concrete pavers, stabilised granite gravel or concrete. The pedestrian routes should be clearly identified in the car park.
- b) The design of the car park should minimise vehicle/pedestrian conflict within the car park and at entry points.
- c) The layout of the car park should enable owners to locate their cars easily.
- d) The location of trees in relation to car park lighting so that fully grown trees will not obscure lighting.

Establishment

Landscape proposals are to include all works necessary to ensure the protection of vegetation for up to 4 years where the risk of damage is high.

Safety

Car parks can be a problem from a community safety perspective. A range of design issues require careful consideration to maximise user safety. Specific design advice is set out in this code (See section 2.5 above - Car parks and community safety)

Planting

Trees often perform poorly when planted in areas with hard surfaces, suffering stress from lack of water and air. When trees do grow well there is often a conflict due to roots damaging the surface.

The following points should be considered when selecting species.

- a) Plants should be selected that have vigorous growth, longevity, minimal maintenance and ample shade.
- b) No trees are to be planted within 2 metres of underground services or 1 metre of footpaths and kerbs, unless root barriers are provided
- c) Trees or shrubs should not be planted where cars overhang, unless wheel stops are installed. The normal car overhang allowance is 1 metre.
- d) Plants with thorns and berries are generally not suitable for car parks and should not be used.
- e) Shrubs and trees should be selected that require minimal pruning at maturity.
- f) Trees that drop nuisance litter such as fruit, bark and sap are not suitable for car parks.
- g) Trees need air and water in the root zone. An area of porous paving should be provided for at least one metre on all sides of trees.

Drainage

- a) Surface water run-off from paved areas (except paths) should not drain directly on to trees and shrubs.
- b) Subsoil drainage should be provided for all trees and shrubs.

Maintenance

- a) Car parks should be designed to achieve minimum maintenance.
- b) Mowable grass areas should not be steeper than 1 in 4.
- c) Granite gravel should not be used in the vicinity of building entrances or on slopes greater than 1 in 30.
- d) Dry grass areas adjacent to the car park should be protected from vehicles.

2.7 Small car spaces

Up to 10% of parking spaces may be provided for small cars in any development. For residential apartment development up to 10% of parking spaces may be for small cars provided that at least one (1) parking space per apartment must meet the minimum dimensions set out in Section 2.3.1 of this code.

2.8 Tandem parking in multi unit residential apartment developments

Where there are dwellings with two (2) or more bedrooms in an apartment development, tandem parking spaces may be permitted where all of the following are met:

- a) two (2) parking spaces have been allocated per two (2) or more bedroom apartments
- b) the proportion of tandem parking spaces does not exceed 50% of the number of dwellings with two (2) or more bedrooms.

If the proportion of tandem parking spaces exceeds 50% of the number of dwellings with two (2) or more bedrooms, it is subject to an individual assessment and is referred to the Transport Planning and Strategy Section in the Environment and Sustainable Development Directorate for advice.

Tandem parking will only be permitted where it can be clearly demonstrated that vehicles so parked are directly associated to a single apartment and that such vehicles do not restrict or impede the parking, manoeuvring or access of other vehicles.

This restriction does not apply to attached house, dual occupancy housing and triple occupancy housing developments.

2.9 Impact and merit tracks– assessment of parking rates

Where a particular use is not listed as merit assessable or prohibited in the development table of the relevant zone but is subject to the impact track, then the car parking provision is subject to individual assessment and referred to the Department of Territory and Municipal Services for advice.

For merit assessable uses where parking provision is subject to individual assessment, these are to be referred to the Department of Territory and Municipal Services for advice.

3. Parking and vehicular access

3.1 Residential zones

The provision for parking in residential areas must be considered in conjunction with the requirements specified in the residential zones development codes. Any specific requirements for the provision of parking and access in areas subject to a precinct code take precedence over the provision rates specified in schedule 1 of this code.

3.1.1 Objectives for residential zones

The objectives for the provision of parking and vehicular access in residential areas are to ensure:

a) Amenity

- the amenity of neighbouring residential areas and streetscapes is not unacceptably affected by the provision of parking and access for residential uses generally and for non-residential uses in particular
- ii) meeting the design and siting requirements for provision of vehicle parking and access as set out in residential zones development codes

b) Safety

- i) no traffic hazards are created by the provision of access and parking facilities for a development, especially multi-unit developments
- ii) the safety of all users, especially pedestrians and cyclists, is considered
- iii) the creation of community surveillance of car parking areas by people using neighbouring areas

c) Efficiency

- i) parking generated by a development does not unacceptably affect the safe and efficient functioning of traffic and access to neighbouring areas
- ii) adequate supply of parking for the level of demand generated by the development

d) Access

- i) safe and efficient access for all users, with the needs of residents and visitors being catered for by the onsite provision of adequate parking
- e) Catering for community based residential uses (such as retirement village, residential care accommodation, special dwelling)
 - adequate parking and access is provided on-site for community residential uses for the residents, visitors, workers and carers and for operational and commercial vehicles servicing the facilities
 - ii) parking provided on-site is consistent with the likely demand generated by the residents of the community residential uses, particularly the residents of special dwellings
 - iii) adequate access for emergency vehicles is provided for health and aged care facilities

f) Non-residential uses

i) the amenity of surrounding residential areas and character of the streetscape will not be adversely affected by the provision of parking and access to home businesses and non-residential uses.

3.1.2 Parking provision rates

The parking provision rates for development in the residential zones are specified in schedule 3.1.5 below.

3.1.3 Calculation of parking provision requirements

The number of parking spaces required for a particular development is determined by multiplying the scale of the development by the appropriate parking provision rate.

3.1.4 Locational requirements

The following are specific requirements for the location of long stay, short stay and operational parking (ie vehicles uses directly as part of the operation within the development, eg fleet cars)

	Development	Long Stay Parking	Short Stay/ Visitor Parking	Operational Parking
(i)	Residential use	On-site	On-site or within 100 metres	On-site
(ii)	Child care	On-site or adjacent	On-site or within 100 metres	On-site
(iii)	Residential care accommodation, special dwelling	On-site	On-site or within 100 metres	On-site
(iv)	All other uses excluding those listed in (i), (ii) and (iii) above	On-site or within 200 metres	On-site or within 100 metres	On-site

3.1.5 Schedules of parking provision rates for residential zones

The parking provision rates for the provision of parking in the residential zones areas are set out in the schedule below.

Development	Parking provision rates for residential zones
Apartment	One (1) parking space per single bedroom dwelling;
	and
	A minimum average provision of 1.5 spaces per two bedroom dwelling, provided that each two bedroom dwelling is allocated a minimum of one (1) parking space and each two (2) bedroom dwelling is allocated no more than two (2) parking spaces;
	or
	Two (2) parking spaces per two bedroom dwelling;
	and
	Two (2) parking spaces for each dwelling with three or more bedrooms;
	plus
	One (1) visitor space per four (4) dwellings or part thereof where a complex comprises four (4) or more dwellings
Attached house	One (1) parking space per single bedroom dwelling;
	and
	A minimum average provision of 1.5 spaces per two bedroom dwelling, provided that each two bedroom dwelling is allocated a minimum of one (1) parking space and each two (2) bedroom dwelling is allocated no more than two (2) parking spaces;
	or
	Two (2) parking spaces per two bedroom dwelling;
	and
	Two (2) parking spaces for each dwelling with three or more bedrooms;
	plus
	One (1) visitor space per four (4) dwellings or part thereof where a complex comprises four (4) or more dwellings
Boarding house	0.5 spaces/employee
	plus
	0.5 spaces/bedroom
Child care centre	1 space/centre plus 2 spaces per 15 child care places for employee parking
	plus
	visitor parking as follows:
	2 spaces : < 30 child care spaces
	3 spaces : 30-59 child care spaces
	4 spaces : 60-90 child care spaces
	plus
	1 pick-up/set-down bay per 10 child care places
Community activity centre	4 spaces/100m ² gross floor area (GFA)

Schedule 1 - Residential zones

Development	Parking Provision Rates for Residential Zone				
Detached house	As per above, except that, for two (2) bedroom dwellings only, a minimum average provision of 1.5 spaces per dwelling, provided that each two (2) bedroom dwelling is to be allocated a minimum of one				
	(1) parking space and no two (2) bedroom dwelling is to be allocated				
	(2) more than two (2) parking spaces;				
	plus				
	One (1) visitor space per four (4) dwellings or part thereof where a complex comprises four (4) or more dwellings				
	Note: if there is only one (1) detached two (2) bedroomed dwelling in a development, then two (2) parking spaces are required				
Guest house	0.5 spaces/employee				
	plus				
	1 space/guestroom				
Health facility	4 spaces/practitioner				
Home business	Subject to individual assessment				
Parkland	Subject to individual assessment				
Residential care	0.25 spaces/bed or accommodation unit for visitor parking				
accommodation	plus				
	1 space/staff residential unit				
	plus				
	1 space/non-resident peak shift employee				
Retirement village	1 space/self-care unit				
	plus				
	0.5 spaces/hostel or nursing home unit or bed				
	plus				
	1 space/staff residential unit				
	plus				
	0.5 spaces/non-resident peak shift employee				
	Note: above rates for retirement village include visitor car parking requirements				
Special dwelling	1 space per resident employee				
	plus				
	1 space per peak shift non-resident employee				
	plus				
	1 space per operational vehicle				
	plus				
	1 visitor space				
Note					

'Spaces' refer to 'car parking spaces' unless otherwise stated.

3.2 Commercial zones (excepting CZ5 mixed use zone and CZ6 leisure and accommodation zone)

3.2.1 Objectives for parking and vehicular access in the commercial zones

The size and role of the various commercial centres are such that public transport accessibility and opportunities for shared and consolidated parking differ significantly. In the city and the town centres, for example, the multiplicity of land use activities (and thus higher proportion of multi-purpose trips), coupled with greater transit access and services, permit a lower rate of provision for long-stay commuter parking than in group centres and local centres or corridor sites.

The scale and range of activities in the major centres is such that non-concurrence of peak demands for all activities means that there is significant potential for reducing provision through shared and consolidated parking.

The objectives for the provision of parking and vehicular access in commercial zones are to ensure:

a) Amenity

- i) no regular overspill of parking occurs in neighbouring residential areas which detracts from the amenity of these areas
- ii) the provision of parking does not detract from creating vibrant, interesting and lively centres

b) Safety

- i) no traffic hazards are created by the provision of access and parking facilities for a development
- ii) the safety of all users, especially pedestrians and cyclists, is considered
- iii) the creation of community surveillance of car parking areas by people using neighbouring areas
- c) Efficiency
 - i) the efficient use of existing and future public parking provision by the consideration of sharing of facilities, wherever possible
 - ii) the effectiveness of travel demand management measures to reduce the overall demand for long stay, commuter parking of private vehicles in the city and town centres
 - iii) commercial vehicles delivering or collecting goods are accommodated
- d) Access
 - safe and efficient access to commercial centres by all users of the centre, including business, workers, residents, shoppers and visitors as well as by operational and commercial vehicles

e) Equity

i) the maintenance of an adequate supply of public parking for the level of development and activity approved in a centre

f) Commercial viability

i) the commercial viability of a centre is not adversely affected by the inappropriate provision of parking

g) Non-commercial use

i) the successful operation of non-commercial uses in centres, especially community uses which will require adequate set-down and pick-up facilities

3.2.2 Parking provision rates

The parking provision rates for development in the commercial zones are specified in schedule 3.2.5 below, except for the special condition for the City Centre CZ3 zone, as follows:

Special condition for city centre CZ3 zone.

For mixed use developments of greater than 1000m² GFA where the lease permits a mixture of two or more of the following land uses and two or more of the following are to be developed on the site, the maximum rate applicable shall be 3 spaces per 100m² GFA:

Bulky goods retailing, business agency, craft workshop, community activity centre, cultural facility, financial establishment, health facility, industrial trades, light industry, office, personal services, plant and equipment hire, restaurant, shop, store and warehouse.

3.2.3 Calculation of parking provision requirement

The number of parking spaces required is calculated by multiplying the scale of the development by the appropriate parking provision rate.

3.2.4 Locational requirements

The following are specific requirements for the location of long stay, short stay and operational parking (ie. vehicles used directly as part of the operation within the development, eg. fleet cars).

Locational requirements

Commercial centre	Long stay parking	Short stay parking	Operational parking	Visitor parking
City centre	(i) CZ1 and CZ2 zones - on–site or in publicly available car parks up to	(i) CZ1 and CZ2 zones– on site or within 400m	On-site or immediately adjacent	(i) CZ1 and CZ2 zones– on site or within 400m
	1km distant	(ii) CZ3 zone - on-site and/or within 400m		(ii) CZ3 zone - on-
	(ii) CZ3 zone - on-site and/or within 400m			site and/or within 400m
Town centres	(i) Residential use – on site	Within 200m	On-site or immediately adjacent	Within 200m
	(ii) Non residential use – on-site or within 1000m			
Group centres	(i) On-site or within 400m except for residential use where parking is to be on-site	(i) On site or within 200m	(i) On-site or within 100m	(i) On site or within 200m
Local centres	(i) Residential use – on site	(i) For Ainslie, O'Connor, Watson and Yarralumla – on-site or within 200m	On-site or adjacent to development	(i) For Ainslie, O'Connor, Watson and Yarralumla –
	(ii) Non residential use – on site or within 200m	(ii) For all other local centres, on-site or within		on-site or within 200m
	(iii) Yarralumla Section 56 Blocks 21 and 22 - All parking is to be provided on-site	100m		(ii) For all other local centres, on- site or within 100m
070				
CZ2 zone outside centres and	(i) Residential use – On site	Within 200m	On-site or adjacent to the development	Within 200m
Northbourne Avenue precinct	(ii) Non residential use – on site or within 400m			

3.2.5 Schedules of parking provision rates for commercial zones

The parking provision rates for the provision of parking in the commercial zones are set out in the schedule on the following page.

Schedule 2 – Parking provision rates for commercial zones

Development	City centre	Town centres	Group centres	Local centres	CZ2 zones outside centres and Northbourne Avenue precinct
Bulky goods retailing	2 spaces/100m ² GFA		2.5 spaces/100m ² GFA	N/A	N/A
Business agency	4 spaces/1	00m ² GFA	5 spaces/100m ² GFA	6 spaces	/100m ² GFA
Car park			1 space/peak shift employee		
Child care centre	7	space/centre plus 2 spaces per 15 chilo plus visitor parking a 2 spaces: <30 chilo 3 spaces: 30-59 chi 4 spaces: 60-90 chi plus 1 pick-up/set-down bay per	s follows: I care places Id care places Id care places		N/A
Civic administration	As per		N/A	N/A	N/A
Club	CZ1 and C 5 spaces/100m ² G plu 10 spaces/100m ²	FA up to 5000 m ² Is	10 spaces/100m ² GFA	N/A	15 spaces/100m ² GFA
	CZ3 zone	CZ3 zone			
	10 Spaces/100m ² GFA	5 spaces/100m ² GFA up to 500m ² plus 10 spaces/100m ² GFA over 500m ²			
Communications facility		1 space peak shift employee		N/A	1 space peak shift employee
Community activity centre		3 spaces/100m ² GFA		4 spaces/100m ² GFA	N/A
Community theatre		1 spaces/12 seats		1 spaces/3 seats	N/A
COMMUNITY USE	N/A	N/A	N/A	As per community facility zone schedule	As per community facility zone schedule
Corrections facility	N/A	Subject to individual assessment	N/A	N/A	N/A
Craft workshop 3 spaces/100m ² GFA			N/A	N/A	
Cultural facility	0.5 spaces/	100m ² GFA	1 spaces/100m ² GFA	2 spaces/100m ² GFA	
Defence installation	N/A	N/A	N/A	N/A	Subject to individual assessment

Development	City centre	Town centres	Group centres	Local centres	<i>CZ2 zones outside centres and</i> <i>Northbourne Avenue precinct</i>
Drink establishment	CZ1 and CZ2 zones 5 spaces/100m ²	CZ1 and CZ2 zones 5 spaces/100m ² GFA	10 spaces/100m ² GFA	N/A	15 spaces/100m ² GFA
	CZ3 zone 10 spaces/100m ² GFA	CZ3 zone 5 spaces/100m ² GFA up to 500m ² plus 10 spaces/100m ² GFA over 500m ²			
Educational establishment	1 space/10 stu	dents	1.5 spaces/10 students	N/A	N/A
Emergency services facility		1 space/peak shift employee		N/A	1 space/peak shift employee
Financial establishment	4 spaces/100m	² GFA	5 spaces/100m ² GFA	6 spaces/100m ² GFA	
Freight transport facility		Subject to individual assessment	t	N/A	N/A
Funeral parlour	2 spa	ces/100m ² GFA excluding chape plus 1 space/20 chapel seats	l area	N/A	N/A
Guest house	1 space/3 employees plus 1 space/guest room for establishments of up to 36 units OR 25 spaces plus 0.3 spaces/guest room for establishments of more than 36 units	N/A	1 space/3 employees plus 1 space/guest room for establishments of up to 36 units OR 25 spaces plus 0.3 spaces/guest room for establishments of more than 36 units	1 space/3 employees plus 1 space/guest room for establishments of up to 36 units OR 25 spaces plus 0.3 spaces/guest room for establishments of more than 36 units	N/A
Health facility	3.5 spaces/100m ² GFA		4 spaces	/practitioner	N/A
Hospital	N/A	0.8 spaces/peak shift employee	N/A	N/A	N/A
		plus 0.5 spaces per bed			

Development	City centre	Town centres	Group centres	Local centres	<i>CZ2 zones outside centres and</i> <i>Northbourne Avenue precinct</i>
Hotel	CZ1 zone 1 space/3 employees plus 0.1 spaces/guest room or unit plus 5 spaces/100m ² GFA of bars and function rooms plus 2 spaces/100m ² of retail space CZ2 and CZ3 zones 1 space/3 employees plus 1 space/guest room or unit for establishments of up to 36 units OR 25 spaces plus 0.3 spaces/guest room or unit for establishments of more than 36 units plus 5 spaces/100m ² GFA of bars and function rooms up to 5000m ² plus 10 spaces/100m ² over 5000m ² plus 1 space/10 restaurant seats plus 2 spaces/100m ² of retail space	1 space/3 employees plus 1 space/guest room or unit for establishments of up to 36 units OR 25 spaces plus 0.3 spaces/guest room or unit for establishments of more than 36 units plus 5 spaces/100m ² GFA of bars and function rooms up to 5000m ² plus 10 spaces/100m ² over 5000m ² plus 1 space/10 restaurant seats plus 2 spaces/100m ² of retail space	1 space/2 employees plus 1 spaces/guest room or unit for establishments of up to 36 units OR 25 spaces plus 0.3 spaces/guest room or unit for establishments of more than 36 units plus 10 spaces/100m ² GFA of bars and function rooms plus 1 space/10 restaurant seats plus 3 spaces/100m ² of retail space	N/A	1 space/2 employees plus 1 spaces/guest room or unit for establishments of up to 36 units OR 25 spaces plus 0.3 spaces/guest room or unit for establishments of more than 36 units plus 10 spaces/100m ² GFA of bars and function rooms plus 1 space/10 restaurant seats plus 3 spaces/100m ² of retail space
Indoor entertainment facility	1 anoso/12 costs				
Cinema Commercial theatre	1 space/12 seats 1 space/3 seats	1 space/4 seats	1 space/ 4 s	eats	N/A
Amusement arcade, night club, music hall, discothèque	5 spaces	5/100m² GFA	10 spaces/100r	n² GFA	

Development	City centre	Town centres	Group centres	Local centres	CZ2 zones outside centres and Northbourne Avenue precinct
Indoor recreation facility					
Basketball, netball	15 spaces/court	15 spaces/court	20 spaces/court	20 spaces/court	25 spaces/court
Skating rink, swimming pool	5 paces/100m ² of actual pool or rink area	5 paces/100m ² of actual pool or rink area	5 paces/100m ² of actual pool or rink area	5 paces/100m ² of actual pool or rink area	20 spaces/100m ² of actual pool or rink area
Squash courts	C1 Zones 1 space/court C2 and C3 Zones 2spaces/court	C1 and C2 Zones 1 space/court C3 Zone 2spaces/court	2 spaces/court	2 spaces/court	2 spaces/court
Fitness centre, gymnasium	1 space/100m ² GFA	1 space/100m ² GFA	2 spaces/100m ² GFA	3.5 spaces/100m ² GFA	3.5 spaces/100m ² GFA
Other	Subject to individual assessment	Subject to individual assessment	Subject to individual assessment	Subject to individual assessment	Subject to individual assessment
Industrial trades	2 spaces	/100m ² GFA	2.5 spaces/100m ² GFA	2.5 spaces/100m ² GFA	N/A
Light industry	2 spaces/100m ² GFA		2.5 spaces/100m ² GFA	2.5 spaces/100m ² GFA	N/A
Motel		As per Hotel	·	N/A	As per Hotel
Municipal depot	0.5 space/pea	ık shift employee	1 space/peak shift employee	N/A	N/A
Office			2.5 spaces/100m ² GFA except for Northbourne Avenue precinct where the rate is 2.0 spaces/100m ² GFA		
Outdoor recreation facility			N/A	N/A	N/A
Skating rink, swimming pool	•	actual pool or rink area			
Bowling green		for first green			
		blus			
Tennis court	15 spaces/additional green				
Other		ces/court			
	Subject to indiv	vidual assessment			
Parkland			Subject to individual assessment		
Pedestrian plaza			Subject to individual assessment		

Development	City centre	Town centres	Group centres	Local centres	<i>CZ2 Zones Outside Centres and Northbourne Avenue Precinct</i>
Personal services	4 spaces/100m ² GFA	N/A	5 spaces/100m ² GFA	N/A	N/A
Place of assembly	1 space/20 seats	1 space/	10 seats	N/A	1 space/4 seats
Place of worship	1 space/20 seats	1 space/10 seats		1 space/4 seats	1 space/4 seats
Plant and equipment hire establishment	2 spaces/100m ² GFA			N/A	N/A
Produce market	N/A	10 spaces/100m ² GFA		N/A	N/A
Public agency	4 spaces/	/100m ² GFA 5 spaces/100		/100m ² GFA	6 spaces/100m ² GFA
Public transport facility		Subject to individual assessment		N/A	N/A
Recyclable materials collection		1 space		N/A	N/A
Religious associated use		Subject to individual assessment N/A		N/A	
RESIDENTIAL USE	CZ1 zone No minimum requirement CZ2 and CZ3 zones As per residential zone schedule	074		al Zone Schedule	40 400 2051
Restaurant	CZ1 zone No minimum requirement CZ2 and CZ3 zones 5 spaces/100m ² GFA	CZ1 zone No minimum requirement CZ2 and CZ3 zone 5 spaces/100m ² GFA up to 500m ² Plus 10 spaces/100m ² GFA over 500m ²	10 spaces/100m ² GFA 10 spaces/100m		10 spaces/100m ² GFA
Retail plant nursery	N/A	2 space	ces/100m ² GFA	N/A	N/A
Scientific research establishment	N/A	N/A	N/A	N/A	2.5 spaces/100m ² of office and laboratory space Plus Individual assessment of provision for other activities
Service station	4 spaces/service bay plus 4 spaces/100m ² of shop area		4 spaces/service bay plus 5 spaces/100m ² of shop area	4 spaces/service bay plus 6 spaces/100m² of shop area	
Shop		100m ² GFA	5 spaces/100m ² GFA	6 spaces/100m ² GFA	

City centre	Town centres	Group centres	Local centres	<i>CZ2 Zones Outside Centres and Northbourne Avenue Precinct</i>
	2 spaces/100m ² GFA		N/A	N/A
Subject to individual assessment		N/A	N/A	N/A
Subject to individual assessment		N/A	N/A	
4 spaces/service bay plus		4 spaces/service bay plus	N/A	N/A
3 spaces/100r	3 spaces/100m ² of sales area 6 spaces/100m ² of sales area			
N/A	3.5 spaces/100m ² GFA		3.5 spaces/100m ² GFA	N/A
1 spaces/100m ² GFA plus 2 E spaces/100m ² of office area		N/A	N/A	
	4 spaces/ p 3 spaces/100r	Subject to individual assessment Subject to individual assessment 4 spaces/service bay plus 3 spaces/100m² of sales area N/A 3.5 spaces/ 1 spaces/100m² GFA	Subject to individual assessment N/A Subject to individual assessment V/A 4 spaces/service bay plus 4 spaces/service bay plus 3 spaces/100m ² of sales area 6 spaces/100m ² of sales area N/A 3.5 spaces/100m ² GFA 1 spaces/100m ² GFA plus	Subject to individual assessment N/A Subject to individual assessment N/A Subject to individual assessment N/A 4 spaces/service bay plus 4 spaces/service bay plus N/A 3 spaces/100m ² of sales area 6 spaces/100m ² of sales area N/A 3.5 spaces/100m ² GFA 3.5 spaces/100m ² GFA 1 spaces/100m ² GFA plus N/A

Note

'Spaces' refer to 'car parking spaces' unless otherwise stated.

3.3 Commercial CZ5 mixed use zone

3.3.1 Objectives for parking and vehicular access in the CZ5 mixed use zone

The size and role of the various mixed use areas are such that public transport accessibility and opportunities for shared and consolidated parking differ significantly.

The scale and range of activities in the mixed use areas is such that non-concurrence of peak demands for all activities means that there may be some potential for reducing provision through shared and consolidated parking.

The objectives for the provision of parking and access in the CZ5 mixed use zone are to ensure:

a) Amenity

- i) no regular overspill of parking occurs in neighbouring residential areas which detracts from the amenity of these areas
- ii) the provision of parking does not detract from creating vibrant, interesting and lively centres

b) Safety

- i) no traffic hazards are created by the provision of access and parking facilities for a development
- ii) the safety of all users, especially pedestrians and cyclists, is considered
- iii) the creation of community surveillance of car parking areas by people using neighbouring areas

c) Efficiency

- i) the efficient use of existing and future public parking provision by the consideration of sharing of facilities, wherever possible
- ii) commercial vehicles delivering or collecting goods are accommodated

d) Access

- i) safe and efficient access to mixed use areas by all users including business, workers, residents, shoppers and visitors as well as by operational and commercial vehicles
- e) Equity
 - i) the maintenance of an adequate supply of public parking for the level of development and activity approved in a mixed use area

f) Non-commercial use

i) the successful operation of non-commercial uses in mixed use areas, especially community uses which will require adequate set-down and pick-up facilities.

3.3.2 Parking provision rates

The parking provision rates for development in the mixed use zone are specified in schedule 3.3.5 below.

3.3.3 Calculation of parking provision requirement

The number of parking spaces required is calculated by multiplying the scale of the development by the appropriate parking provision rate.

3.3.4 Locational requirements

The following are specific requirement for the location of long stay, short stay and operational parking (ie. vehicles used directly as part of the operation within the development).

Locational requirements

	Long stay parking	Short stay parking	Operational parking	Visitor parking
City centre	On–site or in publicly available car parks up to 1km distant	On site or within 400m	On-site or immediately adjacent	On site or within 400m
All other centres or areas	On-site or within 400m except for residential use where parking is to be on-site	On site or within 200m	On-site or within 100m	On site or within 200m

3.3.5 Schedule of parking provision rates for commercial CZ5 mixed use zone

The parking provision rates for the provision of parking in the commercial CZ5 mixed use zone is set out in the schedule below.

Schedule 5 – mixed use zone		
Development	Parking provision rates for CZ5 mixed use zone	
Aquatic recreation facility	As for 'indoor recreation facility' in CZ2 zones.	
Boarding house	0.5 spaces/employee	
	Plus	
	0.5 spaces/bedroom	
Business agency	5 spaces/100m ² GFA.	
Car park	1 space/peak shift employee.	
Club	10 spaces/100m ² GFA, except for the CZ5 zone in City West (Section 6 City) where the rate is the same as for the CZ1 zone (i.e. 5 spaces/100m ² GFA for the first 5,000m ² GFA and 10 spaces/100m ² GFA for space in excess of 5,000m ² GFA.	
Communications facility	1 space/peak shift employee	
COMMUNITY USE	As per community facility zone schedule	
Craft workshop	3 spaces/100m ² GFA.	
Defence installation	Subject to individual assessment.	
Demolition	1 space/peak shift employee	
Drink establishment	10 spaces/100m ² GFA.	
Emergency services facility	1 space/peak shift employee	
Financial establishment	5 spaces/100m ² GFA.	
Guest house	1 space/peak shift employee plus 1 space per two guest rooms.	
Home business	Subject to individual assessment	
Hotel	1 space/ employee plus 1 space/guest room or unit for establishments of up to 36 units OR 25 spaces plus 0.3 spaces/guest room or unit for establishments of more than 36 units plus 10 spaces/100m ² GFA of bars and function rooms	

Schedule 3 – mixed use zone

	plus 1 space/10 restaurant sea plus	ts		
	3 spaces/100m ² of retail space			
Indoor entertainment facility	Cinema, commercial theatre 1 space/3 seats			
	Amusement arcade, night club,			
	music hall, discothèque	10 spaces/100m ² GFA		
Indoor recreation facility	Basketball, netball	20 spaces/court		
	Skating rink	15 spaces/100m ² of rink area		
	Swimming pool	15 spaces per 100m ² of rink area		
	Squash court	2 spaces per court		
	Fitness centre,			
	gymnasium	3.5 spaces/100m ² GFA		
	Other	Subject to individual assessment.		
Light industry	2.5 spaces/100m ² GFA.			
Major utility installation	Subject to individual asses	ssment.		
Minor use	Subject to individual assessment.			
Motel	As per hotel			
Multi-unit housing	As per Schedule 1 in the section on Residential Zones.			
Municipal depot	1 space/peak shift employee.			
NON-RETAIL COMMERCIAL	See parking provision rates under <i>business agency, financial Establishment, office</i> and <i>public agency.</i>			
Office	2.5 spaces/100m ² GFA			
Outdoor recreation facility	Skating rink	15 spaces per 100m2 of rink area		
	Swimming pool	15 spaces per 100m2 of rink area		
	Bowling green 30 spaces for the 1 st green, plus 15 spaces for each extra green			
	Tennis court	2 spaces per court		
	Other	Subject to individual assessment		
Place of assembly	1 space/4 seats.			
Public agency	5 spaces/100m ² GFA.			
Public transport facility	Subject to individual assessment.			
Religious associated use	Subject to individual assessment.			
Relocatable unit	Temporary parking in accordance with the provisions of the relevant section of this code, depending on the use for which the relocatable unit is intended. For example, residential use might attract a requirement for one space per unit, while for school use, the parking provision rates should be related to the number of staff and students as per the requirements of the community facility zone provisions.			
RESIDENTIAL USE	As per residential zone schedule			
Restaurant	10 spaces/100m ² GFA			
Scientific research establishment	2.5 spaces/100m ² of office plus	2.5 spaces/100m ² of office and laboratory space plus		
	Individual assessment of p	provision for other activities		

Development	Parking provision rates for CZ5 mixed use zone	
Serviced apartment	As per Schedule 1-Residential Zones.	
Service station	4 spaces/service bay	
	plus	
	5 spaces/100m ² shop area	
Shop	5 spaces/100m ² GFA	
Store	2 spaces/100m ² GFA	
Subdivision	1 space per peak shift employee (including contractors).	
Temporary Use	Subject to individual assessment.	
Tourist facility	Subject to individual assessment	
Tourist resort	As per hotel	
	Except for restaurant use, where the rate is 5 spaces/100m ² GFA	
Warehouse	1 space per 100m ² GFA, except for areas used for ancillary offices, where the on- site parking provision rate is 2.5 spaces/100m ² GFA.	

Note

'Spaces' refer to 'car parking spaces' unless otherwise stated.

3.4 Commercial CZ6 leisure and accommodation zone

3.4.1 Objectives for CZ6 leisure and accommodation zone

Development assessable in the merit track for the CZ6 leisure and accommodation zone is predominantly tourist accommodation and facilities, and a range of entertainment and leisure facilities. The nature and location of these facilities is such that private vehicle use accounts for the majority of associated travel, except for a small number of more centrally located developments and central area accommodation with convenient access to public transport.

The objectives for the provision of access and parking in the leisure and accommodation zone are to ensure:

a) Amenity

i) the amenity of adjoining development, particularly nearby residential areas, is not unacceptably affected by the provision of parking and access for the operations of entertainment, accommodation and leisure facilities

b) Safety

- i) no traffic hazards are created by the provision of access and parking facilities for a development
- ii) the safety of all users, especially pedestrians and cyclists, is considered at all times
- iii) the creation of community surveillance of car parking areas by people using neighbouring areas

c) Efficiency

i) the efficient use of existing and future public parking provision by the consideration of sharing of facilities, wherever possible.

d) Access

- i) safe and efficient access to entertainment, accommodation and leisure developments by all users of the area, including business, workers, residential guests and visitors as well as by operational and commercial vehicles
- ii) the parking demand of visitors and residential guests to the development is catered for onsite consistent with the level of public transport accessibility and other parking opportunities in the vicinity.

3.4.2 Parking provision rates

The parking provision rates for development in the leisure and accommodation zone are specified in schedule 3.4.5 below.

3.4.3 Calculation of parking provision requirements

The number of parking spaces required for a particular development is determined by multiplying the scale of the development by the appropriate parking provision rate.

3.4.4 Locational requirements

The following are specific requirements for the location of long stay, short stay and operational parking (ie vehicles used directly as part of the operation within the development, eg fleet cars).

Development	Long stay parking	Short stay parking	Operational parking	Visitor parking
All development in leisure and accommodation zone	On-site or within 200m	On-site or within 200m	On-site	On-site or within 200m

3.4.5 Schedules of parking provision rates for CZ6 leisure and accommodation zone

The parking provision rates for the provision of parking in the leisure and accommodation zone are set out in the schedule below.

Development	Parking provision rates for leisure and accommodation zone
Aquatic recreation facility	Subject to individual assessment
Car park	1 space/peak shift employee
Caravan park / camping ground	2.5 spaces/100m ² GFA of office space plus 1 space/site or unit plus 0.25 visitor spaces/site or unit
Club	15 spaces/100m ² GFA except for CZ6 zones in town centres where the rate is 10 spaces/100m ² GFA
COMMUNITY USE	As per schedule in the community facility zone
Craft workshop	3 spaces/100m ² GFA
Drink establishment	In city centre 5 spaces/100m ² GFA
	In town centres 5 spaces/100m ² GFA up to 500m ² GFA, then 10 spaces/100m ² GFA
	In group centres and local centres 10 spaces/100m ² GFA
	In all other areas 15 spaces/100m ² GFA
Drive-in cinema	Subject to individual assessment
Equestrian facility	Subject to individual assessment

Guest house0.5 spaces/employee plusHotel1 space/guestroomHotel1 space/guest room or unit for establishments of up to 36 units OR 25 spaces plus1 space/guest room or unit for establishments of more than 36 units plus10 spaces/100m2/GFA of bars and function rooms plus1 space/10 restaurant seats plus1 space/10 restaurant seats plus1 space/10 restaurant seats plus2 spaces/100m2/GFAAmusement arcade, night club, Music hall, discotheque2 spaces/100m2/GFAAmusement facility Basketball, netball2 spaces/100m2/GFAAmusement arcade, night club, Amusement arcade, night club, Music hall, discotheque2 spaces/100m2/GFAAmusement arcade, night club, Amusement arcade, night club, Music hall, discotheque2 spaces/100m2/GFAAmusement arcade, night club, Amusement arcade, night club, Music hall, discotheque2 spaces/100m2/GFAAmusement arcade, night club, Amusement arcade, night club, Music native and/or assets/100m2/GFAAmusement arcade, night club, Amusement arcade, night club, Music native and/or assets/100m2/GFABasketball, netball2 spaces/100m2/GFABasketball, netballDuttorSpaces/100m2/GFAMolelOutdoor recreation facility Spaces/form2/GFAFitness centre, gymnasium1 S spaces/form2/GFATernis court Any leisure and/or accommodation facility not otherwise specifiedOvernight camping area 1 space/steitePatkiand	Group or organised camp	Subject to individual assessment
Hole!1 space/guestroomHole!1 space/guestroom or unit for establishments of up to 36 unitsOR25 spacesplus0.3 space/guest room or unit for establishments of more than 36 unitsDis0.3 spaces/100m2 GFA of bars and function roomsplus1 space/10 restaurant seatsplus1 space/10 restaurant seatsplus20 spaces/100m2 GFACinema, commercial theatre1 space/10 restaurant seatsplus20 spaces/100m2 GFAMusic hall, discotheque20 spaces/100m2 GFAIndoor recreation facility25 spaces/courtBasketball, netball25 spaces/courtSkating rink, swimming pool20 spaces/100m2 GFAVotel20 spaces/100m2 GFAMotelAs per hotelOutdoor recreation facility5 spaces/100m2 of actual pool or rink areaSkating rink, swimming pool15 spaces/100m2 of actual pool or rink areaSugash court's2 spaces/courtSkating rink, swimming pool5 spaces/100m2 of actual pool or rink areaBowling green1 space/spaces/courtTennis court5 spaces/courtAny leisure and/or3 spaces/courtaccommodation facility not1 space/spaces/courtTennis court1 space/spaces/courtAny leisure and/or1 space/spaces/courtTennis court1 space/spaces/courtAny leisure and/or1 space/spaces/courtTennis court1 space/spaces/courtPlus1 space/spaces/courtPlus1 space/spaces/courtPlus drama </td <td>Guest house</td> <td></td>	Guest house	
Hotel1 space/employee plus1 space/guest room or unit for establishments of up to 36 units OR 25 spaces/ plus 0.3 spaces/guest room or unit for establishments of more than 36 units plus 10 spaces/100m² GFA of bars and function rooms plus 3 spaces/100m² of retail spaceIndoor recreation facility Cinema, commercial theatre Amusement arcade, night club, Staces/100m² of retail spaceIndoor recreation facility Cinema, commercial theatre Amusement arcade, night club, Staces/100m² of FABaskotbali, notable States/100m² of actual pool or rink area 2 spaces/100m² of actual pool or rink area 2 spaces/100m² of actual pool or rink area 2 spaces/100m² of actual pool or rink area 3 spaces/100m² of actual pool or rink areaOutdoor recreation facility Stating rink, swimming pool Staces/100m² of actual pool or rink area 3 spaces/additional green 1 space/siteTennis court Any leisure and/or accommodation facility of otherwise specified Overnight camping areaPace of assembly1 space/3te space/sitePatkiandSubject to individual assessmentPlace of assembly1 space/100m² GFAPublic ranport facility Subject to individual assessmentPlace of assembly1 space/100m² GFA		
plus 1 space/guest room or unit for establishments of up to 36 units OR 25 spaces plus 0.3 spaces/100m2/GFA of bars and function rooms plus 1 space/10 restaurant seats plus 3 spaces/100m2/GFA of bars and function rooms plus 3 spaces/100m2/GFAIndoor recreation facility Skating rink, swimming pool Skating rink, swimming pool 3 spaces/100m2/GFA20 spaces/100m2/GFAMotelAs per hotelOutdoor recreation facility Skating rink, swimming pool account fitness centre, gymnasium15 spaces/100m2/GFAMotelAs per hotelOutdoor recreation facility Skating rink, swimming pool account fitnes centre, gymnasium15 spaces/100m2/GFAMotelAs per hotelOutdoor recreation facility skating rink, swimming pool account fitnes centre, gymnasium15 spaces/100m2/G actual pool or rink area 30 spaces for first green plus 15 spaces/2001Public reandor accommodation facility not otherwise specified Overnight camping area 1 space/site1 space/3 seatsParklandSubject to individual assessmentPlace of assembly1 space/3 seatsPublic transport facility Subject to individual assessmentPlace of assembly1 space/3 seatsPublic transport facility in trunk centres 5 spaces/100m2/GFAPublic transport facility in group centres and local centres 10 sp	Hotel	
OR25 spacesplus.3 spaces/gues room or unit for establishments of more than 36 unitsplus10 spaces/100m².GFA of bars and function rooms10 spaces/100m².GFA of bars and function roomsplus1 space/10 restaurant seatsplus3 spaces/100m² of retail spaceIndoor recreation facility1 space/10 seatsCinema, commercial theatre1 space/3 seatsAmusement arcade, night club,20 spaces/100m² GFAMusic hail, discotheque20 spaces/100m² of actual pool or rink areaSquash courts2 spaces/100m² of actual pool or rink areaSquash courts2 spaces/100m² of actual pool or rink areaSquash courts3 spaces/100m² of actual pool or rink areaSquash courts15 spaces/100m² of actual pool or rink areaSquash courts15 spaces/100m² of actual pool or rink areaSquash courts5 spaces/100m² of actual pool or rink areaSquash courts15 spaces/100m² of actual pool or rink areaSquash courts5 spaces/100m² of actual pool or rink areaSquash courts5 spaces/200ttAny leisure and/or15 spaces/200ttaccommodation facility not otherwise specified1 space/3100m² of actual pool or rink areaPulse1 space/3100m² of actual pool or rink areaPace of assembly1 space/3100m² of actual pool or rink areaPace of assembly1 space/3100m² of actual pool or rink areaPublic transport facilitySubject to individual assessmentPublic transport facilitySubject to individual assessmentPublic transport facilit		plus
25 spaces plus25 spaces/guest room or unit for establishments of more than 36 units plus 1 space/100m².GFA of bars and function rooms plus 1 space/100m².GFA of bars and function rooms plus 3 spaces/100m² of retail spaceIndoor recreation facility Cinema, commercial theatre Amusement arcade, night club, 20 spaces/100m² GFAIndoor recreation facility Easterball, discotheque1 space/10 creat 20 spaces/100m² GFABasketball, netball25 spaces/court 25 spaces/courtBasketball, netball25 spaces/court 2 spaces/100m² of actual pool or rink area 2 spaces/court 3 spaces/100m² of actual pool or rink area 3 ospaces/courtSquash courts Pithess centre, gymnasium Spaces/100m² of actual pool or rink area 3 ospaces/court 3 spaces/100m² of actual pool or rink area 3 ospaces/court 3 spaces/additional green 15 spaces/additional green 15 spaces/additional green 15 spaces/additional green 15 spaces/sitePensic court Any leisure and/or accommodation facility ot therwise specified1 space/100m² of EAVoeringht camping area1 space 1 space plus 1 spaces/sitePack fact Public transport facility Using at a space/site1 space 1 space 1 space/sitePublic transport facility Public transport facility1 space/10 creaters and spaces/100m² GFAPublic transport facility Public transport facility1 space/10 creat 1 space/10 cr		
0.3 spaces/guest room or unit for establishments of more than 36 units plus 1 space/10 restaurant seats plus 3 spaces/100m² GFA of bars and function rooms plus 3 spaces/100m² of retail spaceIndoor recreation facility Clinema, commercial theatre Amusement arcade, night club, Music hall, discotheque1 space/3 seats 2 spaces/100m² GFAAmusement arcade, night club, Music hall, discotheque20 spaces/100m² GFAIndoor recreation facility Basketball, netball25 spaces/100m² GFABasketball, netball25 spaces/100m² GFAIndoor recreation facility Stating rink, swimming pool Squash courts2 spaces/100m² GFAMotelAs per hotelOutdoor recreation facility Stating rink, swimming pool Plus3 spaces/100m² of actual pool or rink area 3 spaces/100m² of actual pool or rink areaSquash courts Squash courts3 spaces/100m² of actual pool or rink area 3 spaces/100m² of actual pool or rink areaOutdoor recreation facility Stating rink, swimming pool Plus 15 spaces/100m² of actual pool or rink area 15 spaces/100m² of actual pool or rink areaDevenight camping area1 space/spaces/100m² of actual pool or rink area 15 spaces/additional green 15 spaces/sourtTennis court Any leisure and/or accommodation facility not otherwise specified1 space/spaces/100m²Overnight camping area1 space/space 1 space/sitePlus 1 space/site1 space/spaces/100m² GFAPublic agency (TAB) Public transport facility6 spaces/100m² GFAPublic transport facility Nublic transport facilitySubject to individual assessment 1 nown centres 5 spaces/100m² GFA </td <td></td> <td>25 spaces</td>		25 spaces
plus 10 spaces/100m² GFA of bars and function rooms plus 1 space/10 restaurant seats plusIndoor recreation facility Cinema, commercial theatre1 space/3 seats 3 spaces/100m² GFAAmusement arcade, night club, 20 spaces/100m² GFA20 spaces/100m² GFAIndoor recreation facility Basketball, netball25 spaces/100m² GFAIndoor recreation facility Basketball, netball25 spaces/100m² GFAIndoor recreation facility 20 spaces/100m² GFA20 spaces/100m² GFAIndoor recreation facility Basketball, netball25 spaces/100m² GFAIndoor recreation facility Stating rink, swimming pool20 spaces/100m² GFAMotelAs per hotelOutdoor recreation facility Stating rink, swimming pool15 spaces/100m² of actual pool or rink area 30 spaces for first green plus 15 spaces/2dditional greenTennis court Any leisure and/or accommodation facility of otherwise specified1 space spaces/additional greenTennis court Any leisure and/or accommodation facility of otherwise specified1 space/spaces/2000m² GFAPuta otherwise specified1 space/spaces/100m² GFAPuta otherwise specified1 space/spaces/100m² GFAPublic agency (TAB)6 spaces/100m² GFAPublic transport facility Subject to individual assessmentRestaurant n city centre 5 spaces/100m² GFAPublic transport facility in group centres and local centres 10 spaces/100m² GFA, in town centres 5 spaces/100m² GFAPublic transport facility in group centres and local centres 10 spaces/100m² GFAIn town centres 5 spaces/100m² GFA		
plus 1 space/10 restaurant seats plus 3 spaces/100m² of retail spaceIndoor recreation facilityCinema, commercial theatre1 space/3 seats 2 o spaces/100m² GFAAmusement arcade, night club, 20 spaces/100m² GFAMusic hall, discotheque20 spaces/100m² GFAIndoor recreation facility25 spaces/courtSkating rink, swimming pool20 spaces/100m² GFASquash courts2 spaces/courtStating rink, swimming pool20 spaces/100m² GFAMotelAs per hotelOutdoor recreation facility1 space/3 seatsSkating rink, swimming pool15 spaces/courtSkating rink, swimming pool1 space/100m² GFAMotelAs per hotelOutdoor recreation facility stating rink, swimming pool1 spaces/100m² of actual pool or rink areaBowling green10 spaces/100m² of actual pool or rink areaBowling green1 spaces/additional greenTennis court5 spaces/courtAny leisure and/or accommodation facility not otherwise specified1 spaceOvernight camping area1 space/3Plus 1 space/site1 space/siteParklandSubject to individual assessmentPluce of assembly1 space/4 seatsPublic transport facilitySubject to individual assessmentRestaurantin city centre 5 spaces/100m² GFAPublic transport facilitySubject to individual assessmentRestaurantin city centre 5 spaces/100m² GFAPublic transport facilitySubject to individual assessmentRestaurant <td< td=""><td></td><td>plus</td></td<>		plus
1 space/10 restaurant seats plus3 spaces/100m2 of retail spaceIndoor recreation facilityCinema, commercial theatreAmusement arcade, night club, Wusic hall, discotheque20 spaces/100m2 GFAMusic hall, discotheque20 spaces/100m2 GFAIndoor recreation facilitySkating rink, swimming pool20 spaces/100m2 of actual pool or rink areaSquash courts2 spaces/courtStating rink, swimming pool0 spaces/100m2 of actual pool or rink areaSquash courtsStating rink, swimming pool15 spaces/2dditional green15 spaces/2dditional green15 spaces/2dditional green15 spaces/2dditional green15 spaces/2dditional green15 spaces/2dditional green15 spaces/3telOvernight camping area1 space1 space/3 seatsPlus1 space/3 seats1 space/3 seats1 space/3tel1 space/3tel1 space/3tel1 cont camping area1 space/3tel1 space/3tel1 plus1 space/3tel1 plus1 space/3tel1 plus		
indor3 spaces/100m² of retail spaceIndor1 space/3 seatsAmusement arcade, night club, Music hall, discotheque20 spaces/100m² GFAIndor recreation facility25 spaces/courtBasketball, netball25 spaces/courtSkating rink, swimming pool20 spaces/100m² of actual pool or rink areaSquash courts2 spaces/100m² of actual pool or rink areaSquash courts2 spaces/100m² of actual pool or rink areaSquash courts2 spaces/100m² of actual pool or rink areaSquash courts3 spaces/100m² of actual pool or rink areaSquash courts3 spaces/100m² of actual pool or rink areaSquash courts30 spaces/100m² of actual pool or rink areaOutdor recreation facility15 spaces/100m² of actual pool or rink areaSkating rink, swimming pool15 spaces/100m² of actual pool or rink areaBowling green30 spaces for first green plus 15 spaces/additional greenTennis court5 spaces/200ttAny leisure and/or accommodation facility of otherwise specifiedSubject to individual assessmentOvernight camping area1 space/ plus 1 space/siteParklandSubject to individual assessmentPlace of assembly1 space/100m² GFAPublic agency (TAB)6 spaces/100m² GFAPublic transport facilitySubject to individual assessmentRestaurantIn city centre 5 spaces/100m² GFAIn town centres 10 spaces/100m² GFA, then 10 spaces		
Indoor recreation facility1 space/3 seatsCinema, commercial theatre1 space/3 seatsAmusement arcade, night club, Music hall, discotheque20 spaces/100m² GFAIndoor recreation facility25 spaces/courtBasketball, netball25 spaces/courtSkating rink, swimming pool20 spaces/100m² of actual pool or rink areaSquash courts2 spaces/courtFitness centre, gymnasium3.5 spaces/100m² of actual pool or rink areaOutdoor recreation facility4 sper hotelOutdoor recreation facility15 spaces/100m² of actual pool or rink areaSkating rink, swimming pool30 spaces/100m² of actual pool or rink areaOutdoor recreation facility15 spaces/100m² of actual pool or rink areaBowling green30 spaces/100m² of actual pool or rink areaBowling green30 spaces/100m² of actual pool or rink areaSubject to individual assessment30 spaces/courtCorright camping area1 spacePublic1 space/sliteParklandSubject to individual assessmentPublic agency (TAB)6 spaces/100m² GFAPublic transport facilitySubject to individual assessmentRestaurantIn city centre 5 spaces/100m² GFA up to 500m² GFA, then 10 spaces/100m² GFAInducIn town centres 5 spaces/100m² GFA up to 500m² GFA, then 10 spaces/100m² GFA		•
Cinema, commercial theatre1 space/3 seatsAmusement arcade, night club, Music hall, discotheque20 spaces/100m² GFAMusic hall, discotheque20 spaces/100m² GFAIndoor recreation facility25 spaces/courtSkatting rink, swimming pool20 spaces/100m² of actual pool or rink areaSquash courts2 spaces/courtStating rink, swimming pool20 spaces/100m² GFAMotelAs per hotelOutdoor recreation facility5 spaces/100m² of actual pool or rink areaSkating rink, swimming pool15 spaces/100m² of actual pool or rink areaBowling green30 spaces for first green plus 15 spaces/additional greenTennis court5 spaces/courtAny leisure and/or accommodation facility not otherwise specified1 space plus 1 space/siteParklandSubject to individual assessmentPlace of assembly1 space/4 seatsPublic agency (TAB)6 spaces/100m² GFAPublic transport facilitySubject to individual assessmentRestaurantIn city centre 5 spaces/100m² GFA up to 500m² GFA, then 10 spaces/100m² GFIn town centres 5 spaces/100m² GFA up to 500m² GFA, then 10 spaces/100m² GFA	Indoor recreation facility	3 spaces/100m ² of retail space
Music hall, discotheque20 spaces /100m² GFAIndoor recreation facility25 spaces/courtBasketball, netball25 spaces/court?Skating rink, swimming pool20 spaces/100m² GFAMotelAs per hotelOutdoor recreation facility5 spaces/100m² G actual pool or rink areaSkating rink, swimming pool15 spaces/100m² G faMotelAs per hotelOutdoor recreation facility5 spaces/100m² G fa ctual pool or rink areaSkating rink, swimming pool15 spaces/100m² G fa ctual pool or rink areaBowling green30 spaces for first green plus 15 spaces/courtTennis court5 spaces/courtAny leisure and/or accommodation facility not otherwise specified1 space plus 1 space/siteParklandSubject to individual assessmentPlace of assembly1 space/4 seatsPublic agency (TAB)6 spaces/100m² GFAPublic transport facilitySubject to individual assessmentRestaurantIn city centre 5 spaces/100m² GFAIn town centres 5 spaces/100m² GFA	Cinema, commercial theatre	
Indoor recreation facility25 spaces/courtBasketball, netball25 spaces/courtStating rink, swimming pool20 spaces/100m² of actual pool or rink areaSquash courts2 spaces/courtFitness centre, gymnasium3.5 spaces/100m² of AMotelAs per hotelOutdoor recreation facility15 spaces/100m² of actual pool or rink areaSkating rink, swimming pool30 spaces for first greenBowling green30 spaces for first greenplus15 spaces/2courtSubject to individual assessmentaccommodation facility not otherwise specifiedOvernight camping area1 spacePlus 1 space/siteParklandSubject to individual assessmentPlus agency (TAB)6 spaces/100m² GFAPublic ransport facilitySubject to individual assessmentRestaurantIn city centre 5 spaces/100m² GFAIn town centres 5 spaces/100m² GFA up to 500m² GFA, then 10 spaces/100m² GFAIn town centres 5 spaces/100m² GFA up to 500m² GFA, then 10 spaces/100m² GFA		
Basketball, netball25 spaces/courtSkating rink, swimming pool20 spaces/100m² of actual pool or rink areaSquash courts2 spaces/courtFitness centre, gymnasium3.5 spaces/100m² GFAMotelAs per hotelOutdoor recreation facility15 spaces/100m² of actual pool or rink areaBowling green30 spaces for first greenplus15 spaces/additional greenTennis court5 spaces/courtAny leisure and/or2 spaces/courtaccommodation facility not5 spaces/courtOvernight camping area1 spacePlace of assembly1 space/sitePublic agency (TAB)6 spaces/100m² GFAPublic transport facilitySubject to individual assessmentRestaurantIn city centre 5 spaces/100m² GFAIn town centres 5 spaces/100m² GFA up to 500m² GFA, then 10 spaces/100m² GFA	•	zu spaces / tubile GFA
Squash courts2 spaces/courtFitness centre, gymnasium3.5 spaces/100m² GFAMotelAs per hotelOutdoor recreation facility Skating rink, swimming pool15 spaces/100m² of actual pool or rink area 30 spaces for first green plus 15 spaces/additional greenTennis court5 spaces/courtAny leisure and/or accommodation facility not otherwise specified1 space plus 1 space plus 1 space/siteParklandSubject to individual assessmentPlace of assembly1 space/4 seatsPublic ransport facilitySubject to individual assessmentPublic ransport facilitySubject to individual assessmentIn city centre 5 spaces/100m² GFAIn town centres 5 spaces/100m² GFAIn town centres 5 spaces/100m² GFAIn town centres 5 spaces/100m² GFAIn group centres and local centres 10 spaces/100m² GFA		25 spaces/court
Fitness centre, gymnasium3.5 spaces/100m² GFAMotelAs per hotelOutdoor recreation facility Skating rink, swimming pool15 spaces/100m² of actual pool or rink area 30 spaces for first green plus 15 spaces/additional greenFennis court5 spaces/court Subject to individual assessmentAny leisure and/or accommodation facility not otherwise specified1 space plus 1 space/siteParklandSubject to individual assessmentPace of assembly1 space/sitePublic agency (TAB)6 spaces/100m² GFAPublic transport facilitySubject to individual assessmentRestaurantIn city centre 5 spaces/100m² GFAIn town centres 5 spaces/100m² GFA up to 500m² GFA, then 10 spaces/100m² GFA		
MotelAs per hotelOutdoor recreation facility Skating rink, swimming pool Bowling green15 spaces/100m² of actual pool or rink area 30 spaces for first green plus 15 spaces/additional greenTennis court Any leisure and/or accommodation facility not otherwise specified5 spaces/court Subject to individual assessment assessmentOvernight camping area1 space plus 1 space/siteParklandSubject to individual assessmentPlace of assembly1 space/sitePublic agency (TAB)6 spaces/100m² GFAPublic transport facilitySubject to individual assessmentRestaurantIn city centre 5 spaces/100m² GFAIn town centres 5 spaces/100m² GFA up to 500m² GFA, then 10 spaces/100m² GFAIn town centres 5 spaces/100m² GFA up to 500m² GFA, then 10 spaces/100m² GFA		· · · · · · · · · · · · · · · · · · ·
Skating rink, swimming pool Bowling green15 spaces/100m² of actual pool or rink area 30 spaces for first green plus 15 spaces/additional greenTennis court Any leisure and/or accommodation facility not otherwise specified5 spaces/court Subject to individual assessmentOvernight camping area1 space plus 1 space/siteParklandSubject to individual assessmentPlace of assembly1 space/4 seatsPublic agency (TAB)6 spaces/100m² GFARestaurantIn city centre 5 spaces/100m² GFAIn city centre 5 spaces/100m² GFAIn group centres and local centres 10 spaces/100m² GFA		
Bowling green30 spaces for first green plus 15 spaces/additional greenTennis court5 spaces/courtAny leisure and/or accommodation facility not otherwise specifiedSubject to individual assessmentOvernight camping area1 space plus 1 space/siteParklandSubject to individual assessmentPlace of assembly1 space/1 seatsPublic agency (TAB)6 spaces/100m² GFAPublic transport facilitySubject to individual assessmentRestaurantIn city centre 5 spaces/100m² GFAIn town centres 5 spaces/100m² GFAIn group centres and local centres 10 spaces/100m² GFA		
Plus 15 spaces/additional greenTennis court Any leisure and/or accommodation facility not otherwise specified5 spaces/court Subject to individual assessment accommodation facility not otherwise specifiedOvernight camping area1 space plus 1 space/siteParklandSubject to individual assessmentPlace of assembly1 space/4 seatsPublic agency (TAB)6 spaces/100m² GFAPublic transport facilitySubject to individual assessmentRestaurantIn city centre 5 spaces/100m² GFAIn town centres 5 spaces/100m² GFA up to 500m² GFA, then 10 spaces/100m² GFAIn group centres and local centres 10 spaces/100m² GFA		
Tennis court5 spaces/courtAny leisure and/or accommodation facility not otherwise specifiedSubject to individual assessmentOvernight camping area1 space plus 1 space/siteParklandSubject to individual assessmentPlace of assembly1 space/4 seatsPublic agency (TAB)6 spaces/100m² GFAPublic transport facilitySubject to individual assessmentRestaurantIn city centre 5 spaces/100m² GFAIn town centres 5 spaces/100m² GFA up to 500m² GFA, then 10 spaces/100m² GFAIn group centres and local centres 10 spaces/100m² GFA	bowing green	plus
Any leisure and/or accommodation facility not otherwise specifiedSubject to individual assessmentOvernight camping area1 space plus 1 space/siteParklandSubject to individual assessmentPlace of assembly1 space/4 seatsPublic agency (TAB)6 spaces/100m² GFAPublic transport facilitySubject to individual assessmentRestaurantIn city centre 5 spaces/100m² GFAIn town centres 5 spaces/100m² GFA up to 500m² GFA, then 10 spaces/100m² GFAIn group centres and local centres 10 spaces/100m² GFA	Toppis court	
otherwise specified Overnight camping area1 space plus 1 space/siteParklandSubject to individual assessmentPlace of assembly1 space/4 seatsPublic agency (TAB)6 spaces/100m² GFAPublic transport facilitySubject to individual assessmentRestaurantIn city centre 5 spaces/100m² GFAIn town centres 5 spaces/100m² GFA up to 500m² GFA, then 10 spaces/100m² GFAIn group centres and local centres 10 spaces/100m² GFA		
Overnight camping area1 space plus 1 space/siteParklandSubject to individual assessmentPlace of assembly1 space/4 seatsPublic agency (TAB)6 spaces/100m² GFAPublic transport facilitySubject to individual assessmentRestaurantIn city centre 5 spaces/100m² GFAIn town centres 5 spaces/100m² GFA up to 500m² GFA, then 10 spaces/100m² GFAIn group centres and local centres 10 spaces/100m² GFA		
I space/siteParklandSubject to individual assessmentPlace of assembly1 space/4 seatsPublic agency (TAB)6 spaces/100m² GFAPublic transport facilitySubject to individual assessmentRestaurantIn city centre 5 spaces/100m² GFAIn town centres 5 spaces/100m² GFA up to 500m² GFA, then 10 spaces/100m² GFAIn group centres and local centres 10 spaces/100m² GFA		1 space
ParklandSubject to individual assessmentPlace of assembly1 space/4 seatsPublic agency (TAB)6 spaces/100m² GFAPublic transport facilitySubject to individual assessmentRestaurantIn city centre 5 spaces/100m² GFAIn town centres 5 spaces/100m² GFA up to 500m² GFA, then 10 spaces/100m² GFAIn group centres and local centres 10 spaces/100m² GFA		
Place of assembly1 space/4 seatsPublic agency (TAB)6 spaces/100m² GFAPublic transport facilitySubject to individual assessmentRestaurantIn city centre 5 spaces/100m² GFAIn town centres 5 spaces/100m² GFA up to 500m² GFA, then 10 spaces/100m² GFAIn group centres and local centres 10 spaces/100m² GFA	Parkland	•
Public agency (TAB) 6 spaces/100m ² GFA Public transport facility Subject to individual assessment Restaurant In city centre 5 spaces/100m ² GFA In town centres 5 spaces/100m ² GFA up to 500m ² GFA, then 10 spaces/100m ² GFA In group centres and local centres 10 spaces/100m ² GFA		
Public transport facility Subject to individual assessment Restaurant In city centre 5 spaces/100m² GFA In town centres 5 spaces/100m² GFA up to 500m² GFA, then 10 spaces/100m² GFA In group centres and local centres 10 spaces/100m² GFA	5	
Restaurant In city centre 5 spaces/100m² GFA In town centres 5 spaces/100m² GFA up to 500m² GFA, then 10 spaces/100m² GF In group centres and local centres 10 spaces/100m² GFA		
In town centres 5 spaces/100m ² GFA up to 500m ² GFA, then 10 spaces/100m ² GF In group centres and local centres 10 spaces/100m ² GFA		-
		In town centres 5 spaces/100m ² GFA up to 500m ² GFA, then 10 spaces/100m ² GFA
In all other areas 15 spaces/100m ² GFA		In group centres and local centres 10 spaces/100m ² GFA
Shop 6 spaces/100m ² GFA	Shop	
Tourist facility Subject to individual assessment	Tourist facility	Subject to individual assessment
Zoological facility Subject to individual assessment	Zoological facility	Subject to individual assessment
<u>Note</u>		

'Spaces' refer to 'car parking spaces' unless otherwise stated.

3.5 Industrial zones

3.5.1 Objectives for parking and access in the industrial zones

The location and the nature of Canberra's industrial land areas at Fyshwick, Hume and Mitchell, ensure that the great majority of trips to industrial areas are made by private and commercial vehicles, with public transport catering for only a small proportion of journey to work trips and a low level of customer and visitor travel.

The policies and performance criteria for parking in industrial areas reflect the differing requirements that derive from their particular location and nature, in that they are situated in localities remote from town centres and generally provide for metropolitan scale facilities ranging from bulky goods retailing to offensive industry.

The objectives for the provision of parking and access in industrial zones

Policies areas are to ensure:

a) Amenity

i) no regular overspill of parking occurs on surrounding areas which detracts from the amenity of these areas

b) Safety

- i) no traffic hazards are created by the provision of access and parking facilities for a development
- ii) the safety of all users, especially pedestrians and cyclists, is considered at all times
- iii) the creation of community surveillance of car parking areas by people using neighbouring areas

c) Efficiency

- i) the majority of parking is to be provided on-site and associated with individual developments
- ii) the efficient use of existing and future public parking provision by the consideration of sharing of facilities, wherever possible

d) Access

 safe and efficient access to industrial areas by all users of the area, including business, workers, residents, shoppers and visitors as well as by operational and commercial vehicles

e) Commercial viability

i) the commercial viability of an industrial area is not affected by the inappropriate provision of parking.

3.5.2 Parking provision rates

The parking provision rates for industrial zones are as specified schedule 3.5.5 below.

3.5.3 Calculation of parking provision requirements

The number of parking spaces required is calculated by multiplying the scale of the development by the appropriate parking provision rate.

3.5.4 Location requirements

The following are specific requirements for the location of long stay, short stay and operational parking (ie vehicles used directly as part of the operation within the development, eg fleet cars).

Development	Long stay parking	Short stay parking	Operational parking	Visitor parking
Personal service (commercial sexual service)	On-site (concealed from the road for employee safety)	On-site or within 100m	On-site	On-site or within 100m
All other development in industrial zone	On-site or within 200m	On-site or within 100m	On-site	On-site or within 100m

3.5.5 Schedule of parking provision rates for industrial zones

The parking provision rates for the provision of parking in the industrial zones are set out in the schedule below.

.

Development	Dealling and dealer states for indealation
Development	Parking provision rates for industrial zones
Bulk landscape supplies	Subject to individual assessment
Bulky goods retailing	3 spaces/100m ² GFA
Business agency	6 spaces/100m ² GFA
Car park	1 space/peak shift employee
Child care centre	1 space/centre plus 2 spaces per 15 child care places for employee parking plus
	visitor parking as follows: 2 spaces : < 30 child care places 3 spaces : 30-59 child care places 4 spaces : 60-90 child care places
	plus 1 pick-up/set-down bay per 10 child care places
Club	15 spaces/100m ² GFA
Communications facility	1 space/peak shift employee
Community activity centre	4 spaces/100m ² GFA
Defence installation	Subject to individual assessment
Drink establishment	15 spaces/100m ² GFA
Educational establishment	4 spaces/10 students
Emergency services facility	1 space/peak shift employee
Financial establishment	6 spaces/100m ² GFA
Freight transport facility	Subject to individual assessment
Funeral parlour	2 spaces/100m ² GFA excluding chapel area plus 1 space/4 chapel seats
General industry	2 spaces/100m ² GFA
Hazardous industry	1 space/peak shift employee
Hazardous waste facility	1 space/peak shift employee
Health facility	3 spaces/practitioner
Incineration facility	1 space/peak shift employee

Parking provision rates for industrial zones

Develo	pment
00000	princine

•	
Indoor recreation facility	
Basketball, netball	20 spaces/court
Skating rink, swimming pool	10 spaces/100m ² of actual pool or rink area
Squash courts	2 spaces/court
Fitness centre, gymnasium	2 spaces/100m ² GFA
Industrial trades	2 spaces/100m ² GFA
Light industry	2 spaces/100m ² GFA
Liquid fuel depot	1 space/peak shift employee
MAJOR UTILITY INSTALLATION	Subject to individual assessment
Municipal depot	1 space/peak shift employee
Offensive industry	1 space/peak shift employee
Office	2.5 spaces/100m ² GFA
Parkland	Subject to individual assessment
Personal services	4 spaces/100m ² GFA
Place of worship	1 space/4 seats
Plant and equipment hire establishment	2 spaces/100m ² GFA
Produce market	15 spaces/100m ² GFA
Public agency	4 spaces/100m ² GFA
Railway use	Subject to individual assessment
Recyclable materials collection	1 space
Recycling facility	1 space/peak shift employee
Restaurant	15 spaces/100m ² GFA
Scientific research establishment	2.5 spaces/100m ² of office and laboratory space plus individual assessment of provision for other activities
Service station	6 spaces/service bay plus 4 spaces/100m ² of shop area
Shop	4 spaces/100m ² GFA
Store	2 spaces/100m ² GFA
Transport depot	Subject to individual assessment
Vehicle sales	6 spaces/service bay
	plus
V starin an cha an ital	6 spaces/100m ² of sales area
Veterinary hospital	3 spaces/100m ² GFA
Warehouse	1 space/100m ² GFA plus
	2.5 spaces/100m ² GFA of office space
Waste transfer station	1 space/peak shift employee

'Spaces' refer to 'car parking spaces' unless otherwise stated.

3.6 Community facility zone

3.6.1 Objectives for community facility zone

The community facility zone applies to a variety of areas both within centres and in diverse locations spread throughout the metropolitan area. Zones include schools, community centres, hospitals and health facilities, cultural facilities and some specific forms of supported accommodation. Travel associated with the community facilities zone therefore covers a range of purposes including the journey to work or school, personal business and recreation.

Mode of travel varies considerably with the prevalent functions of these facilities and their location, and while the majority of travel is by private car, public transport, walking and cycling also make up a significant proportion of trips. Ready access to public transport is often particularly important because of the absence of viable alternatives for the users of the facilities.

The objectives for the provision of parking and access in the community facility zone are to ensure:

a) Amenity

- the amenity of neighbouring uses and areas is not unacceptably affected by the provision of parking and access for the operation of facilities, particularly in terms of noise, traffic, parking and privacy
- ii) no regular overspill of parking occurs which uses kerbside or other parking in surrounding residential streets

b) Safety

- i) no traffic hazards are created by the provision of access and parking facilities for a development; the safety of all users, especially pedestrians and cyclists, is considered
- ii) the safety of all users, especially pedestrians and cyclists, is considered
- iii) the creation of community surveillance of car parking areas by people using neighbouring areas

c) Efficiency

- i) provision of parking and access for the efficient use of sites consistent with the multi use and co-location of facilities
- ii) adequate supply of parking for the level of demand generated by the development
- iii) commercial vehicles delivering or collecting goods are accommodated
- iv) the parking demand of visitors to the development is catered for on-site consistent with the level of public transport accessibility and other parking opportunities in the vicinity

d) Access

- i) safe and efficient access by all users, including operational and commercial vehicles
- ii) adequate set-down and pick-up points are provided for users
- iii) commuter parking needs of occupiers of the development are accommodated on-site consistent with the level of public transport accessibility and other parking opportunities in the vicinity
- iv) all other parking needs of visitors and commuters are met in appropriate off-site locations
- v) access for emergency vehicles to be provided for health and aged care facilities.

3.6.2 Parking provision rates

The parking provision rates for development in the community facility zone are specified in schedule 3.6.5 below.

3.6.3 Calculation of parking provision requirements

The number of parking spaces required for a particular development is determined by multiplying the scale of the development by the appropriate parking provision rate.

3.6.4 Locational requirements

The following are specific requirement for the location of long stay, short stay and operational parking (ie. vehicles used directly as part of the operation within the development).

Development	Long stay parking	Short stay parking	Operational parking	Visitor parking
Residential Use	On-site	On-site or within 100m	On-site	On-site or within 100m
All other development in community facility zone	Within 200m	On-site or within 100m	On-site	On-site or within 100m

3.6.5 Schedule of parking provision rates for community facility zone

The parking provision rates for the provision of parking in the community facility zone is set out in the schedule below.

Development	Parking provision rates for community facility zone
Child care centre	1 space/centre plus 2 spaces per 15 child care places for employee parking plus visitor parking as follows: 2 spaces : < 30 child care places 3 spaces : 30-59 child care places 4 spaces : 60-90 child care places plus
Community activity centre	1 pick-up/set-down bay per 10 child care places 4 spaces/100m ² GFA
Community theatre	1 space/4 seats
Corrections facility	Subject to individual assessment
Cultural facility	2 spaces/100m ² GFA
Educational establishment	
Pre-school, primary & high schools	0.8 spaces/10 students <i>plus</i> 0.4 set-down/pick-up spaces/10 students
Secondary college	1.8 spaces/10 students plus 0.2 set-down/pick-up spaces/10 students
Tertiary institution, college	Subject to individual assessment specialist
Emergency services facility	1 space/peak shift employee
Health facility	4 spaces/practitioner
Hospital	0.8 spaces/peak shift employee plus 1.3 spaces/bed
Parkland	Subject to individual assessment
Place of worship	1 space/20 seats within city centre 1 space/10 seats within town and group centres 1 space/4 seats all other areas
Religious associated use	Subject to individual assessment

Development	Parking provision rates for Industrial Zone
Residential care accommodation	0.25 spaces/bed or accommodation unit
	plus 1
	1 space/staff residential unit
	plus 1 anna (ann anaidemt a ach abitt annalana
	1 space/non-resident peak shift employee
Retirement village	1 space/self-care unit
	plus
	1 space/per four hostel or nursing home units or beds
	plus
	1 space/staff residential unit
	plus
	0.5 spaces/non-resident peak shift employee
Special dwelling	1 space/resident employee
5	plus
	1 space/peak shift non-resident employee
	plus
	1 space/operational vehicle
	plus
	1 visitor space
Veterinary hospital	3.5 spaces/100m ² GFA

<u>Note</u>

'Spaces' refer to 'car parking spaces' unless otherwise stated.

3.7 Restricted access recreation zone

3.7.1 Objectives for parking and access in the restricted access recreation zone

Land uses under the restricted access recreation zone are predominantly outdoor recreation, but also include a range of related accommodation and club developments. The nature and location of these facilities is such that private vehicle use accounts for the vast majority of associated travel, except for a small number of more centrally located developments such as swimming pools and major sports grounds.

The objectives for the provision of parking and access in the restricted access recreation zone are to ensure:

a) Amenity

- i) the amenity of neighbouring uses and areas is not unacceptably affected by the provision of parking and access for the operation of facilities, particularly in terms of noise, traffic, parking and privacy
- ii) no regular overspill of parking occurs which uses kerbside or other parking in surrounding residential streets

b) Safety

- i) no traffic hazards are created by the provision of access and parking facilities for a development
- ii) the safety of all users, especially pedestrians and cyclists, is considered
- iii) the creation of community surveillance of car parking areas by people using neighbouring areas

c) Efficiency

- i) provision of parking and access for the efficient use of sites consistent with the multi-use and co-location of facilities
- ii) adequate supply of parking for the level of demand generated by the development
- iii) commercial vehicles delivering or collecting goods are accommodated
- iv) the parking demand of visitors to the development is catered for on-site consistent with the level of public transport accessibility and other parking opportunities in the vicinity

d) Access

- i) safe and efficient access by all users, including operational and commercial vehicles
- ii) adequate set-down and pick-up points are provided for users
- iii) commuter parking needs of occupiers of the development are accommodated on-site consistent with the level of public transport accessibility and other parking opportunities in the vicinity
- iv) all other parking needs of visitors and commuters are met in appropriate off-site locations
- v) access for emergency vehicles to be provided for health and aged care facilities.

3.7.2 Parking provision rates

The parking provision rates for the restricted access recreation zone are set out in schedule 3.7.5 below.

3.7.3 Calculation of parking provision requirements

The number of parking spaces required for a particular development is determined by multiplying the scale of the development by the appropriate parking provision rate.

3.7.4 Locational requirements

The following are specific requirements for the location of long stay, short stay and operational parking (ie. vehicles used directly as part of the operation within the development).

Development	Long stay parking	Short stay parking	Operational parking	Visitor parking
All development in the restricted access recreation zone	On-site or within 200m	On-site or within 200m	On-site	On-site or within 200m

3.7.5 Schedules of parking provision rates for restricted access recreation zone

The parking provision rates for the provision of parking in the restricted access recreation zone are set out in the schedule below.

	Schedule 7 -	Restricted	access	recreation	zone
--	--------------	------------	--------	------------	------

Development	Parking provision rates for restricted access recreation zone
Aquatic recreation facility	Subject to individual assessment
Car park	1 space/peak shift employee
Child care centre	1 space/centre Plus 2 spaces per 15 child care places for employee parking plus visitor parking as follows: 2 spaces : < 30 child care places 3 spaces : 30-59 child care places 4 spaces : 60-90 child care places plus 1 pick-up/set-down bay per 10 child care places
Club	15 spaces/100m ² GFA
Community activity centre	4 spaces/100m ² GFA
Educational establishment Pre-school, primary & high school Secondary college Tertiary institution, specialist college	Subject to individual assessment
Equestrian facility	Subject to individual assessment
Guest house	0.5 spaces/employee
	plus 1 space/guestroom
Hotel	1 space/2 employees plus 1 space/guest room or unit for establishments of up to 36 units OR 25 spaces plus 0.3 spaces/guest room or unit for establishments of more than 36 units plus 10 spaces/100m ² GFA of bars and function rooms plus 1 space/10 restaurant seats plus 3 spaces/100m ² of retail space
Indoor recreation facility Basketball, netball Skating rink, swimming pool Squash courts Fitness centre, gymnasium Motel	25 spaces/court 20 spaces/100m ² of actual pool or rink area 2 spaces/court 3.5 spaces/100m ² GFA As per Hotel
IVIULEI	As her Linger

Development	Restricted access recreation zone
Outdoor recreation facility	
Skating rink, swimming pool	20 spaces/100m ² of actual pool or rink area
Bowling green	30 spaces for first green
	plus
	15 spaces/additional green
Tennis court	2 spaces/court
Any other permitted land use not specified	Subject to individual assessment
Parkland	Subject to individual assessment
Playing field	Subject to individual assessment
Public agency (Totalisator Agency Board (TAB))	6 spaces/100m ² GFA

Note

'Spaces' refer to 'car parking spaces' unless otherwise stated.

3.8 Services zone

3.8.1 Objectives for services zone

The services zone allows for the development of essential services and transport facilities such as high voltage power lines, cemeteries, railway facilities and the Inter-Town Public Transport (IPT) route where it is not contained within road reserves. Associated travel is therefore primarily by employees working at or servicing the sites or by users of such facilities as freight depots or recycling facilities.

The objectives for the provision of parking and access in the services zone are to ensure:

a) Amenity

i) no regular overspill of parking occurs on surrounding areas which detracts from the amenity of these areas

b) Safety

- i) no traffic hazards are created by the provision of access and parking facilities for the operations of municipal services development
- ii) the safety of all users, especially pedestrians and cyclists, is considered
- iii) the creation of community surveillance of car parking areas by people using neighbouring areas

c) Efficiency

- i) the majority of parking is to be provided onsite and associated with individual developments
- ii) the efficient use of existing and future public parking provision by the consideration of sharing of facilities, wherever possible

d) Access

i) safe and efficient access to municipal services developments by all users of the area, including business, workers and visitors as well as by operational and commercial vehicles.

3.8.2 Parking provision rates

The parking provision rates for the services zone are stated in schedule 3.8.5 below.

3.8.3 Calculation of parking provision requirements

The number of parking spaces required for a particular development is determined by multiplying the scale of the development by the appropriate parking provision rate.

3.8.4 Locational requirements

The following are specific requirements for the location of long stay, short stay and operational parking (ie. vehicles used directly as part of the operation within the development).

Development	Long stay parking	Short stay parking	Operational parking	Visitor parking
All zones in the services zone	On-site	On-site	On-site	On-site

3.8.5 Schedules of parking provision rates for services zone

The parking provision rates for the provision of parking in the services zone are set out in the schedule below.

Schedule 8 Services zone

Development	Parking Provision Rates for Services Zone
Cemetery	Subject to individual assessment
Communications facility	1 space/peak shift employee
Emergency services facility	1 space/peak shift employee
Freight transport facility	Subject to individual assessment
Hazardous waste facility	1 space/peak shift employee
Incineration facility	1 space/peak shift employee
Land fill site	Subject to individual assessment
MAJOR UTILITY INSTALLATION	Subject to individual assessment
Municipal depot	1 space/peak shift employee
Public transport facility	Subject to individual assessment
Railway use	Subject to individual assessment
Recyclable materials collection	1 space
Recycling facility	1 space/peak shift employee
Store	2 spaces/100m ² GFA
Transport depot	Subject to individual assessment
Waste transfer station	1 space/peak shift employee

Note

'Spaces' refer to 'car parking spaces' unless otherwise stated.

3.9 Other zones

This section applies to the provision of parking and vehicular access to land in all other Zones under the Territory Plan comprising:

Urban open space Broadacre Rural Hills, ridges and buffer areas River corridor Mountains and bushland Transport

3.9.1 Objectives for all other zones

The objectives for the provision of access and parking in all other zones are to ensure:

a) Amenity

i) the amenity of surrounding areas is not unacceptably affected by the provision of parking and access as part of the operation of these areas

b) Safety

- i) no traffic hazards are created by the provision of access and parking for a development
- ii) the safety of all users, especially pedestrians and cyclists, is considered at all times

c) Efficiency

- i) adequate supply of parking for the level of demand generated by the development
- ii) all demand can be adequately catered for by the on-site provision of parking

d) Access

i) the safe and efficient access for all users of the area, including for operational and commercial vehicles.

3.9.2 Parking provision rates

The parking provision rates for development under these zones are set out in schedule 3.9.5 below.

3.9.3 Calculation of parking provision requirements

The number of parking spaces required for a particular development is determined by multiplying the scale of the development by the appropriate parking provision rate.

3.9.4 Locational requirements

The following are specific requirements for the location of long stay, short stay and operation parking.

Development	Long stay parking	Short stay parking	Operational parking	Visitor parking
Under all other zones	On-site or within 200m	On-site	On-site	On-site

3.9.5 Schedules of parking provision rates for all other zones

The parking provision rate for the provision of parking in the urban open space, broadacre, rural, hills, ridges and buffer areas, river corridor, mountains and bushland and transport are set out in the Schedule below.

Schedule 9 – Other zones

Development	Parking provision rates for other zones
Agriculture	Subject to individual assessment
Animal care facility	Subject to individual assessment
Animal husbandry	Subject to individual assessment
Aquatic recreation facility	Subject to individual assessment
Carvan park / camping ground	2.5 spaces/100m ² of office space plus 0.25 visitors spaces/site or unit

Development	Parking provision rates for other zones
Car park	1 space per peak shift employee
Cemetery	Subject to individual assessment
Communications facility	1 space/peak shift employee
Community activity centre	4 spaces/100m ² GFA
Corrections facility	Subject to individual assessment
Defence installation	Subject to individual assessment
Educational establishment Pre-school, primary & high schools Secondary college Tertiary institution, Specialist college	Subject to individual assessment
Emergency services facility	1 space/peak shift employee
Equestrian facility	Subject to individual assessment
Group or organized camp	Subject to individual assessment
Health facility	4 spaces/practitioner
Land management facility	Subject to individual assessment
Major service conduits	Subject to individual assessment
MAJOR UTILITY INSTALLATION	Subject to individual assessment
Municipal depot	1 space/peak shift employee
Nature conservation area	Subject to individual assessment
Outdoor education establishment Outdoor recreation facility Skating rink, swimming pool Bowling green	Subject to individual assessment 20 space/100m ² of actual pool or rink area 30 spaces for first green plus 15 spaces/additional green
Tennis court Other Overnight camping	5 spaces/court Subject to individual assessment 1 space plus 1 spaces/site
Parkland	Subject to individual assessment
Pedestrian plaza	Subject to individual assessment
Place of worship	1 space/4 seats
Plantation forestry	Subject to individual assessment
Playing field	Subject to individual assessment
Public transport facility	Subject to individual assessment
Road	No requirements
Scientific research establishment	2.5 space/100m ² of office and laboratory space plus Individual assessment of provision for other activities
Residential care accommodation	0.25 spaces/bed or accommodation unit plus 1 space/staff residential unit
	plus 1 space/non-resident peak shift employee

Development	Parking provision rates for other zones
Stock/sale yard	Subject to individual assessment
Tourist facility	Subject to individual assessment
Transport depot	Subject to individual assessment
Veterinary hospital	3.5 spaces/100m ₂ GFA
Woodlot	Subject to individual assessment
<u>Note</u>	

'Spaces' refer to 'car parking spaces' unless otherwise stated.