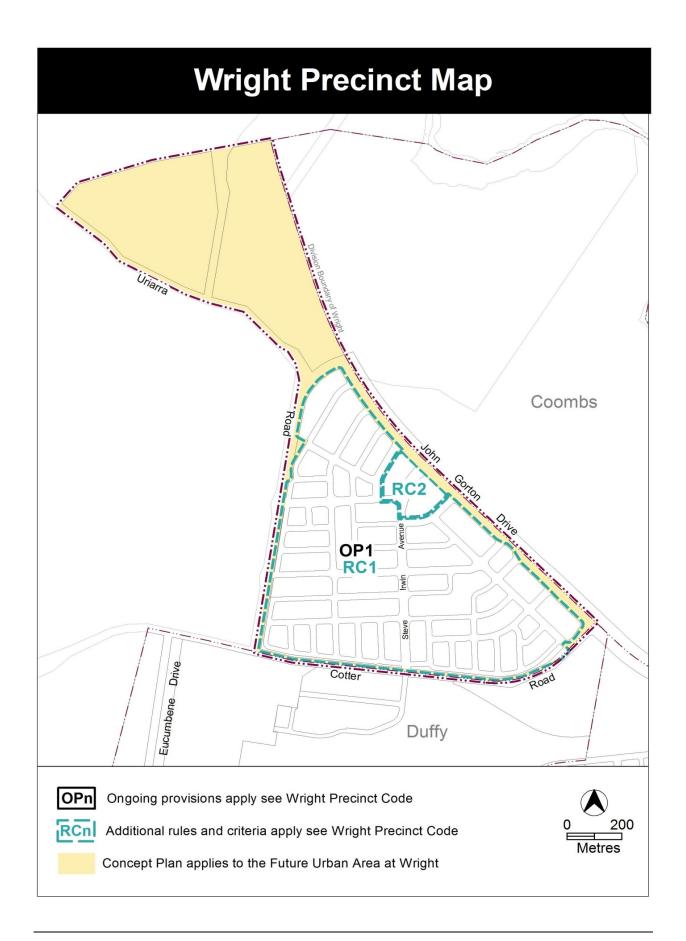


# Wright Precinct Map and Code

Effective: 15 January 2014





# Wright Precinct Code

### **Contents**

Introduction		3
Additional Rule	es and Criteria	5
RC1 - Resident	tial use area	5
Element 1:	Buildings	5
Element 2:	Building envelope	6
Element 3:	Access	8
Element 4:	Amenity	8
RC2 – Mixed us	se area	9
Element 5:	Mixed use buildings	9
Other ongoing	provisions	10
OP1 – Wright re	esidential area 1	10
Figures		
Figure 1 Building	g heights	5
Figure 2 Typical	Building Envelope	7
Figure 3 Wright	residential area 1	10

 $\label{lem:authorised} \mbox{Authorised by the ACT Parliamentary Counsel-also accessible at www.legislation.act.gov.au}$ 

## Introduction

#### Name

The name of this code is the Wright Precinct Code.

### **Application**

The code applies to the Division of Wright.

#### **Purpose**

This code provides additional planning, design and environmental controls for specific areas or blocks and may also contain references to provisions in other codes.

In conjunction with other relevant codes it will be used by the *Authority* to assess development applications and offer guidance to intending applicants in designing development proposals and preparing development applications.

#### Structure

This code contains additional rules and/or criteria for particular blocks or parcels identified as areas RCn on the precinct map, to be read in conjunction with the relevant development code. It may also contain sub-parts.

Each element has one or more rules and, unless the respective rule is mandatory, each rule has an associated criterion. Rules provide quantitative, or definitive, controls. By contrast, criteria are chiefly qualitative in nature.

In some instances rules are mandatory. Such rules are accompanied by the words "This is a mandatory requirement. There is no applicable criterion." Non-compliance with a mandatory rule will result in the refusal of the development application. Conversely, the words "There is no applicable rule" is found where a criterion only is applicable.

#### **Code hierarchy**

Under the *Planning and Development Act 2007*, where more than one type of code applies to a development, the order of precedence if there is inconsistency of provisions between codes is: precinct code, development code and general code.

If more than one precinct code applies to the site, the most recent precinct code takes precedence to the extent of any inconsistency.

#### **Definitions**

Defined terms, references to legislation and other documents are italicised.

Definitions of terms used in this code are listed in part 13 of the Territory Plan or, for terms applicable only to this code, associated with the respective rule.

Acronyms

EPA ACT Environment Protection Authority

ESA ACT Emergency Services Agency

ESDD ACT Environment and Sustainable Development Directorate

NCA National Capital Authority

P&D Act Planning and Development Act 2007

TAMS ACT Territory and Municipal Services Directorate

# **Additional Rules and Criteria**

This part applies to blocks and parcels identified in the Wright Precinct Map (RCn). It should be read in conjunction with the relevant zone development code and related codes.

### RC1 - Residential use area

This part applies to blocks and parcels identified in area RC1 shown on the Wright Precinct Map.

### **Element 1: Buildings**

Rules	Criteria
1.1 Minimum number of storeys	
R1	
This rule applies to area a in Figure 1.	This is a mandatory requirement. There is no
Buildings facing John Gorton Drive have a minimum building height of 3 storeys.	applicable criterion.
All other buildings have a minimum building height of 2 storeys.	

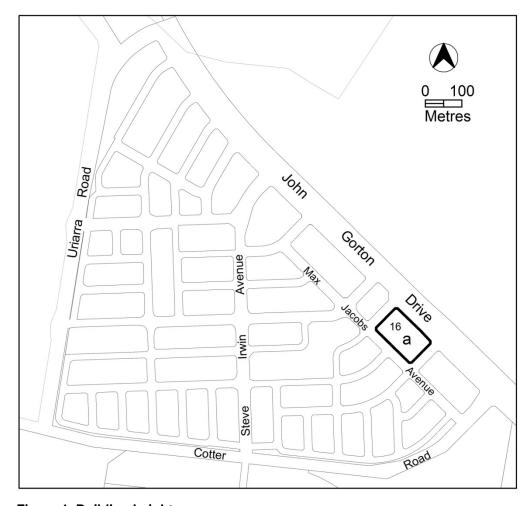


Figure 1 Building heights

Element 2: Building envelope

Rules	Criteria	
2.1 Building envelope – residential buildings with three storeys or fewer		
This rule applies to single dwelling housing or multi unit housing with three storeys or fewer.  Buildings are sited wholly within the building envelope formed by projecting planes over the subject <i>block</i> comprising lines projected at 45° to the horizontal from an infinite number of points on a line of infinite length 3.5m above each side and rear boundary, except for <i>north facing boundaries</i> of adjoining <i>residential blocks</i> , which are dealt with by the next rule.  Refer Figure 2.	Buildings achieve all of the following:  a) consistency with the desired character  b) reasonable levels of privacy for dwellings on adjoining residential blocks and their associated private open space	
R3 Buildings are sited wholly within the building envelope formed by projecting planes over the subject <i>block</i> comprising lines projected at X° to the horizontal from an infinite number of points on a line of infinite length 1.8m above the <i>north facing boundary</i> or boundaries of an adjoining <i>residential block</i> . X° is the apparent sun angle at noon on the winter solstice. For the purposes of this rule values for X are given in Table 1.  Refer Figure 2.  Note: for the purposes of R2, R3, Table 1 and Figure 2, <i>northern boundary</i> means a boundary of a <i>block</i> where a line drawn perpendicular to the boundary outwards is oriented between 45° west of north and 45° east of north.	This is a mandatory requirement. There is no applicable criterion	

Table 1 – Apparent sun angle (X) at noon on the winter solstice (21 June)

Aspect of northern boundary or north facing window  (bearing of line drawn perpendicular to the boundary or window)	Angle (X)
North 0° to <10° East	32°
North 0° to <10° West	
North 10° to <20° East	35°
North 10° to <20° West	

NI2008-27

North 20° to <30° East	37°
North 20° to-<30° West	
North 30° to<40° East	39°
North 30° to <40° West	
North 40° to 45° East	41°
North 40° to 45° West	

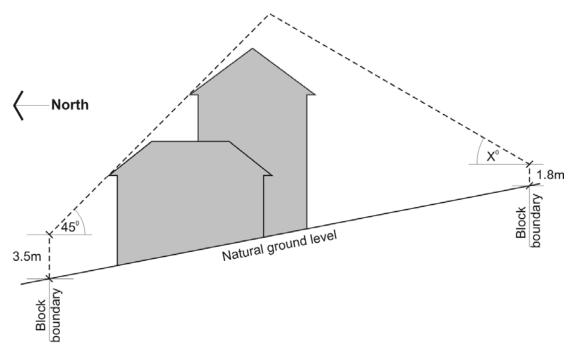


Figure 2 Typical Building Envelope

Note: height of building and boundary setback provisions also apply

Effective: 15 January 2014

### **Element 3: Access**

Rules	Criteria
3.1 Vehicular access	
R4	
No direct vehicular access is permitted to or from residential blocks abutting Uriarra Road.	This is a mandatory requirement. There is no applicable criterion.

### **Element 4: Amenity**

Rules	Criteria
4.1 Boundaries between multi-unit residential and open space	
	C5
There is no applicable rule.	This criterion applies to urban blocks (other than single residential blocks) which have a common boundary with a block(s) within the PRZ1 Urban Open Space Zone
	The common boundary between urban blocks (other than single residential block) and urban open space and/or a river corridor achieves all of the following:
	a) ease of access to urban open space corridors
	b) surveillance of urban open space corridors
	c) avoidance of rear boundary fencing
	d) ground floor dwellings address to urban open space where there is no edge street.

# RC2 – Mixed use area

This part applies to blocks and parcels identified in area RC2 shown on the Wright Precinct Map.

### **Element 5: Mixed use buildings**

Rules	Criteria
5.1 Building heights	
R6	
Buildings at the junction of John Gorton Drive and Steve Irwin Avenue have a minimum building height of 3 storeys.	This is a mandatory requirement. There is no applicable criterion.
	C7
There is no applicable rule.	Buildings at the junction of John Gorton Drive and Steve Irwin Avenue, and fronting Steve Irwin Avenue, are designed to be adaptable for commercial use.
Rules	Criteria
5.2 Built form	
R8	
Buildings at the junction of John Gorton Drive and Steve Irwin Avenue address both of these roads.	This is a mandatory requirement. There is no applicable criterion.

Effective: 15 January 2014

# Other ongoing provisions

This part applies to blocks and parcels identified as ongoing provisions (OPn) in the Wright Precinct Map. It should be read in conjunction with the relevant zone development code and related codes.

## OP1 – Wright residential area 1

This part applies to blocks and parcels identified in area OP1 shown on the Wright Precinct Map.

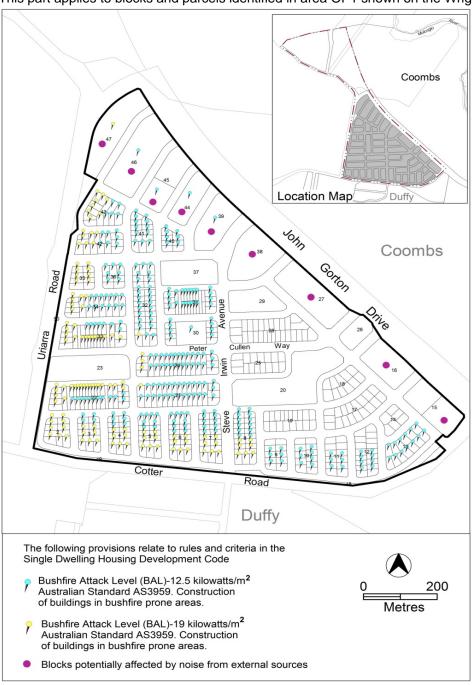


Figure 3 Wright residential area 1