



Environment and Sustainable Development

Casey Precinct Map and Code

NI2008-27

10.1 Suburb Precinct Maps and Codes

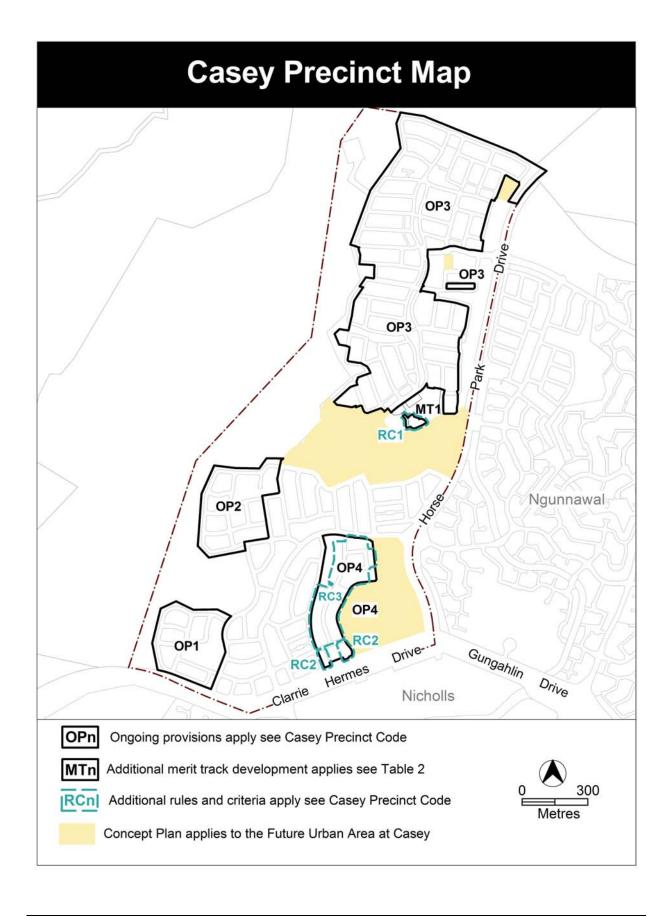
Effective: 18 March 2014

Authorised by the ACT Parliamentary Counsel-also accessible at www.legislation.act.gov.au

This page is intentionally blank.

10.1 Suburb Precinct Maps and Codes

Effective: 18 March 2014



Assessment Tracks

The following tables identify the additional prohibited development and additional merit track development for blocks and parcels shown in the Casey Precinct Map (identified as PDn or MTn). Development that is exempt from requiring development approval, other prohibited development and the minimum assessment track applicable to each development proposal is set out in the relevant zone development table.

The following table constitutes part of the relevant zone development table.

Additional merit track development that may be approved subject to assessment		
Suburb precinct map label	Zone	Development
MT1	CZ5	craft workshop drink establishment indoor entertainment facility tourist resort

Table 2 – Additional merit track development

Casey Precinct Code

Contents

Introduction		.4	
Additional rules	and criteria	6	
RC1 – Mixed Us	e Commercial Development	.6	
Element 1:	Use 1.1 Ground floor use 1.2 Ground floor use – floor area limit	.6	
Element 2:	Buildings 2.1 Number of storeys		
RC2 – Resident	ial	.8	
Element 1:	Building and site controls 1.1 Number of storeys 1.2 Setbacks	.8	
Element 2:	Environment 1 2.1 Planting zone 1		
RC3 – Resident	ial1	1	
Element 3:	Maximum Building Zone 1 3.1 Integrated Dwelling Design 1		
Other ongoing	provisions1	2	
OP1 – Casey re	sidential area 11	2	
OP2 – Casey residential area 213			
OP3 – Casey residential area 314			
OP4 – Casey re	OP4 – Casey residential area 415		

Figures

Figure 1	Building Controls	9
Figure 2	Maximum Building Zone	.11
Figure 3	Casey residential area 1	.12
Figure 4	Casey residential area 2	.13
Figure 5	Casey residential area 3	.14
Figure 6	Casey residential area 4	.15

Introduction

Name

The name of this code is Casey Precinct Code.

Application

The code applies to the Division of Casey.

Purpose

This code provides additional planning, design and environmental controls for specific areas or blocks and may also contain references to provisions in other codes.

In conjunction with other relevant codes it will be used by the *Authority* to assess development applications and offer guidance to intending applicants in designing development proposals and preparing development applications.

Structure

This code contains additional rules and/or criteria for particular blocks or parcels identified as areas RCn on the precinct map, to be read in conjunction with the relevant development code. It may also contain sub-parts.

Each element has one or more rules and, unless the respective rule is mandatory, each rule has an associated criterion. Rules provide quantitative, or definitive, controls. By contrast, criteria are chiefly qualitative in nature.

In some instances rules are mandatory. Such rules are accompanied by the words "This is a mandatory requirement. There is no applicable criterion." Non-compliance with a mandatory rule will result in the refusal of the development application. Conversely, the words "There is no applicable rule" is found where a criterion only is applicable.

Code hierarchy

Under the *Planning and Development Act 2007*, where more than one type of code applies to a development, the order of precedence if there is inconsistency of provisions between codes is: precinct code, development code and general code. If more than one precinct code applies to the site, the most recent precinct code takes precedence to the extent of any inconsistency.

Definitions

Defined terms, references to legislation and other documents are italicised. Definitions of terms used in this code are listed in part 13 of the Territory Plan or, for terms applicable only to this code, associated with the respective rule.

Acronyms

ACTPLA	Planning and Land Authority within the ACT Environment and Sustainable Development Directorate
EPA	ACT Environment Protection Authority
ESA	ACT Emergency Services Agency
ESDD	ACT Environment and Sustainable Development Directorate
NCA	National Capital Authority
P&D Act	Planning and Development Act 2007
TAMS	ACT Territory and Municipal Services Directorate

Additional rules and criteria

This part applies to blocks and parcels identified in the Casey Precinct Map (RCn). It should be read in conjunction with the relevant zone development code and related codes.

RC1 – Mixed Use Commercial Development

This part applies to blocks and parcels identified in area RC1 shown on the Casey Precinct Map.

Rul	es	Criteria
1.1	Ground floor use	
R1		C1
One or more of the following uses are not permitted above the ground floor:		Noise generating uses are located to minimise impacts on residential or commercial
a)	COMMUNITY USE	accommodation.
b)	craft workshop	
c)	indoor entertainment facility	
d)	indoor recreation facility	
e)	NON RETAIL COMMERCIAL USE	
f)	restaurant	
g)	SHOP	
1.2	Ground floor use – floor area limit	
R2		C2
	ere development includes one or more of the wing:	The scale of leisure, recreation, community and commercial activities included with multi unit
a)	COMMUNITY USE	housing development achieves all of the following:
b)	craft workshop	a) ancillary to RESIDENTIAL USE
c)	indoor entertainment facility	b) services the local residents only
d)	indoor recreation facility	
e)	NON RETAIL COMMERCIAL USE	
f)	Restaurant	
g)	SHOP	
	maximum <i>gross floor area</i> per establishment enancy is 200 m ²	

Element 2: Buildings

Rules	Criteria
2.1 Number of storeys	
R3	C3
The maximum number of <i>storeys</i> is 3.	Buildings achieve all of the following:
	a) compatibility with the <i>desired character</i>
	b) reasonable solar access to <i>dwellings</i> on adjoining <i>residential blocks</i> and their associated <i>private open space</i>
	The maximum number of storeys is 4.

RC2 – Residential

This part applies to blocks and parcels identified in area RC2 shown on the Casey Precinct Map.

Rules	Criteria	
1.1 Number of storeys		
R4	C4	
The minimum number of storeys is 2 for blocks	Buildings achieve all of the following:	
as indicated in Figure 1.	a) compatibility with the desired character	
	b) reasonable solar access to <i>dwellings</i> on adjoining <i>residential blocks</i> and their associated <i>private open space</i>	
1.2 Setbacks		
R5		
Mandatory build to boundary for blocks as indicated in Figure 1.	This is a mandatory requirement. There is no applicable criterion.	
R6		
Maximum depth of 15m from front street boundary for blocks as indicated in Figure 1.	This is a mandatory requirement. There is no applicable criterion.	
R7		
Maximum depth of 15.5m from adjoining open space boundary for blocks as indicated in Figure 1.	This is a mandatory requirement. There is no applicable criterion.	
R8		
Maximum wall length of 12 metres for blocks as indicated in Figure 1.	This is a mandatory requirement. There is no applicable criterion.	

Element 1: Building and site controls

Rules	Criteria
R9	
A front setback from the open space boundary of minimum 5m applies to blocks as indicated in Figure 1.	This is a mandatory requirement. There is no applicable criterion.
R10	
A front setback of minimum 6m and maximum 7m applies to blocks as indicated in Figure 1.	This is a mandatory requirement. There is no applicable criterion.

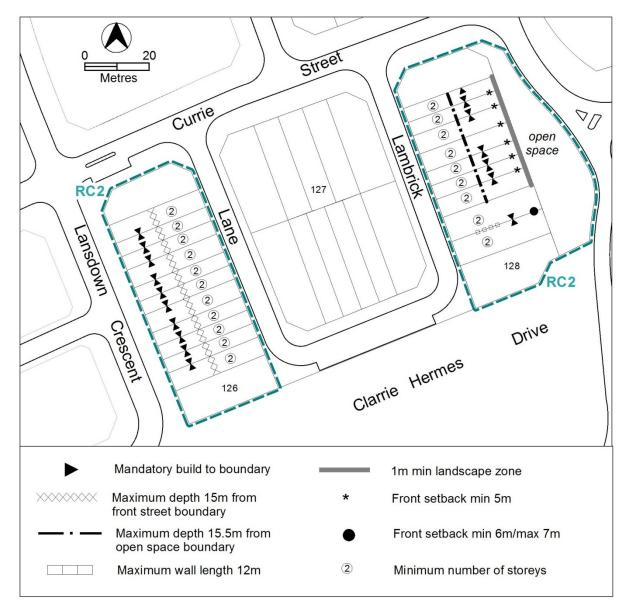


Figure 1 Building Controls

NI2008-27

10.1 Suburb Precinct Maps and Codes Casey Precinct Map and Code Effective: 18 March 2014

Rules	Criteria
2.1 Planting zone	
R11	
1 metre minimum landscape zone for blocks indicated in Figure 1.	This is a mandatory requirement. There is no applicable criterion.

RC3 – Residential

This part applies to blocks and parcels identified in area RC3 shown on the Casey Precinct Map.

Rules	Criteria
3.1 Integrated Dwelling Design	
R12	C12
Dwellings are designed and sited within the maximum building zone as shown in Figure 2 and any specified height limits as shown in Figure 1. Note: All dwellings are to be designed and sited in accordance with all relevant requirements of the Single Dwelling Housing Development Code.	Dwellings are designed and sited in an integrated manner to achieve passive solar efficiency and direct solar access to principal private open space of the subject and adjoining blocks.

Element 3: Maximum Building Zone



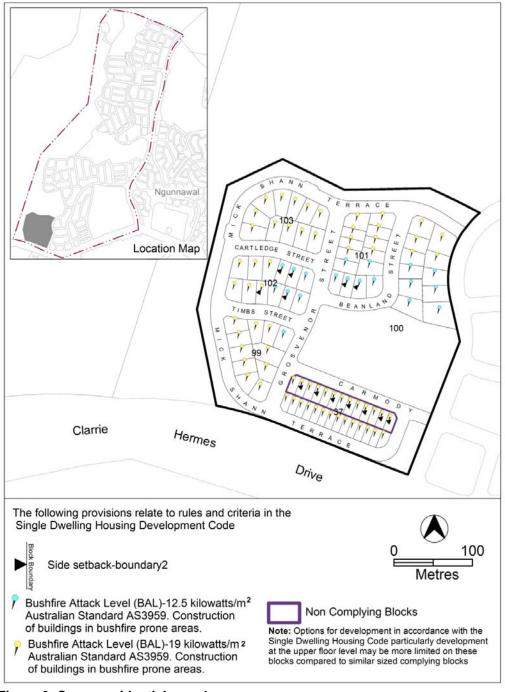
Figure 2 Maximum Building Zone

Other ongoing provisions

This part applies to blocks and parcels identified as ongoing provisions (OPn) in the Casey Precinct Map. It should be read in conjunction with the relevant zone development code and related codes.

OP1 – Casey residential area 1

This part applies to blocks and parcels identified in area OP1 shown on the Casey Precinct Map.





page 12

10.1 Suburb Precinct Maps and Codes Casey Precinct Map and Code Effective: 18 March 2014 NI2008-27

Authorised by the ACT Parliamentary Counsel-also accessible at www.legislation.act.gov.au

OP2 – Casey residential area 2

This part applies to blocks and parcels identified in area OP2 shown on the Casey Precinct Map.

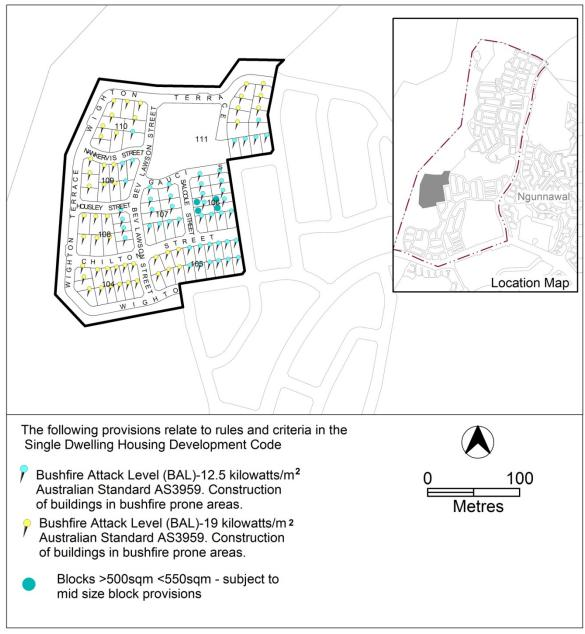


Figure 4 Casey residential area 2

OP3 – Casey residential area 3

This part applies to blocks and parcels identified in area OP3 shown on the Casey Precinct Map.



Figure 5 Casey residential area 3

page 14

10.1 Suburb Precinct Maps and Codes Casey Precinct Map and Code Effective: 18 March 2014

NI2008-27

OP4 – Casey residential area 4

This part applies to blocks and parcels identified in area OP4 shown on the Casey Precinct Map.

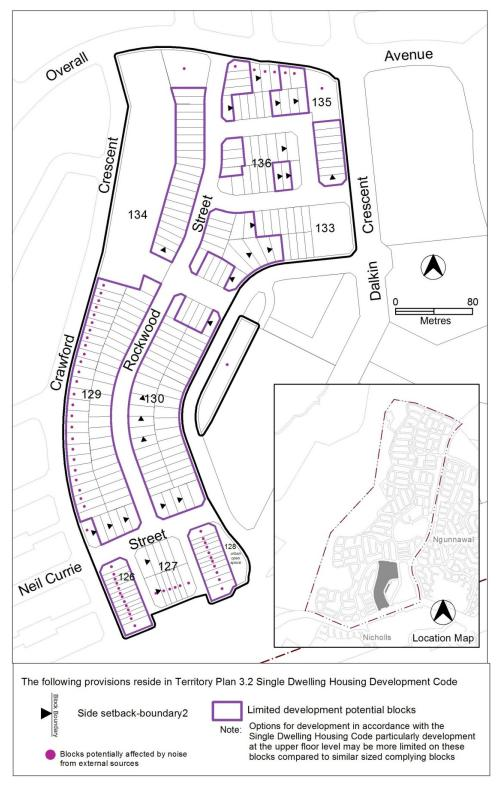


Figure 6 Casey residential area 4

NI2008-27

10.1 Suburb Precinct Maps and Codes Casey Precinct Map and Code Effective: 18 March 2014

Authorised by the ACT Parliamentary Counsel-also accessible at www.legislation.act.gov.au