# Road Transport (General) - Declaration that the road transport legislation does not apply to certain roads and road related areas 2003 (No. 3)

Disallowable instrument DI2003—50

made under the

Road Transport (General) Act 1999, s12 (Power to include or exclude areas in road transport legislation)

I declare that the road transport legislation does not apply to the roads or road related areas used or impinged on by any vehicle participating in a 'green' special stage of:

- (a) the Subaru Rally of Canberra pre-event Test Sessions from 18 April 2003 to 24 April 2003, inclusive;
- (b) the Subaru Rally of Canberra pre-event Shakedown on 24 April 2003; or
- (c) the Subaru Rally of Canberra from 25 April 2003 to 27 April 2003, inclusive.

For this declaration, the following definitions apply:

#### Competing vehicle means:

Any vehicle used for participating in a 'green' special stage of the Subaru Rally of Canberra pre-event Test Sessions, of the Subaru Rally of Canberra pre-event Shakedown, or of the Subaru Rally of Canberra.

#### 'Green' special stage means:

The period from the time when a special stage is declared to be active for rally competition or rally testing until the time when course control for that special stage is declared closed.

#### Special stage means:

- (a) The test routes shown on Map 1 (Block 12), Map 2 (Hyles Block), Map 3 (Miowera), Map 4 (Block 9), Map 5 (Blewitts Forest), Map 6 (Caves Block), and Map 7 (Uriarra Forest);
- (b) The shakedown route shown on Map 8 (Blewitts Forest);
- (c) The competitive routes for the following special stages shown on Maps 9 to 30, inclusive:
  - Special stage 1 (SS1) Tidbinbilla I; and
  - Special stage 2 (SS2) Mineshaft I; and
  - Special stage 3 (SS3) Tidbinbilla II; and
  - Special stage 4 (SS4) Mineshaft II; and
  - Special stage 5 (SS5) Super Special I; and
  - Special stage 6 (SS6) Super Special II; and
  - Special Stage 7 (SS7) Greenhills I; and
  - Special stage 8 (SS8) East West I; and
  - Special stage 9 (SS9) New Lees Creek I; and
  - Special stage 10 (SS10) Greenhills II; and
  - Special stage 11 (SS11) East West II; and
  - Special stage 12 (SS12) New Lees Creek II; and
  - Special stage 13 (SS13) Greenhills III; and
  - Special stage 14 (SS14) Super Special III; and
  - Special stage 15 (SS15) Super Special IV; and
  - Special stage 16 (SS16) Kowen North I; and
  - Special stage 17 (SS17) River Road I; and
  - Special stage 18 (SS18) Mountain Road I; and
  - Special stage 19 (SS19) Kowen North II; and
  - Special stage 20 (SS20) River Road II; and
  - Special stage 21 (SS21) Mountain Road II; and
  - Special stage 22 (SS22) Kowen North III.

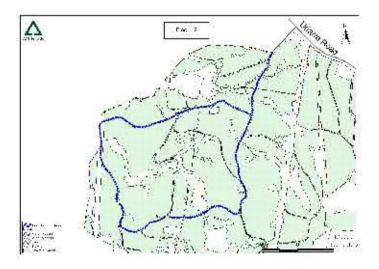
This declaration has effect during the 'green' special stages of:

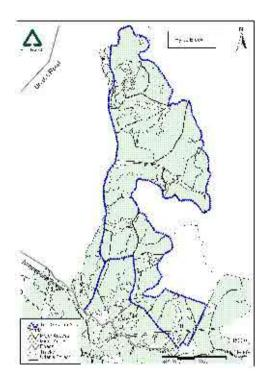
- (a) the Subaru Rally of Canberra pre-event Test Sessions from 18 April 2003 to 24 April 2003, inclusive;
- (b) the Subaru Rally of Canberra pre-event Shakedown on 24 April 2003; and
- (c) the Subaru Rally of Canberra from 25 April 2003 to 27 April 2003, inclusive.

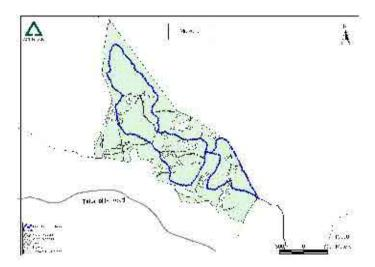
Indicative start times for vehicles participating in each 'green' special stage for the competitive stages of the Subaru Rally of Canberra are set out in the attached Schedule.

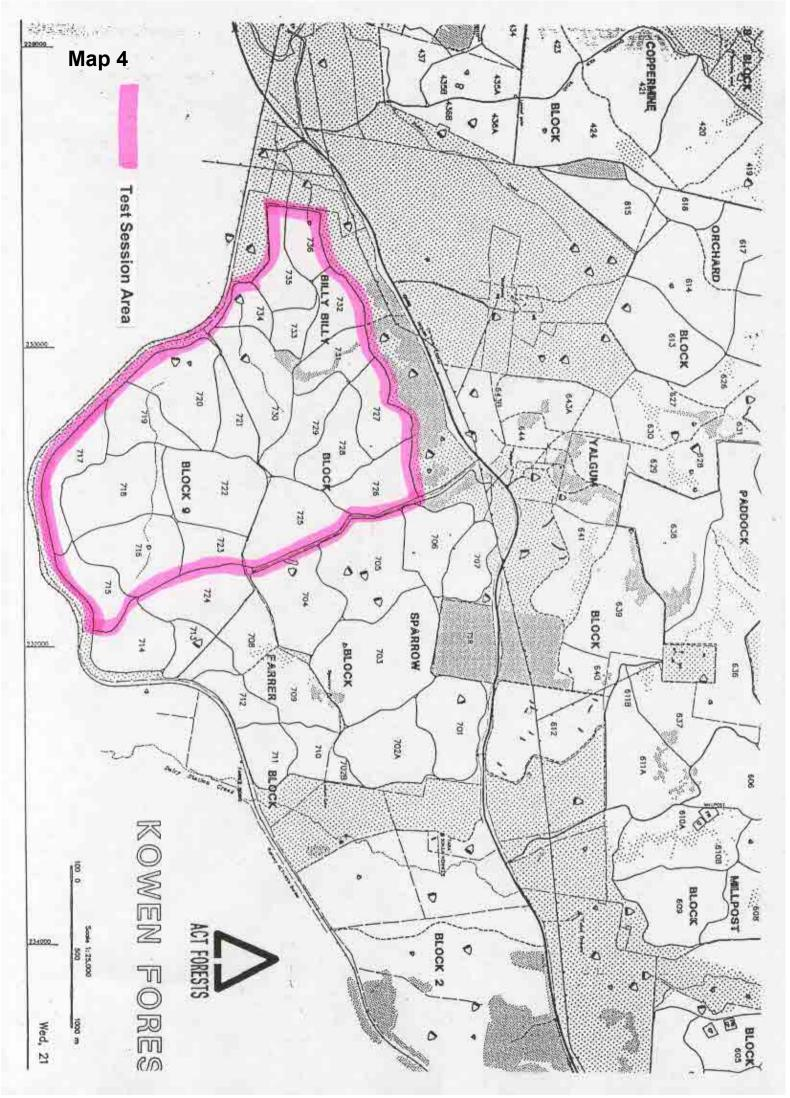
Bill Wood Minister for Urban Services 16 April 2003

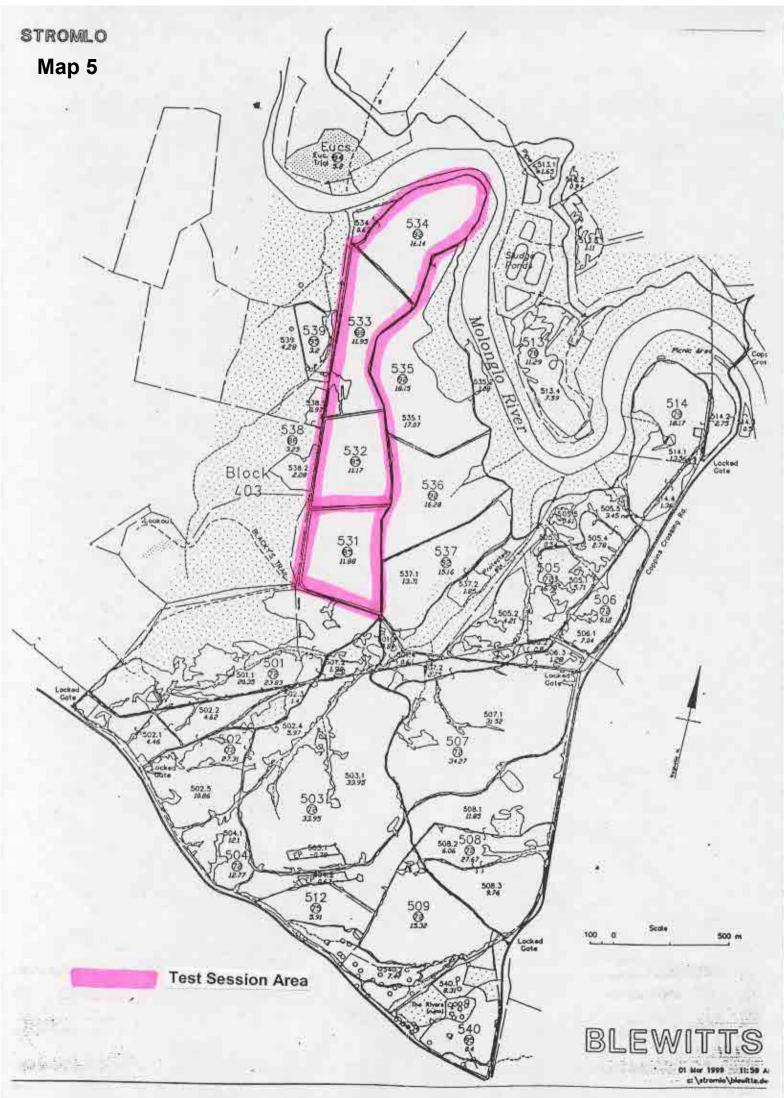
#### Map 1

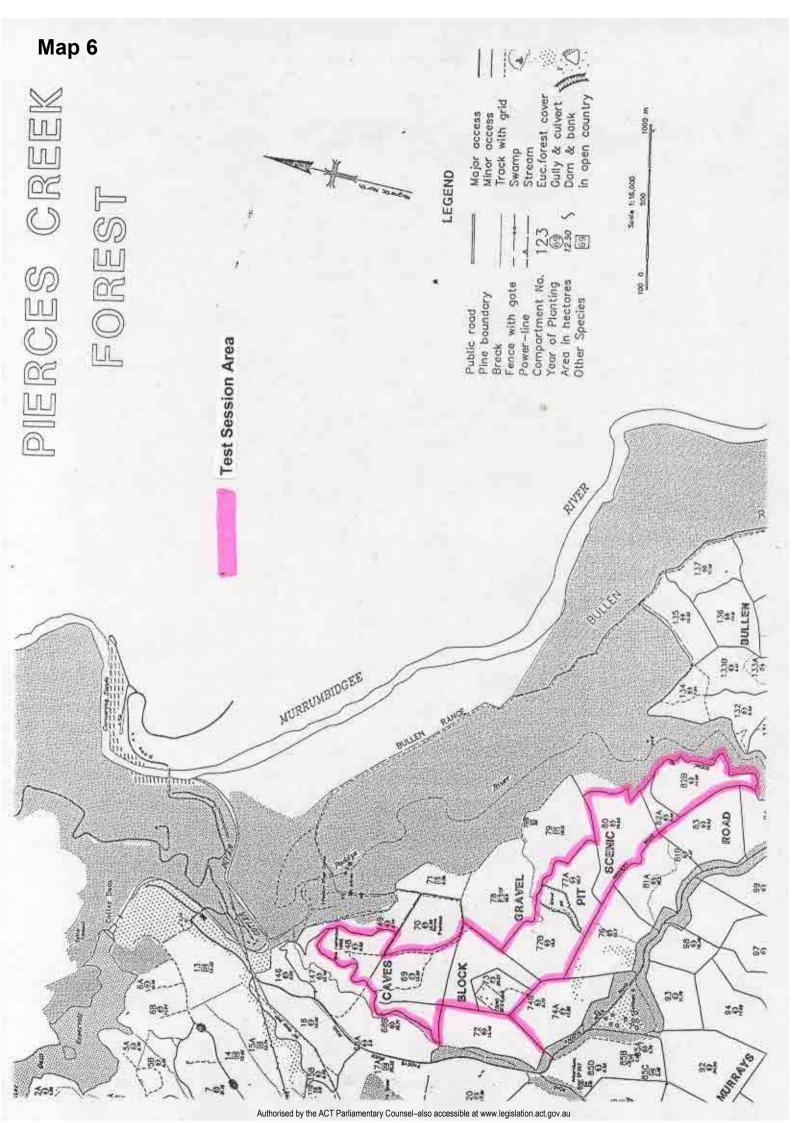


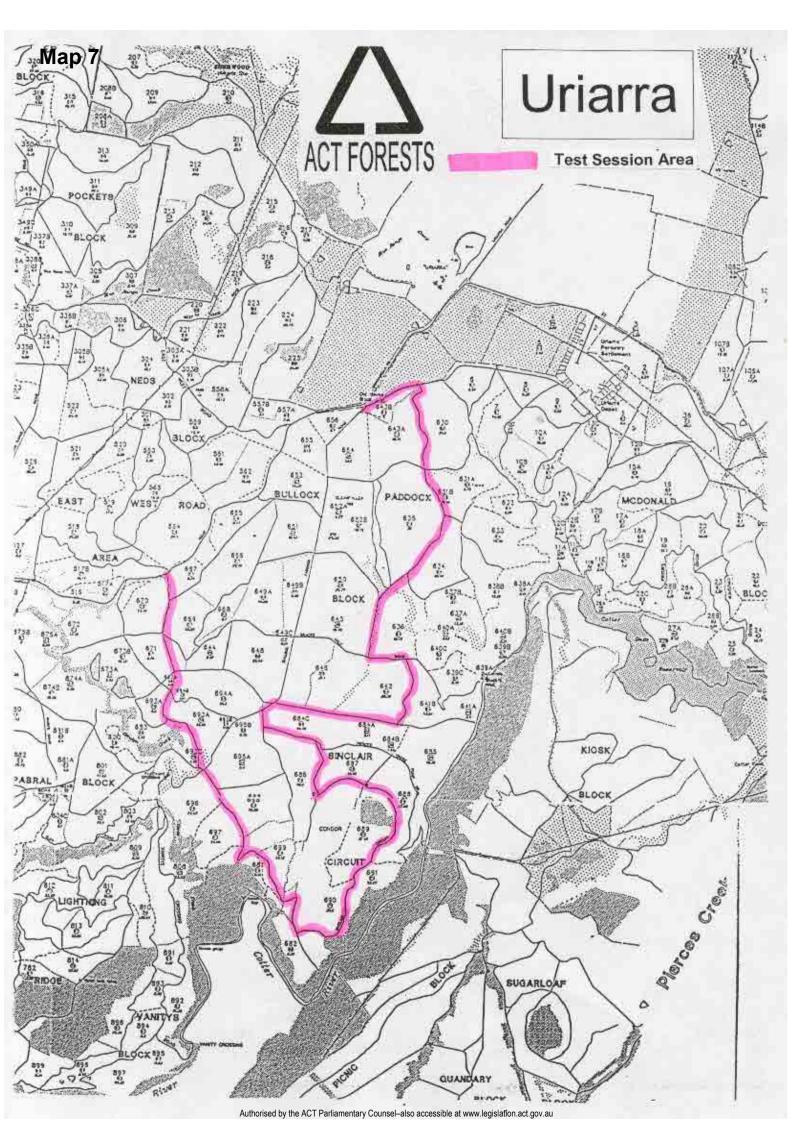


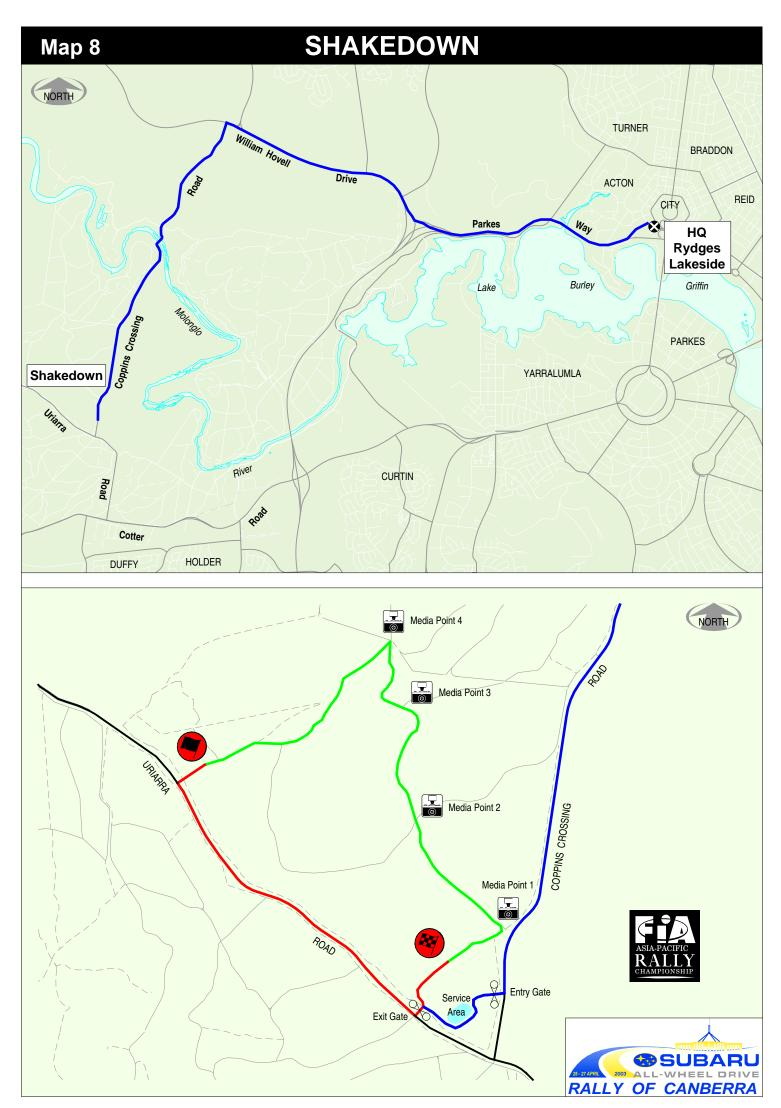




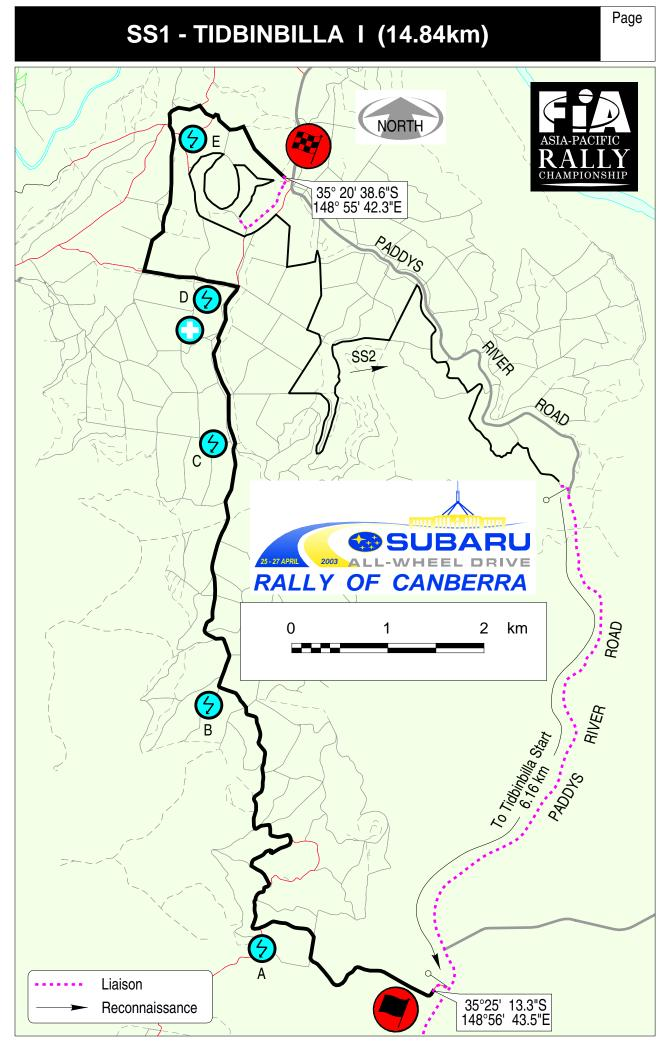




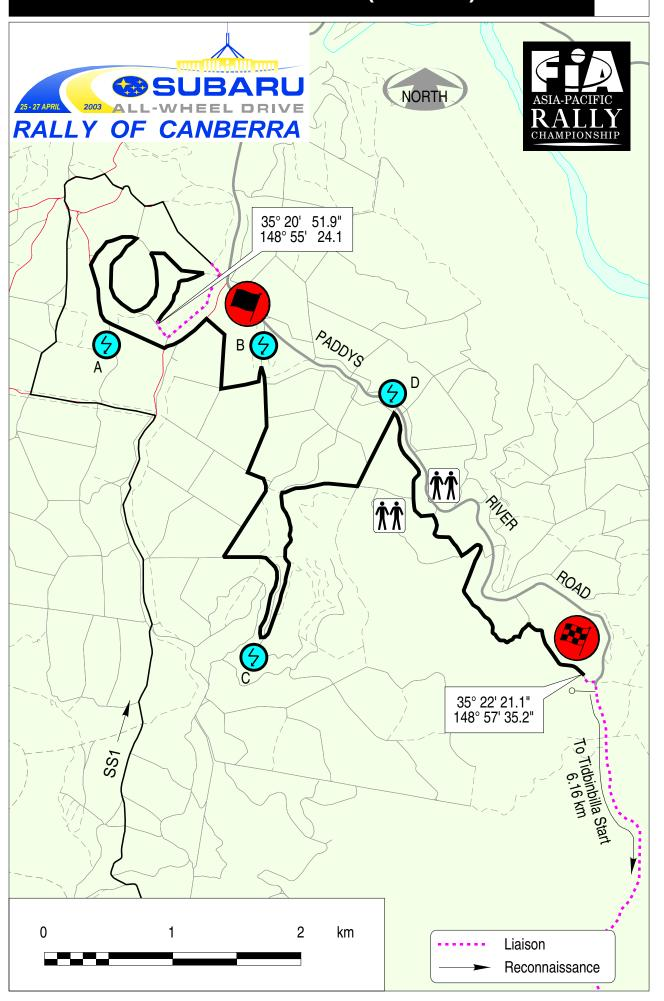




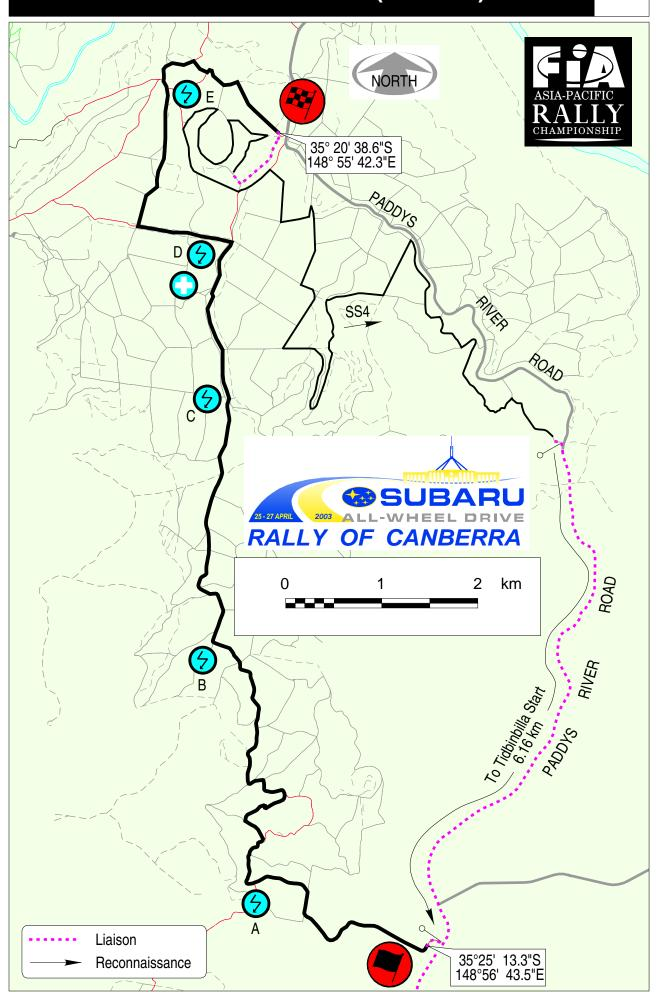
Authorised by the ACT Parliamentary Counsel-also accessible at www.legislation.act.gov.au



#### SS2 - MINESHAFT I (13.58km)

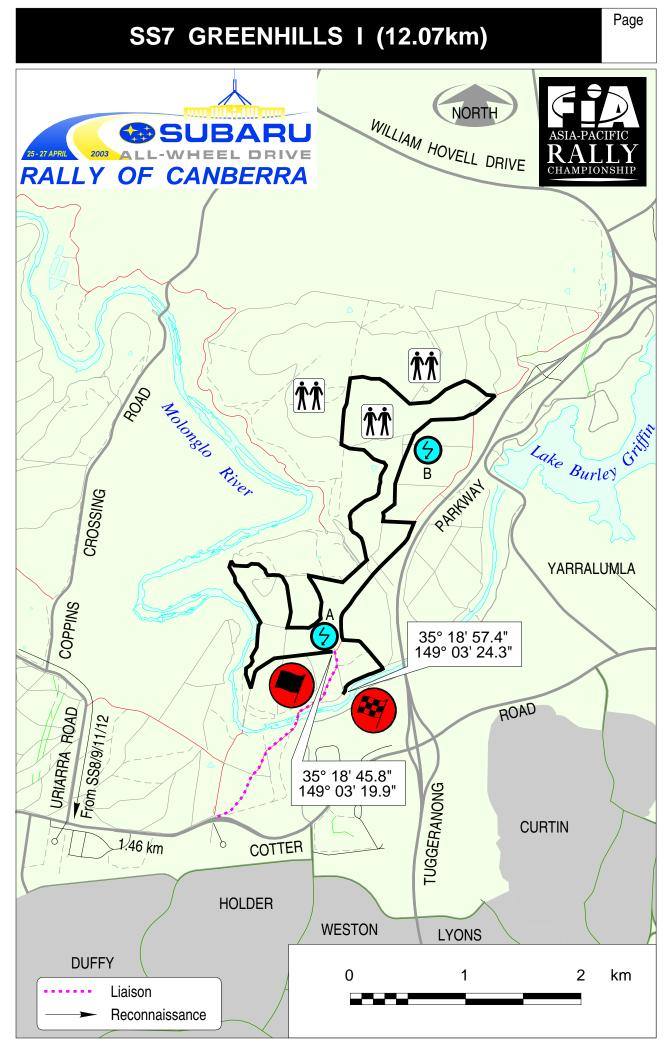


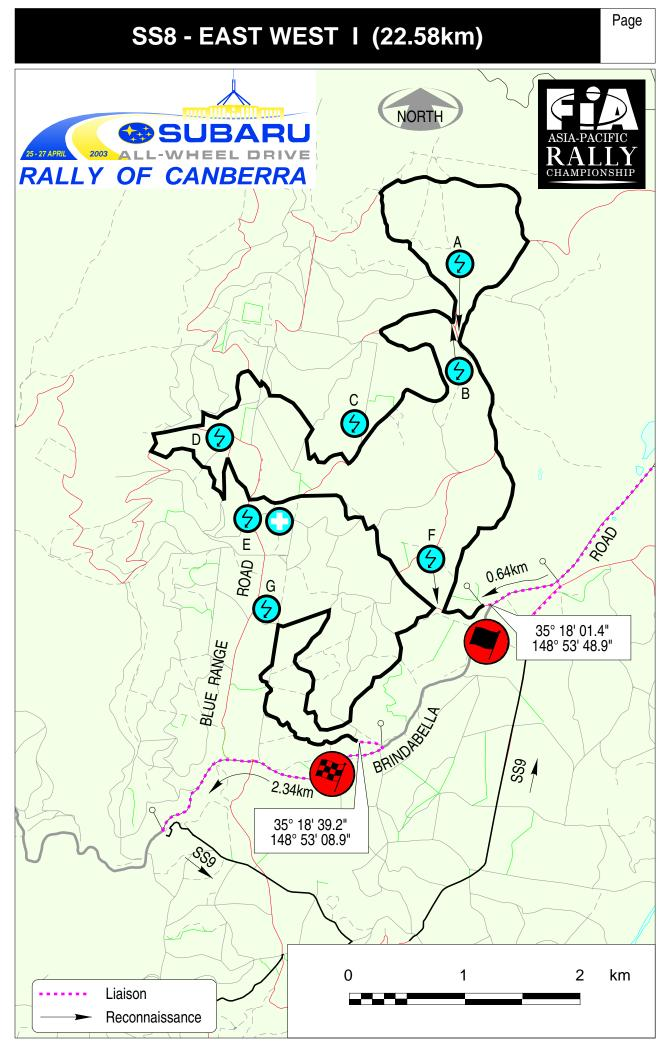
#### SS3 - TIDBINBILLA II (14.84km)



### Page SS4 - MINESHAFT II (13.58km) **SUBARU** NORTH RALLY OF CANBERRA 35° 20' 51.9" 148° 55' 24.1 PADDYS В 5 ROAD 35° 22' 21.1" 148° 57' 35.2" SS3 1 2 km Liaison Reconnaissance

# Page SS5 - SUPER SPECIAL I (1.70km) SUBARU 2003 ALL-WHEEL DRIVE RALLY OF CANBERRA **EXIT** 25 100 Metres 50 75





## Page SS9 - NEW LEES CREEK I (14.57km) RALLY OF CANBERRA \$58 NORTH 0.64km 35° 18' 06.5" 148° 54' 03.2" 2.34km ROAD 35° 19' 00.7" 148° 51' 52.5" BRINDABELLA c (5 2 km Liaison

Reconnaissance

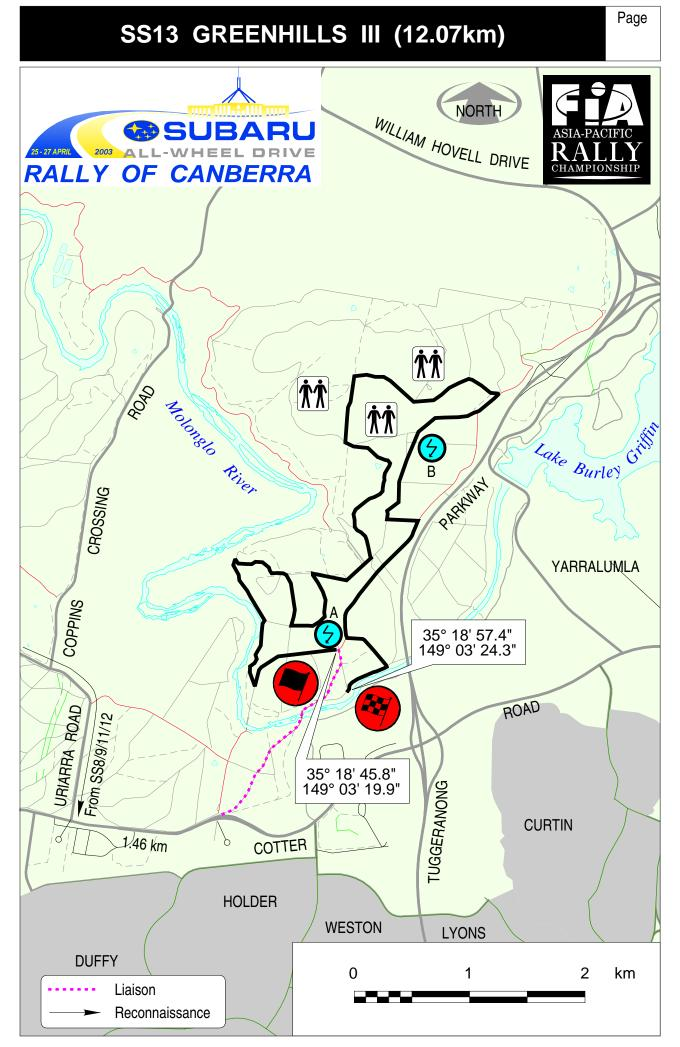
#### SS10 GREENHILLS II (12.07km) NORTH WILLIAM HOVELL DRIVE SUBARU RALLY OF CANBERRA Molonelo River **†**† Lake Burley Citiff PARKWAT CROSSING YARRALUMLA COPPINS 35° 18' 57.4" 149° 03' 24.3" URIARRA ROAD ROAD From \$58/9/11/12 35° 18' 45.8" 149° 03' 19.9" TUGGERANONG **CURTIN** 1.46 km COTTER **HOLDER WESTON LYONS DUFFY** 2 1 km Liaison Reconnaissance

Page

### Page **SS11 - EAST WEST II (22.58km)** NORTH SUBARU RALLY OF CANBERRA 0.64km 35° 18' 01.4" 148° 53' 48.9" BRINDABELY SS12 2.34km 35° 18' 39.2" 148° 53' 08.9" 2 1 km Liaison Reconnaissance

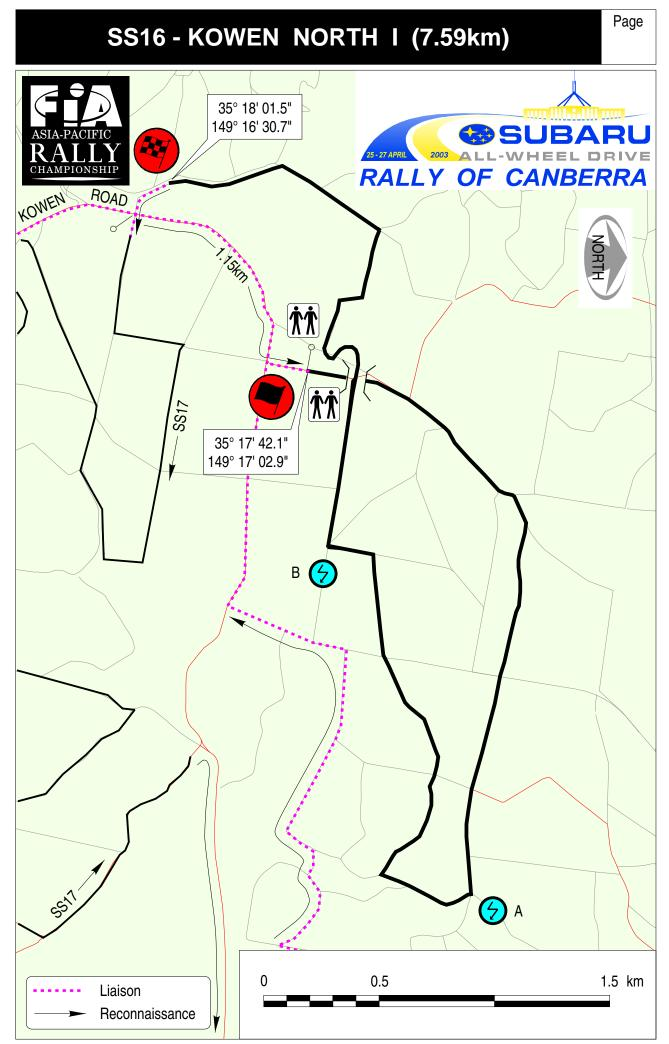
## Page SS12 - NEW LEES CREEK II (14.57km) RALLY OF CANBERRA SS11 NORTH 0.64km 35° 18' 06.5" 148° 54' 03.2" 2.34km ROAD 35° 19' 00.7" 148° 51' 52.5" BRINDABELLA c (5 2 km Liaison

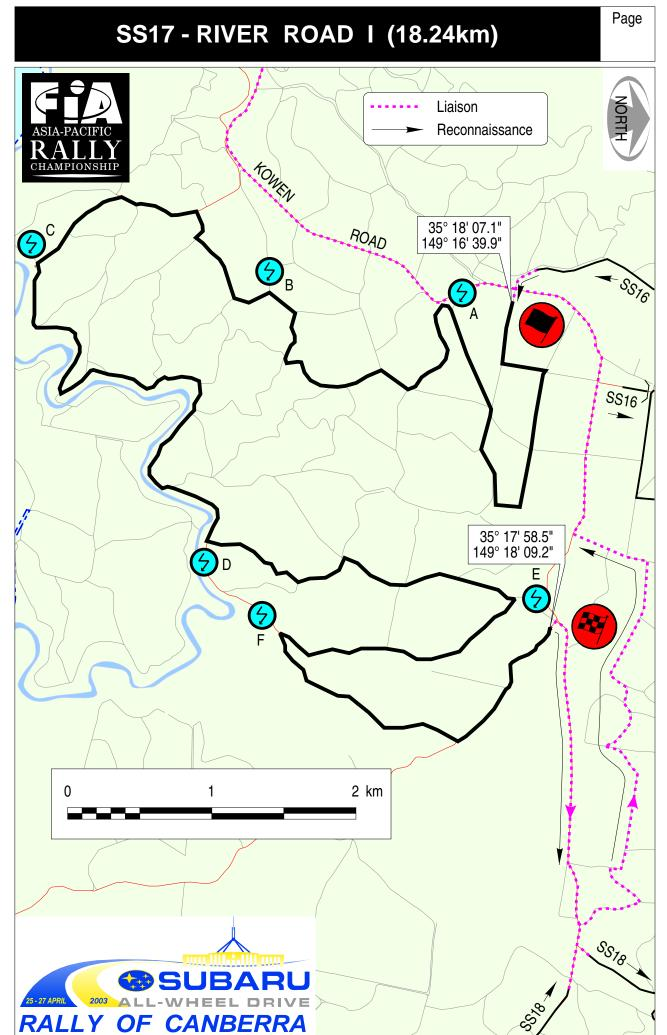
Reconnaissance

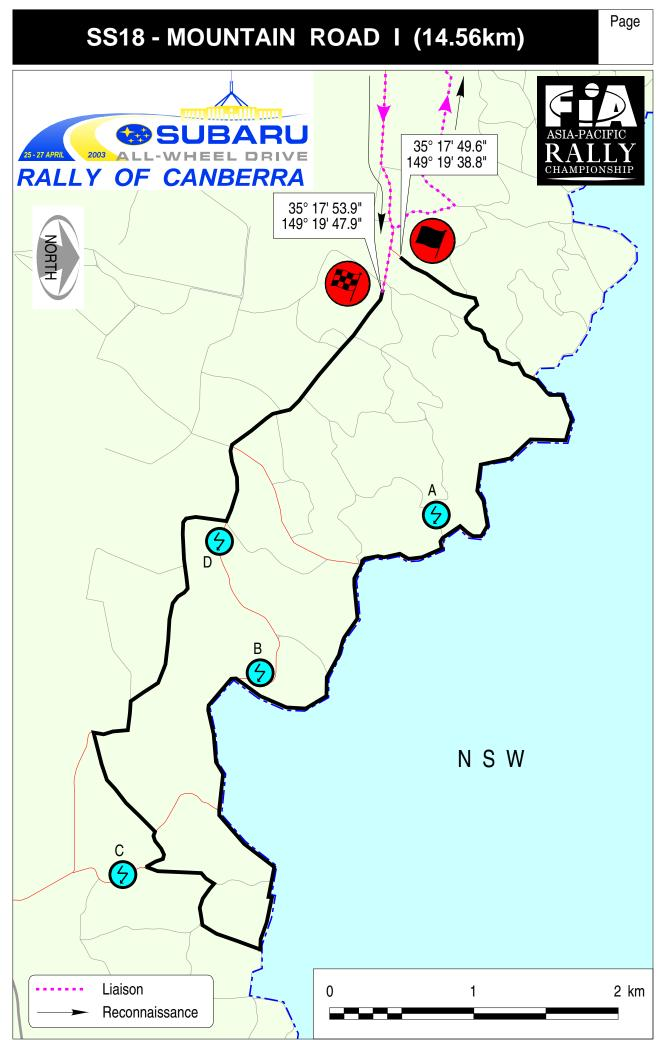


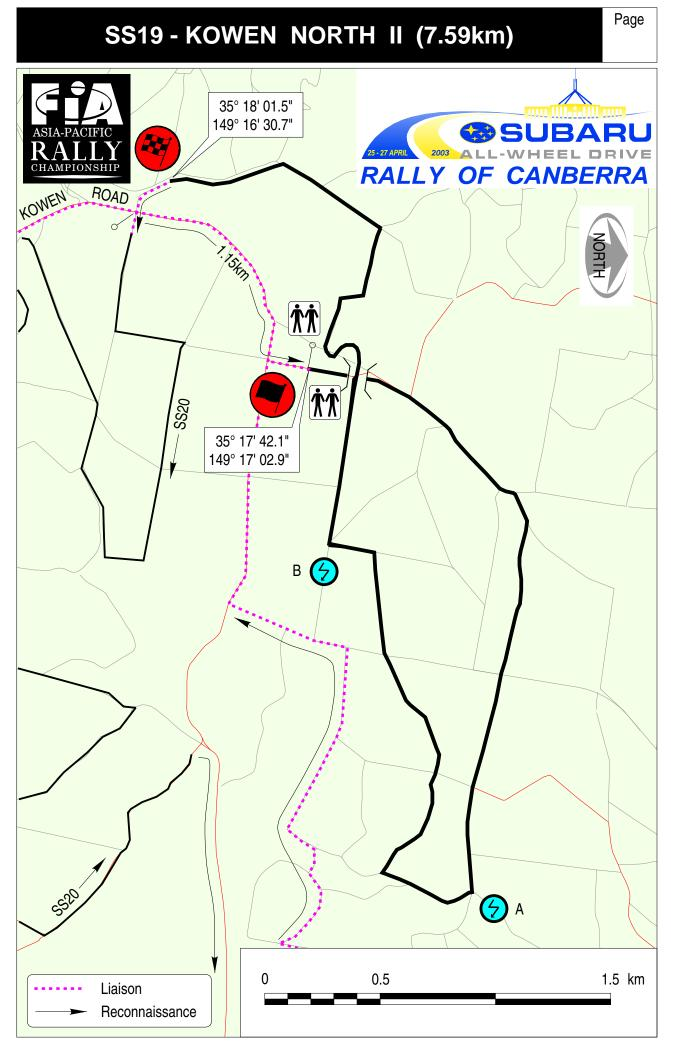
# Page SS14 - SUPER SPECIAL III (1.70km) SUBARU 2003 ALL-WHEEL DRIVE RALLY OF CANBERRA 25 100 Metres 50 75

# Page SS15 - SUPER SPECIAL IV (1.70km) SUBARU 2003 ALL-WHEEL DRIVE RALLY OF CANBERRA **EXIT** 100 Metres 25 50 75









## Page SS20 - RIVER ROAD II (18.24km) Liaison Reconnaissance tonen 35° 18' 07.1" 149° 16' 39.9" ROAD 9 В SS22 35° 17' 58.5" 149° 18' 09.2" 2 km RALLY OF CANBERRA

## Page SS21 - MOUNTAIN ROAD II (14.56km) SUBARU 35° 17' 49.6" 149° 19' 38.8" RALLY OF CANBERRA 35° 17' 53.9" 149° 19' 47.9" В N S W Liaison 2 km 0 Reconnaissance

### Page SS22 - KOWEN NORTH III (7.59km) 35° 18' 01.5" 149° 16' 30.7" SUBARU RALLY OF CANBERRA ROAD KOWEN 35° 17' 42.1" 149° 17' 02.9" В **4** 0.5 0 1.5 km Liaison Reconnaissance