

## See National Capital Plan Residential: Parks and Recreation: RZ1 - Suburban RZ2 - Suburban Core RZ3 - Urban Residential **Transport and Services:** RZ4 - Medium Density Residential RZ5 - High Density Residential Commercial: Non-Urban:


CZ1 - Core CZ2 - Business CZ3 - Services CZ4 - Local Centre CZ5 - Mixed Use

CZ6 - Leisure and Accommodation Industrial: IZ1 - General Industrial IZ2 - Mixed Use Industrial



PRZ2 - Restricted Access Recreation TSZ1 - Transport TSZ2 - Services NUZ1 - Broadacre NUZ2 - Rural

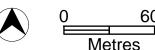
NOTE: NUZ3 - Hills, Ridges and Buffer NUZ4 - River Corridor NUZ5 - Mountains and Bushland

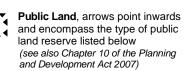


Special Requirements apply flanking Main Avenues and Approach Routes (see National Capital Plan)

ooooo Intertown Public Transport Route

District and Suburb Precinct Maps and Codes are not shown on this map. Refer to the Territory Plan on the ACT Legislation Register www.legislation.act .gov.au/ni/2008-27/current/default.asp section 10 Precinct Maps and Codes.





Type of Public Land Reserve:

Pa-i (see also Schedule 3 of the Planning and Development Act 2007) Pa - a wilderness area

Pb - a national park

Pc - a nature reserve Pd - a special purpose reserve

Pe - an urban open space
Pf - a cemetery or burial ground
Pg - the protection of water supply

Pi - a sport and recreation reserve



Incorporating amendments to: 19 December 2014