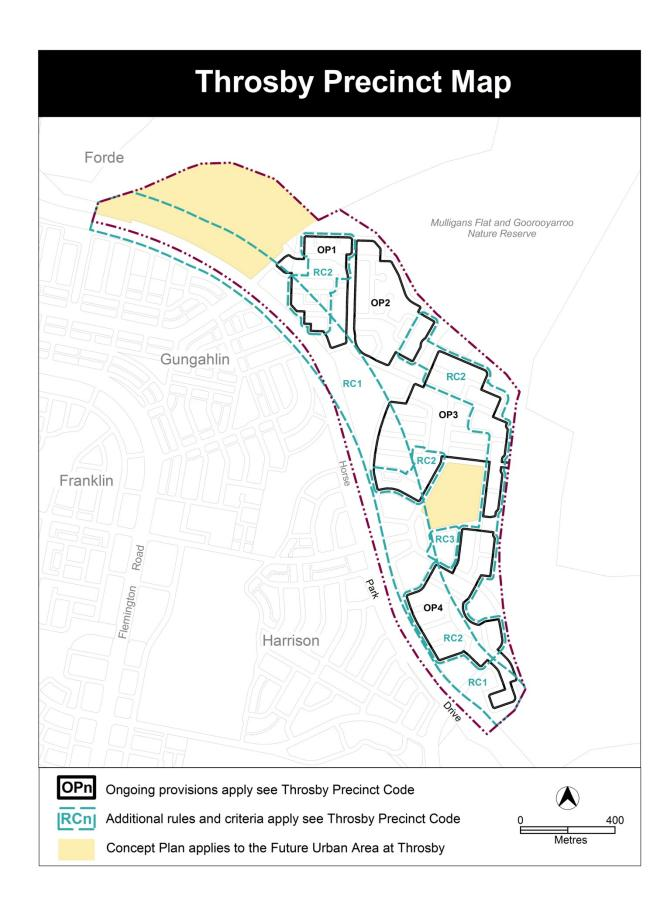


Throsby Precinct Map and Code

Effective: 18 May 2018





Assessment Tracks No additional provisions apply.

Throsby Precinct Code

Contents

Introduction	4
Additional rules and criteria	6
RC1 – Buffer zone	6
Element 1: Use	6
RC2 – Throsby residential	7
Element 1: Building and site controls	
Element 2: Access	
Element 3: Amenity	
RC3 – Mixed use commercial	
Element 1: Use	
Other ongoing provisions	16
OP1 – Throsby residential area	16
OP2 – Throsby residential area	17
OP3 – Throsby residential area	18
OP4 – Throsby residential area	19
Figures	
_	•
Diagram 1 Elevation of courtyard wall	
Diagram 2 Elevation of acoustic courtyard wall	
Figure 1 Throsby residential area 1	
Figure 2 Throsby residential area 2	
Figure 3 Throsby residential area 3	12
Figure 4 Throsby residential area 4	13
Figure 5 Throsby residential area 5	14
Figure 6 Throsby residential area ongoing provisions	16
Figure 7 Throsby residential area ongoing provisions	17
Figure 8 Throsby residential area ongoing provisions	18
Figure 9 Throsby residential area ongoing provisions	19

Introduction

Name

The name of this code is the **Throsby Precinct Code**.

Application

The code applies to the Division of Throsby.

Purpose

This code provides additional planning, design and environmental controls for specific areas or blocks and may also contain references to provisions in other codes.

In conjunction with other relevant codes it will be used by the *Authority* to assess development applications and offer guidance to intending applicants in designing development proposals and preparing development applications.

Structure

This code contains additional rules and/or criteria for particular blocks or parcels identified as areas RCn on the precinct map, to be read in conjunction with the relevant development code. It may also contain sub-parts.

Each element has one or more rules and, unless the respective rule is mandatory, each rule has an associated criterion. Rules provide quantitative, or definitive, controls. By contrast, criteria are chiefly qualitative in nature.

In some instances rules are mandatory. Such rules are accompanied by the words "This is a mandatory requirement. There is no applicable criterion." Non-compliance with a mandatory rule will result in the refusal of the development application. Conversely, the words "There is no applicable rule" are found where a criterion only is applicable.

Code hierarchy

Under the *Planning and Development Act 2007*, where more than one type of code applies to a development, the order of precedence if there is inconsistency of provisions between codes is: precinct code, development code and general code.

If more than one precinct code applies to the site, the most recent precinct code takes precedence to the extent of any inconsistency.

Definitions

Defined terms, references to legislation and other documents are italicised.

Definitions of terms used in this code are listed in part 13 of the Territory Plan or, for terms applicable only to this code, associated with the respective rule.

Acronyms

EPA ACT Environment Protection Authority

ESA ACT Emergency Services Agency

EPSDD ACT Environment, Planning and Sustainable Development

Directorate

NCA National Capital Authority

P&D Act Planning and Development Act 2007

TCCS ACT Transport Canberra and City Services

page 5

Additional rules and criteria

This part applies to blocks and parcels identified in the Throsby Precinct Map (RCn). It should be read in conjunction with the relevant zone development code and related codes.

RC1 - Buffer zone

This part applies to blocks and parcels identified in area RC1 shown on the Throsby Precinct Map. RC1 shows a buffer area of 200 metres from the gas line in the Horse Park Drive road reserve.

Element 1: Use

Rules	Criteria
1.2 Safety management study	
R1	This is a manufatory requirement. There is us
Where development includes one or more of the following uses.	This is a mandatory requirement. There is no applicable criterion.
a) child care centre	
b) community activity centre	
c) COMMUNITY USE	
d) educational establishment	
e) retirement village or aged care facilities f) medium to high density residential above 2 storeys in height	
Development complies with a plan prepared by a gas pipeline engineer and endorsed by the Territory agency responsible for regulation and safety of utilities.	
The plan will detail an assessment against the safety management study process and location classifications in accordance with Australian Standard AS2885.1 Pipelines – gas and liquid petroleum.	

NI2008-27

RC2 - Throsby residential

This part applies to blocks and parcels identified in area RC2 shown on the Throsby Precinct Map.

Element 1: Building and site controls

Rules	Criteria
1.1 Courtyard walls	
R2	
This rule applies to blocks or parcels in locations identified in Figures 1, 2, 3, 4, and 5.	This is a mandatory requirement. There is no applicable criterion.
Courtyard walls are permitted to zero setback for the nominated boundary. The length of the wall can extend along the boundary up to the minimum setback of any street frontage. Note: See Diagram 1 for an elevation of a typical courtyard wall.	
R3	
This rule applies to blocks or parcels in locations identified in Figures 2, 3 and 5.	This is a mandatory requirement. There is no applicable criterion.
Courtyard walls are permitted to zero setback for the nominated boundary. The length of the wall can extend along the boundary as indicated in the figures.	
Note: See Diagram 1 for an elevation of a typical courtyard wall.	

1.2 Setbacks	
R4	
This rule applies to blocks or parcels in locations identified in Figures 1 and 2.	This is a mandatory requirement. There is no applicable criterion.
Minimum side boundary setback of 3m within the <i>primary building zone</i> for: - lower floor level - first upper floor level — external wall*	
* does not apply to that part of a wall with a window of any sort.	
R5	
This rule applies to blocks or parcels in locations identified in Figures 1 and 2.	This is a mandatory requirement. There is no applicable criterion.
Minimum side boundary setback of 6m within the primary building zone for the second <i>upper floor level</i> – <i>external wall</i> *.	
* does not apply to that part of a wall with a window of any sort.	

Element 2: Access

Rules	Criteria	
2.1 Vehicular access		
R6		
This rule applies to blocks or parcels in locations identified in Figures 1 and 3.	This is a mandatory requirement. There is no applicable criterion.	
Vehicular access is not permitted to or from blocks where indicated.		

Element 3: Amenity

Rules	Criteria
3.1 Acoustic mitigation measures	
R7	
This rule applies to blocks or parcels in locations identified in Figure 1.	This is a mandatory requirement. There is no applicable criterion.
Acoustic courtyard wall is required. Walls are permitted to zero setback for the nominated boundary. The length of the wall is to extend along the boundary as indicated in the figure.	
Note: See Diagram 2 for an elevation of a typical acoustic courtyard wall.	
R8	
This rule applies to blocks or parcels in locations identified in Figure 5.	This is a mandatory requirement. There is no applicable criterion.
Acoustic courtyard wall is required, minimum lengths are indicated in the figure. Overall lengths and setbacks can be determined in accordance with the Single Dwelling Housing Development Code.	
Note: See Diagram 2 for an elevation of a typical acoustic courtyard wall.	

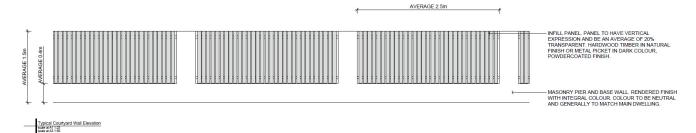


Diagram 1 Elevation of courtyard wall

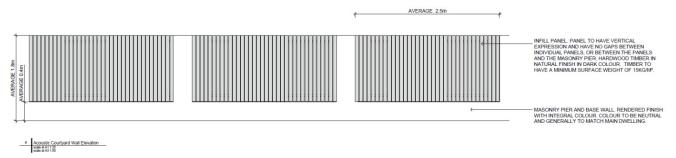


Diagram 2 Elevation of acoustic courtyard wall

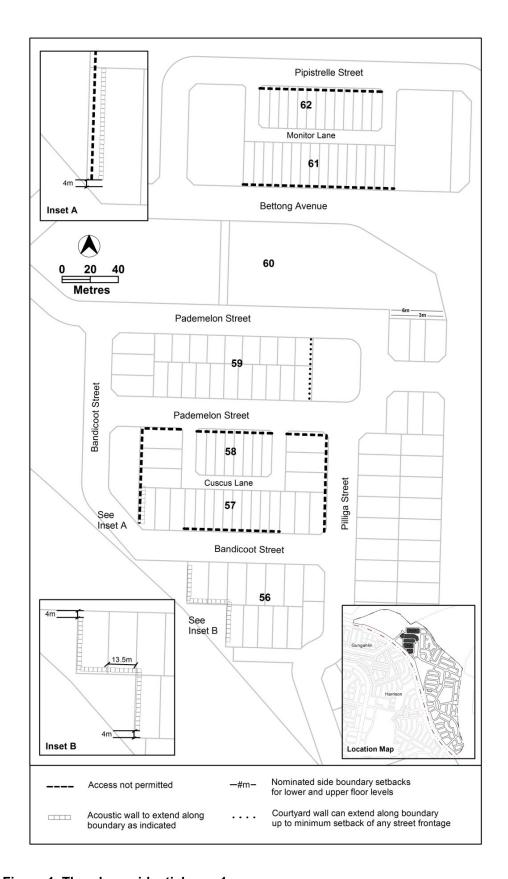


Figure 1 Throsby residential area 1

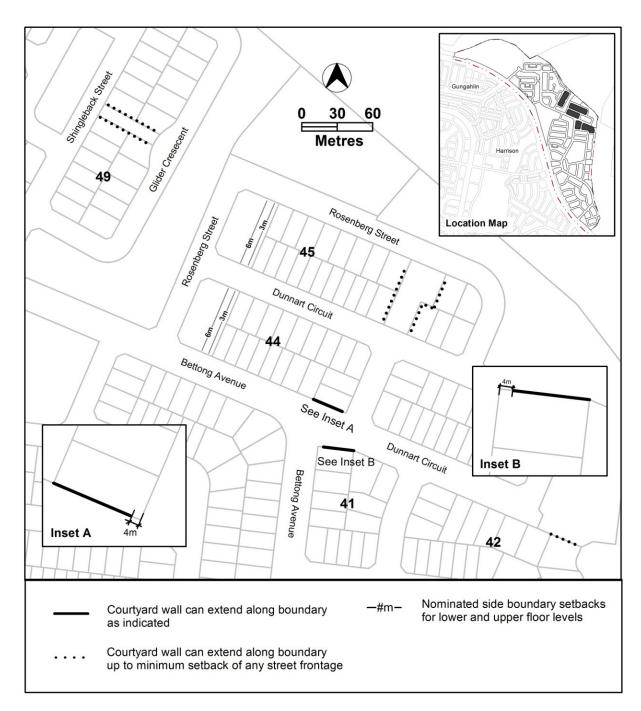


Figure 2 Throsby residential area 2

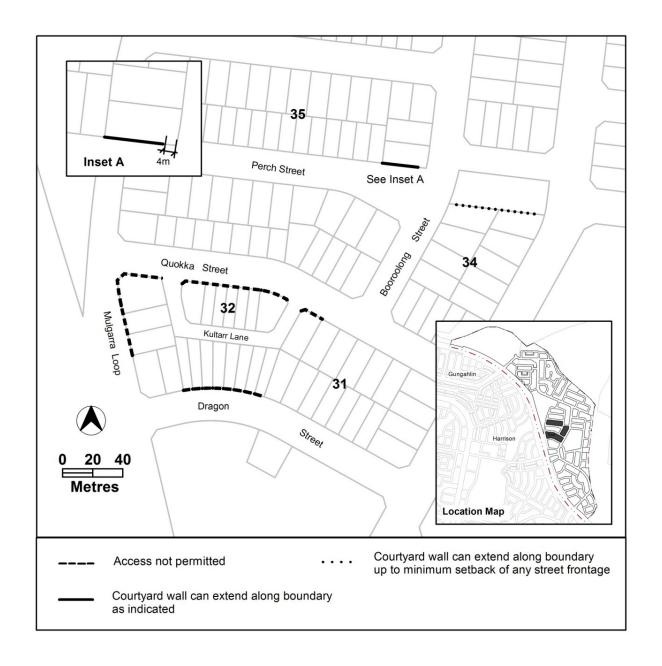


Figure 3 Throsby residential area 3

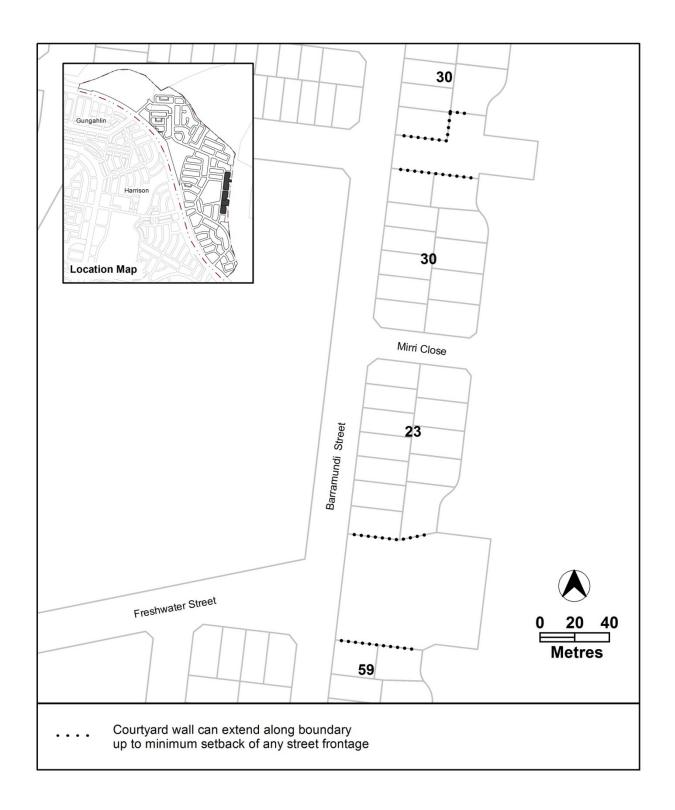


Figure 4 Throsby residential area 4

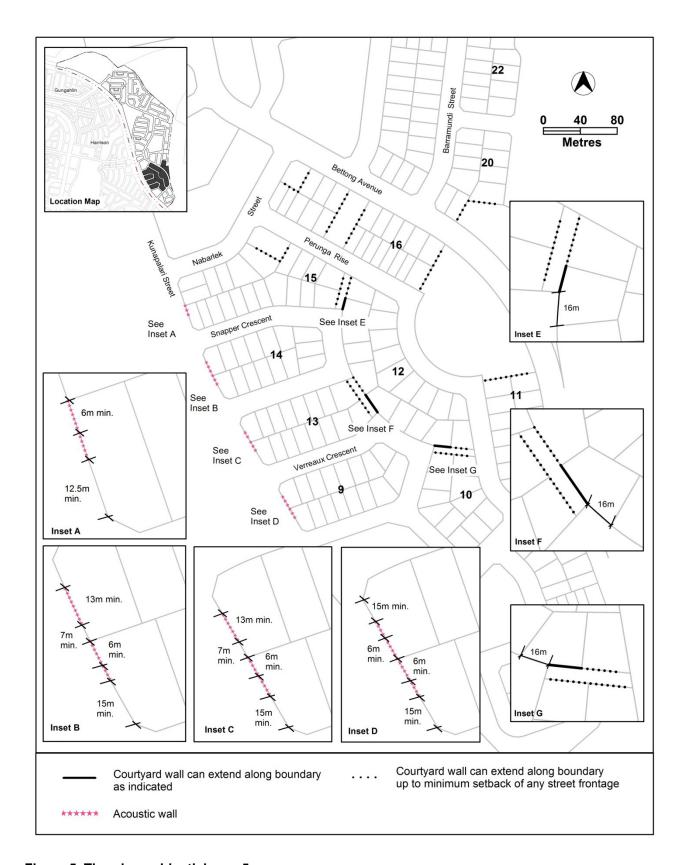


Figure 5 Throsby residential area 5

RC3 - Mixed use commercial

This part applies to blocks and parcels identified in area RC3 shown on the Throsby Precinct Map.

Element 1: Use

Rules	Criteria
1.1 Restrictions on use	
R9	C9
One or more of the following uses are not permitted above the ground floor: a) COMMUNITY USE b) craft workshop c) indoor entertainment facility d) indoor recreation facility e) NON RETAIL COMMERCIAL USE f) restaurant g) SHOP	Noise generating uses are located to minimise impacts on residential or commercial accommodation.
1.2 Gross floor area	040
R10 Where development includes one or more of the following: a) COMMUNITY USE b) craft workshop c) indoor entertainment facility d) indoor recreation facility e) NON RETAIL COMMERCIAL USE f) restaurant g) SHOP the maximum gross floor area per establishment or tenancy is 200m².	The scale of leisure, recreation, community and commercial activities included with residential development achieves all of the following: a) ancillary to <i>RESIDENTIAL USE</i> b) services the local residents only
1.3 Number of storeys	
R11	C11
The maximum number of <i>storeys</i> is 3.	Buildings achieve all of the following: a) compatibility with the desired character b) reasonable solar access to dwellings on adjoining residential blocks and their associated private open space The maximum number of storeys is 4.

NI2008-27

Other ongoing provisions

This part applies to blocks and parcels identified as ongoing provisions (OPn) in the Throsby Precinct Map. It should be read in conjunction with the relevant zone development code and related codes.

OP1 – Throsby residential area

This part applies to blocks and parcels identified in area OP1 shown on the Coombs Precinct Map.

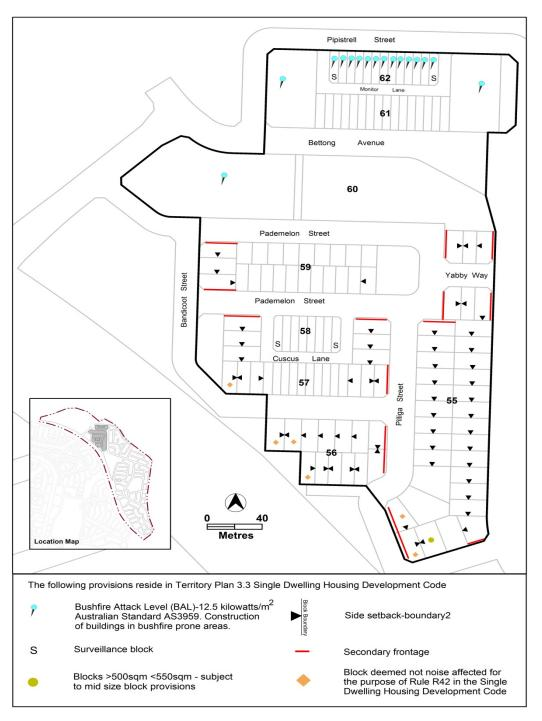


Figure 6 Throsby residential area ongoing provisions

OP2 - Throsby residential area

This part applies to blocks and parcels identified in area OP2 shown on the Throsby Precinct Map.

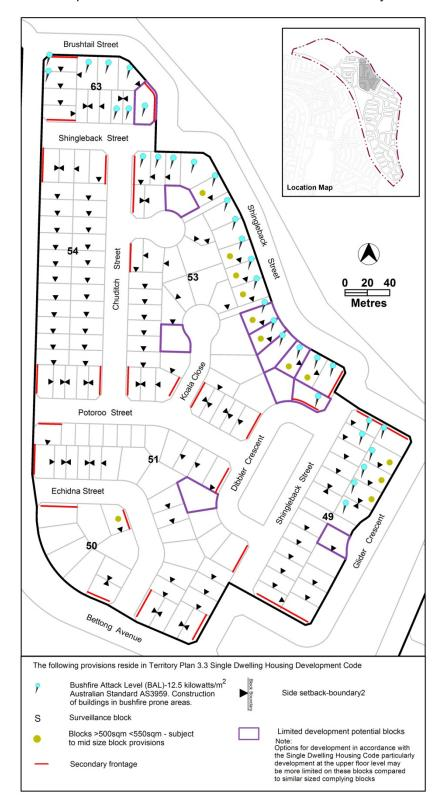


Figure 7 Throsby residential area ongoing provisions

OP3 - Throsby residential area

This part applies to blocks and parcels identified in area OP3 shown on the Throsby Precinct Map.

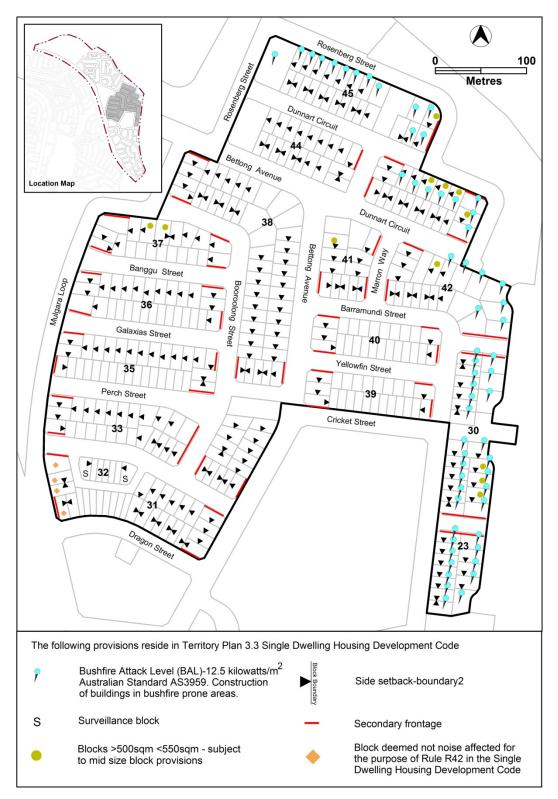


Figure 8 Throsby residential area ongoing provisions

OP4 – Throsby residential area

This part applies to blocks and parcels identified in area OP4 shown on the Throsby Precinct Map.

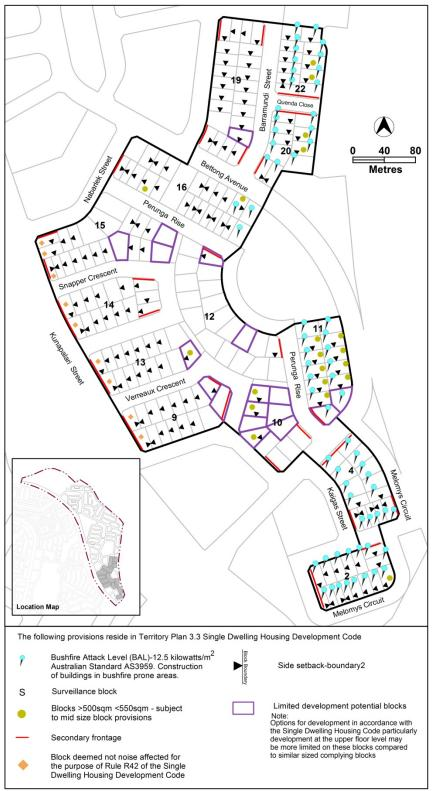


Figure 9 Throsby residential area ongoing provisions