## PRZ1 - Urban Open Space Zone

# **Zone Objectives**

- a) Provide an appropriate quality, quantity and distribution of parks and open spaces that will contribute to the recreational and social needs of the community
- b) Establish a variety of settings that will support a range of recreational and leisure activities as well as protect flora and fauna habitats and corridors, natural and cultural features and landscape character
- c) Allow for stormwater drainage and the protection of water quality, stream flows and stream environs in a sustainable, environmentally responsible manner and which provides opportunities for the community to interact with and interpret the natural environment
- d) Allow for ancillary uses that support the care, management and enjoyment of these open spaces including park maintenance depots, small-scale community activity centres
- e) Ensure that development does not unacceptably affect the landscape or scenic quality of the area, adequacy of open space for other purposes, access to open space, or amenity of adjoining residents
- f) Provide for integrated land and water planning and management



### PRZ1 – Urban Open Space Zone Development Table

### **EXEMPT**

Development approval not required, may need building approval

Exempt Development identified in Section 20 and Schedule 1 of the Planning and Development Regulation 2008.

### ASSESSABLE DEVELOPMENT Development application required MINIMUM ASSESSMENT TRACK CODE Development application required and assessed in the Code Track **Development** Code No development identified MINIMUM ASSESSMENT TRACK **MERIT** Development application required and assessed in the Merit Track, unless specified in Schedule 4 of the Planning and Development Act 2007 (as Impact Track) or listed as prohibited in the Site Specific section below **Development** Code Ancillary use Aquatic recreation facility Community activity centre Demolition Minor use Municipal depot Parks and Recreation Zones Development Code Outdoor recreation facility Parkland Playing field Sign Subdivision Temporary use Specific areas have additional developments that may be approved subject to assessment. These areas and the additional developments are listed below **Additional Development** Site Identifier Code Woden Cemetery, Phillip, Parks and Recreation Zones Section 109 Block 1 and Cemetery **Development Code** Section 113 Block 1 (Figure 1) Car park, MAJOR UTILITY **INSTALLATION (Only** permitted where required for the essential operation

of the electricity supply

of the local water and sewerage system or the management of the stormwater system), Pedestrian plaza

network, the augmentation

Kingston Foreshore (Figure 2)

Parks and Recreation Zones

**Development Code** 

Car park, Child care centre, Emergency services facility, Indoor recreation facility, MAJOR UTILITY INSTALLATION (Only permitted where required for the essential operation of the electricity supply network, the augmentation of the local water and sewerage system or the management of the stormwater system), Pedestrian plaza, Tourist facility (except Service

Parks and Recreation Zone Code

s

station)

MINIMUM ASSESSMENT TRACK
IMPACT

Development application required and assessed in the Impact Track.

#### **Development**

Kingston Foreshore, Section

49 Block 5 (Figure 3)

#### Code

- A development that is not an Exempt, Code Track or Merit Track development where the development is allowed under an existing lease, (see section 134 of the Planning and Development Act 2007).
- 2. A development that would be permissible under the National Capital Plan but which is identified as prohibited development in this Table.
- 3. Development specified in Schedule 4 of the Planning and Development Act 2007 and not listed as prohibited development in this Table.
- 4. Development declared under Section 123 and Section 124 of the Planning and Development Act 2007 and not listed as prohibited development in this Table.
- 5. Any development not listed in this Table.

#### **PROHIBITED**

#### A development application can not be made

Any development not listed as assessable development in this Table and that appears in Volume 2 Section 3 – Definitions are prohibited, ie:

Agriculture Liquid fuel depot

Airport MAJOR UTILITY INSTALLATION

Animal care facility
Animal husbandry

Mining industry
Mobile home park

Boarding house Nature conservation area

Bulk landscape supplies NON-RETAIL COMMERCIAL USE

Car park
Caravan park/camping ground
Cemetery
Offensive industry
Overnight camping area
Pedestrian plaza

Child care centre Place of assembly Civic administration Place of worship

Club Plant and equipment hire establishment

Communications facility

Community theatre

COMMERCIAL ACCOMMODATION USE

Plantation forestry

Produce market

Public agency

Corrections facility Public transport facility

Craft workshop Railway use

Cultural facility Recyclable materials collection

Defence installation Recycling facility

Drink establishment Religious associated use

Drive-in cinema Relocatable unit Educational establishment RESIDENTIAL USE

Emergency services facility Restaurant

Farm Tourism Retirement complex

Freight transport facility Road

Funeral parlour Sand and gravel extraction
General industry Scientific research establishment

Group or organised camp Service station

Hazardous industry SHOP

Hazardous waste facility Stock/sale yard

Health facility Store

Home business Tourist facility
Hospital Transport depot
Incineration facility Vehicle sales
Indoor entertainment facility Veterinary hospital
Indoor recreation facility Warehouse

Industrial trades Waste transfer station

Land fill site Woodlot

Land management facility Zoological facility

Light industry

Specific areas have developments that are prohibited in those areas. These areas and the additional developments are listed below

Site Identifier	Development
Kingston Foreshore (Figure 2)	Aquatic recreation facility (Not permitted
	adjacent to Jerrabomberra Creek),

# OTHER CODES

## **PRECINCT CODES**

Where a proposal is within an area covered by one of the following Precinct Codes, that Code applies in addition to any specified Development Code:

No Codes identified

### **GENERAL CODES**

The following General Codes may be called up by Development Codes as relevant considerations in assessing a Development Application:

Access and Mobility Bicycle Parking	Parking and Vehicular Access Planning for Bushfire Risk Mitigation
Communications Facilities and Associated Infrastructure	Signs
Community and Recreation Facilities Location Guidelines	WaterWays: Water Sensitive Urban Design
Crime Prevention Through Environmental Design	Water Use and Catchment

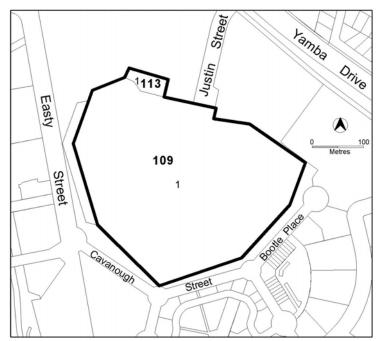


Figure 1 Woden Cemetery

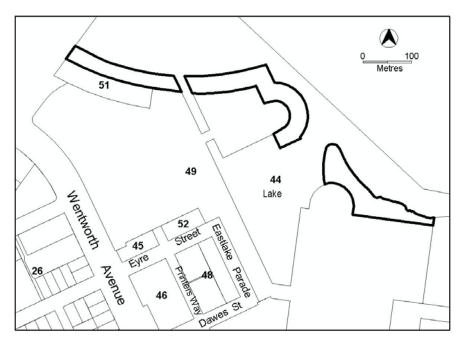


Figure 2 Kingston Foreshore

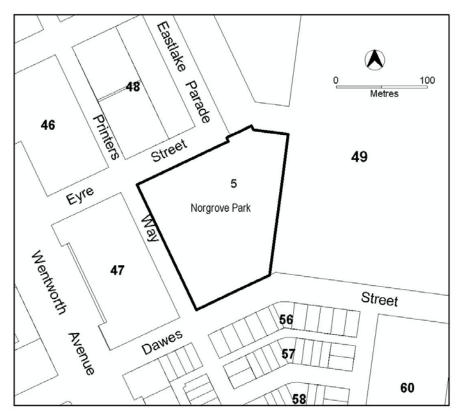


Figure 3 Kingston Foreshore