## NUZ1 – Broadacre Zone

### **Zone Objectives**

- a) Make provision in a predominantly rural landscape setting for a range of uses which require larger sites and/or a location outside urban areas
- b) Make provision for activities requiring clearance zones or protection from conflicting development
- c) Ensure that development does not adversely impact or visually intrude on the landscape and environmental quality of the locality
- d) Ensure, where appropriate, that development and the use of land does not undermine the future use of land which may be required for urban and other purposes

# NUZ1 – Broadacre Zone Development Table

<b>EXEMPT</b> Development approval not required, may need building approval				
Exempt Development identified in Section 20 a <i>Regulation 2008</i> .	and Schedule 1 of the <i>Planning and Development</i>			
ASSESSABLE DEVELOPMENT Development application required				
MINIMUM ASSESSMENT TRACK CODE Development application required and assessed in the Code Track				
Development	Code			
•	pment identified.			
	SESSMENT TRACK MERIT			
Development application required and assess	ed in the Merit Track, unless specified in Schedule 4 (as Impact Track) or listed as prohibited in the Site			
	section below			
Development	Code			
Agriculture				
Ancillary use				
Animal care facility				
Animal husbandry				
Caravan park/camping ground				
Cemetery				
Communications facility				
Community activity centre				
Defence installation				
Demolition				
Educational establishment				
Emergency services facility				
Farm Tourism				
Health facility				
Land management facility MAJOR UTILITY INSTALLATION				
MAJOR UTILITY INSTALLATION Minor use	Non-Urban Zones Development Code			
Minor use Municipal depot				
Nature conservation area				
Outdoor recreation facility				
Parkland				
Place of worship				
Residential care accommodation				
Road				
Scientific research establishment				
Sign				
Subdivision				
Supportive housing				
Temporary use				
Tourist facility				
Transport depot				
Veterinary hospital	_			
Woodlot				

	evelopments that may be appr the additional developments a	oved subject to assessment. These	
Site Identifier	Additional Development	Code	
Deakin Section 65 Block 1 and 3 (Figure 1)	Australian Mint		
	Car park		
	Freight transport facility		
	General industry	-	
	Hazardous industry	-	
	Hazardous waste facility	-	
	Incineration facility		
Jerrabomberra Blocks 182,	Light industry		
2100, 2099, 2000 and 2101	Offensive industry	-	
(Figure 2)	Recycling facility		
	Recycling facility Recyclable materials		
	collection		
	Store	-	
	Warehouse		
		Non-Urban Zones Development	
Land a scheme Dis d. 0004	Waste transfer station	Code	
Jerrabomberra Block 2031 (Figure 3)	Mining industry	_	
Jerrabomerra Block 2113	Land fill site	_	
(Figure 4)	Waste transfer station	_	
Lyneham and District of Gungahlin (Figure 5)	Place of assembly	_	
Pialligo Area 'a' (Figure 6)	Bulk landscape supplies	_	
	Retail plant nursery	_	
Pialligo Area 'b' (Figure 6)	Produce market	_	
Pialligo Sections 23, 24, 25 & 26 (Figure 3)	Mining Industry		
Symonston Area 'a' (Figure 7)	Cultural facility		
Symonston Area 'b' (Figure 7)	Mobile home park		
	IINIMUM ASSESSMENT TR IMPACT Dication required and assessed		
	Dication required and assessed		
•	Development Code		
Corrections facility	Non-Urban 2	Zones Development Code	
	n Exempt, Code Track or Merit er an existing lease, (see secti		
2. A development that would be permissible under the National Capital Plan but which is identified as prohibited development in this Table.			
3. Development specified in Schedule 4 of the Planning and Development Act 2007 and not listed as prohibited development in this Table.			
4. Development declared under Section 123 and Section 124 of the Planning and Development Act 2007 and not listed as prohibited development in this Table.			
5. Any development not listed in this Table.			
<b>PROHIBITED</b> A development application can not be made			

Any development not listed as assessable development in this Table and that appears in Volume 2 Section 3 – Definitions are prohibited, ie: Airport Liquid fuel depot

NI2008-27

9.1 NUZ1 – Broadacre Zone Development Table Effective: 31 March 2008 page 3

Aquatic recreation facility	Light industry	
Boarding house	Mining industry	
Bulk landscape supplies	Mobile home park	
Business agency	Motel	
Caretakers residence	Multi-unit housing	
Car park	Offensive industry	
Child care centre	Office	
Civic administration	Overnight camping area	
Club	Pedestrian plaza	
Community theatre	Place of assembly	
Commercial accommodation unit	Plant and equipment hire establishment	
Craft workshop	Plantation forestry	
Cultural facility	Playing field	
Drink establishment	Produce market	
Drive-in cinema	Public agency	
Financial establishment	Public transport facility	
Freight transport facility	Railway use	
Funeral parlour	Recyclable materials collection	
General industry	Recycling facility	
Group or organized camp	Religious associated use	
Guest house	Relocatable unit	
Habitable suite	Restaurant	
Hazardous industry	Sand and gravel extraction	
Hazardous waste facility	Service station	
Home business	SHOP	
Hospital	Stock/sale yard	
Hotel	Store	
Incineration facility	Tourist resort	
Indoor entertainment facility	Vehicle sales	
Indoor recreation facility	Warehouse	
Industrial trades	Waste transfer station	
Land fill site	Zoological facility	
Specific areas have developments that are prohibited in those areas. These areas and the		
additional developments are listed below		

Site Identifier	Development
Jerrabomberra Blocks 182, 2100, 2099, 2000 and 2101 (Figure 2)	Agriculture
	Animal care facility
	Animal husbandry
	Caravan park/camping ground
	Cemetery
	Community activity centre
	Corrections facility
	Educational establishment
	Farm tourism
	Health facility
	Land management facility
	Municipal depot
	Nature conservation area
	Outdoor recreation facility
	Place of worship
	Road
	Scientific research establishment
	Residential care accomodation
	Tourist facility

	Transport depot
Jerrabomberra Blocks 182, 2100, 2099, 2000 and 2101 (Figure 2)	Veterinary hospital
	Woodlot
Pialligo Areas 'a' and 'b' (Figure 6)	Caravan park/camping ground
	Cemetery
	Communications facility
	Community activity centre
	Corrections facility
	Defence installation
	Educational establishment
	Emergency services facility
	Health facility
	Land management facility
	MAJOR UTILITY INSTALLATION
	Municipal depot
	Place of worship
	Residential care accommodation
	Road
	Scientific research establishment
	Supportive housing
	Tourist facility
	Transport depot
	Woodlot
	Animal care facility
Pialligo Area 'b' (Figure 6)	Animal husbandry
5 ( 5 /	Veterinary hospital
	Animal care facility
	Caravan park/camping ground
	Cemetery
	Communications facility
	Community activity centre
	Corrections facility
	Defence installation
	Emergency services facility
	Health facility
	Land management facility
Symonston Area 'a' (Figure 7)	MAJOR UTILITY INSTALLATION
	Municipal depot
	Place of worship
	Residential care accommodation
	Road
	Scientific research establishment
	Supportive housing
	Tourist facility
	Transport depot
	Veterinary hospital
	Woodlot
	wooulot

### OTHER CODES PRECINCT CODES

Where a proposal is within an area covered by one of the following Precinct Codes, that Code applies in addition to any specified Development Code:

#### No Codes identified

NI2008-27

9.1 NUZ1 – Broadacre Zone Development Table Effective: 31 March 2008 page 5

GENERAL CODES		
The following General Codes may be called up by Development Codes as relevant considerations in assessing a Development Application:		
Access and Mobility	Parking and Vehicular Access	
Bicycle Parking	Planning for Bushfire Risk Mitigation	
Communications Facilities and Associated Infrastructure	Signs	
Community and Recreation Facilities Location	Water Sensitive Urban Design	
Crime Prevention Through Environmental Design	Water Use and Catchment	

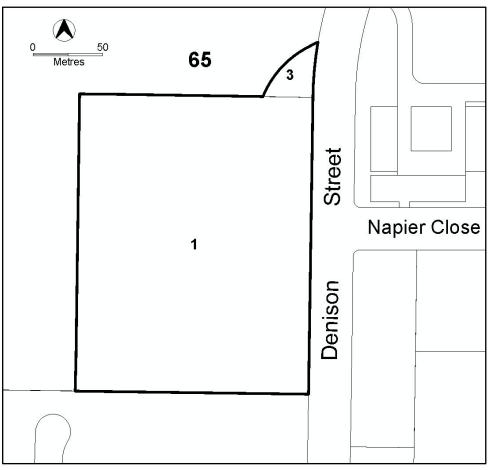


Figure 1 Australian Mint, Deakin

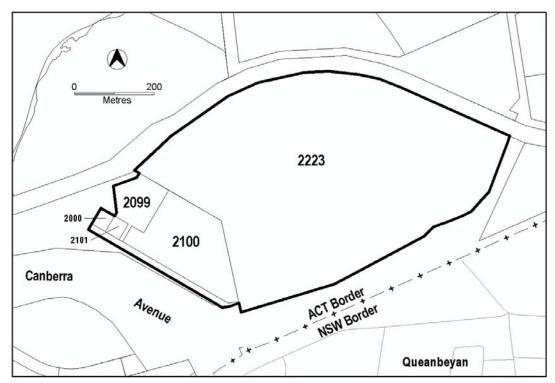
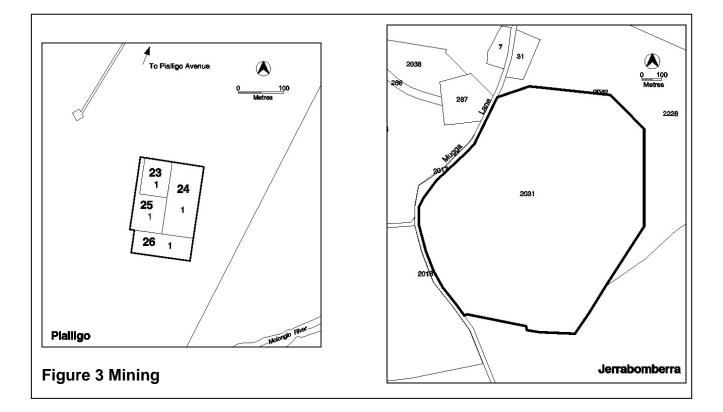


Figure 2 Harman Industrial Area, Jerrabomberra



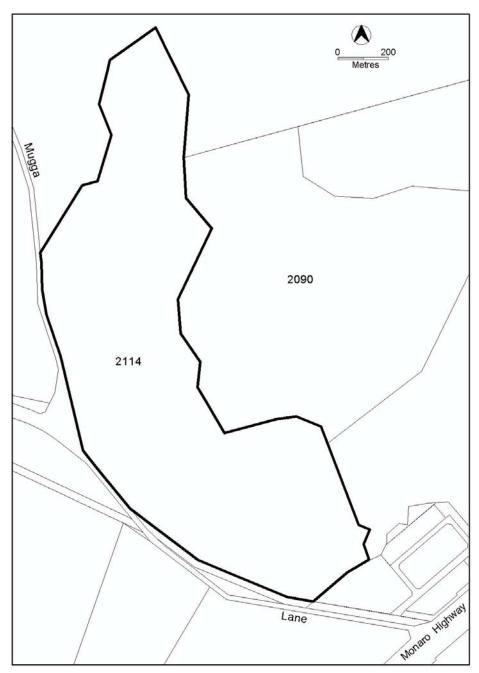
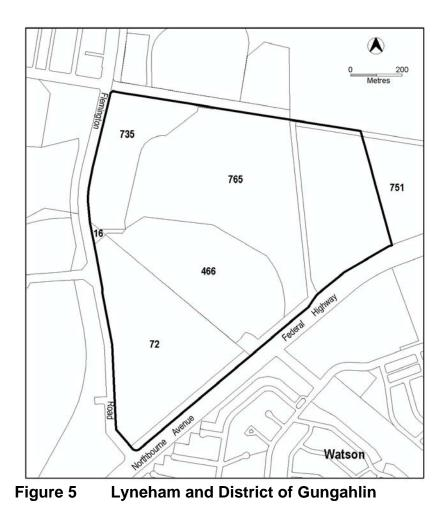
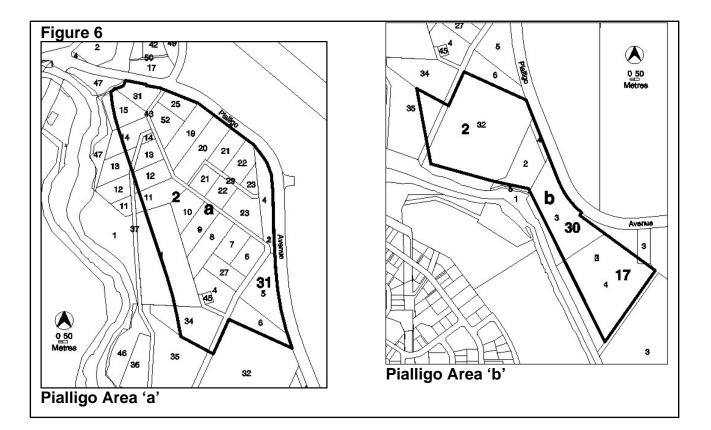
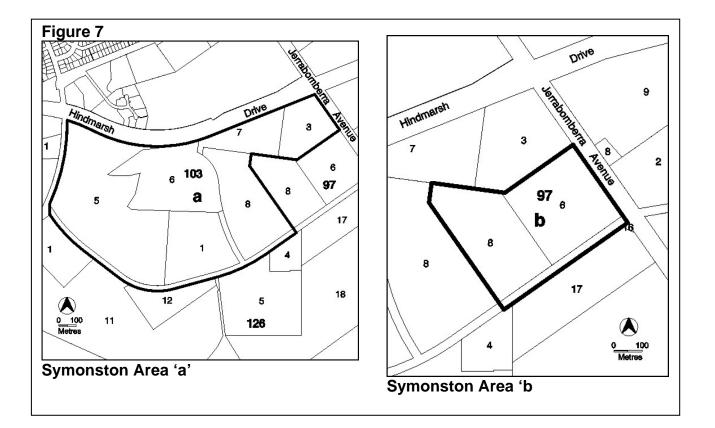


Figure 4 Mugga Lane Landfill, Jerrabomberra







9.1 NUZ1 – Broadacre Zone Development Table Effective: 31 March 2008