NUZ1 – Broadacre Zone

Zone Objectives

- a) Make provision in a predominantly rural landscape setting for a range of uses which require larger sites and/or a location outside urban areas
- b) Make provision for activities requiring clearance zones or protection from conflicting development
- c) Ensure that development does not adversely impact or visually intrude on the landscape and environmental quality of the locality
- d) Ensure, where appropriate, that development and the use of land does not undermine the future use of land which may be required for urban and other purposes

NUZ1 – Broadacre Zone Development Table

| EXEMPT Development approval not required, may need building approval Exempt Development identified in Section 20 and Schedule 1 of the <i>Planning and Development</i> | | |
|---|---|--|
| Regulation 2008. | | |
| ASSESSABL | E DEVELOPMENT | |
| ÷ | application required | |
| | SESSMENT TRACK | |
| | CODE | |
| · · · · | ired and assessed in the Code Track | |
| Development | pment identified. | |
| | pment dennied. | |
| MINIMUM AS | SESSMENT TRACK | |
| | MERIT | |
| | ed in the Merit Track, unless specified in Schedule 4 | |
| | (as Impact Track) or listed as prohibited in the Site | |
| Development | c section below | |
| Agriculture | Code | |
| Ancillary use | | |
| Animal care facility | — | |
| Animal husbandry | — | |
| Caravan park/camping ground | — | |
| Cemetery | | |
| Communications facility | | |
| Community activity centre | | |
| Defence installation | | |
| Demolition | | |
| Educational establishment | | |
| Emergency services facility | | |
| Farm Tourism | | |
| Health facility | | |
| Land management facility | | |
| MAJOR UTILITY INSTALLATION | Non Urban Zanas Davalanment Cada | |
| Minor use Municipal depot | Non-Urban Zones Development Code | |
| Nature conservation area | — | |
| Outdoor recreation facility | — | |
| Parkland | — | |
| Place of worship | — | |
| Residential care accommodation | | |
| Road | | |
| Scientific research establishment | | |
| Sign | | |
| Subdivision | _ | |
| Supportive housing | | |
| Temporary use | | |
| Tourist facility | | |
| Transport depot | | |
| Veterinary hospital Woodlot | | |
| | | |

| | evelopments that may be approtent the additional developments and | oved subject to assessment. These | | |
|--|---|-----------------------------------|--|--|
| Site Identifier | Additional Development | Code | | |
| Deakin Section 65 Block 1 and 3 (Figure 1) | Australian Mint | | | |
| | Car park | | | |
| | Freight transport facility | | | |
| | General industry | | | |
| | Hazardous industry | | | |
| | Hazardous waste facility | | | |
| Jerrabomberra Blocks 182, | Incineration facility | | | |
| 2100, 2099, 2000 and 2101 | Light industry | | | |
| (Figure 2) | Offensive industry | | | |
| | Recycling facility | | | |
| | Recyclable materials | | | |
| | collection | | | |
| | Store | | | |
| | Warehouse | Non-Urban Zones Development | | |
| | Waste transfer station | Code | | |
| Jerrabomberra Block 2031 (Figure 3) | Mining industry | | | |
| Jerrabomerra Block 2114 | Land fill site | | | |
| (Figure 4) | Waste transfer station | | | |
| Lyneham and District of Gungahlin (Figure 5) | Place of assembly | - | | |
| Pialligo Area 'a' (Figure 6) | Bulk landscape supplies | | | |
| | Retail plant nursery | | | |
| Pialligo Area 'b' (Figure 6) | Produce market | | | |
| Pialligo Sections 23, 24, 25 & 26 (Figure 3) | Mining Industry | | | |
| Symonston Area 'a' (Figure 7) | Cultural facility | | | |
| Symonston Area 'b' (Figure 7) | Mobile home park | | | |
| MINIMUM ASSESSMENT TRACK IMPACT | | | | |
| Development app | plication required and assessed | | | |
| Development | | Code | | |
| Corrections facility | Non-Urban 2 | Zones Development Code | | |
| A development that is not an Exempt, Code Track or Merit Track development where the development is allowed under an existing lease, (see section 134 of the Planning and Development Act 2007). | | | | |
| 2. A development that would be permissible under the National Capital Plan but which is identified as prohibited development in this Table. | | | | |
| 3. Development specified in Schedule 4 of the Planning and Development Act 2007 and not listed as prohibited development in this Table. | | | | |
| 4. Development declared under Section 123 and Section 124 of the Planning and Development Act 2007 and not listed as prohibited development in this Table. | | | | |
| 5. Any development not listed in this Table. | | | | |

| | HIBITED cation can not be made |
|---|---|
| Development listed below is prohibited developr | nent except where it is an ancillary use, minor use |
| or temporary use as defined in Volume 2 Sectio | |
| Airport | Liquid fuel depot |
| Aquatic recreation facility | Light industry |
| Boarding house | Mining industry |
| Bulk landscape supplies | Mobile home park |
| Business agency | Motel |
| Caretakers residence | Multi-unit housing |
| Car park | Offensive industry |
| Child care centre | Office |
| Civic administration | Overnight camping area |
| Club | Pedestrian plaza |
| Community theatre | Place of assembly |
| Commercial accommodation unit | Plant and equipment hire establishment |
| Craft workshop | Plantation forestry |
| Cultural facility | Playing field |
| Drink establishment | Produce market |
| Drive-in cinema | Public agency |
| Financial establishment | Public transport facility |
| Freight transport facility | Railway use |
| Funeral parlour | Recyclable materials collection |
| General industry | Recycling facility |
| Group or organized camp | Religious associated use |
| Guest house | Relocatable unit |
| Habitable suite | Restaurant |
| Hazardous industry | Sand and gravel extraction |
| Hazardous waste facility | Service station |
| Home business | SHOP |
| Hospital | Stock/sale yard |
| Hotel | Store |
| Incineration facility | Tourist resort |
| Indoor entertainment facility | Vehicle sales |
| Indoor recreation facility | Warehouse |
| Industrial trades | Waste transfer station |
| Land fill site | Zoological facility |
| Specific cross have developments that are u | archibited in these grass. These grass and the |
| | prohibited in those areas. These areas and the ments are listed below |
| Site Identifier | Development |
| Jerrabomberra Blocks 182, 2100, 2099, 2000 | Agriculture |
| and 2101 (Figure 2) | Animal care facility |
| | Animal husbandry |
| | Caravan park/camping ground |
| | Cemetery |
| | Community activity centre |
| | Corrections facility |
| | Educational establishment |
| | Farm tourism |
| | Health facility |
| | Land management facility |
| | Municipal depot |

Nature conservation area Outdoor recreation facility

| | Place of worship |
|---|-----------------------------------|
| | Road |
| | Scientific research establishment |
| | Residential care accomodation |
| | Tourist facility |
| | Transport depot |
| Jerrabomberra Blocks 182, 2100, 2099, 2000 and 2101 (Figure 2) | Veterinary hospital |
| | Woodlot |
| | Caravan park/camping ground |
| | Cemetery |
| | Communications facility |
| | Community activity centre |
| | Corrections facility |
| | Defence installation |
| | Educational establishment |
| | |
| | Emergency services facility |
| | Health facility |
| Pialligo Areas 'a' and 'b' (Figure 6) | Land management facility |
| | MAJOR UTILITY INSTALLATION |
| | Municipal depot |
| | Place of worship |
| | Residential care accommodation |
| | Road |
| | Scientific research establishment |
| | Supportive housing |
| | Tourist facility |
| | Transport depot |
| | Woodlot |
| | Animal care facility |
| Pialligo Area 'b' (Figure 6) | Animal husbandry |
| | Veterinary hospital |
| | Animal care facility |
| | Caravan park/camping ground |
| | Cemetery |
| | Communications facility |
| | Community activity centre |
| | Corrections facility |
| | Defence installation |
| | Emergency services facility |
| | Health facility |
| | Land management facility |
| Symonston Area 'a' (Figure 7) | MAJOR UTILITY INSTALLATION |
| Symonston Area a (rigure /) | Municipal depot |
| | Place of worship |
| | Residential care accommodation |
| | Road |
| | Scientific research establishment |
| | |
| | Supportive housing |
| | Tourist facility |
| | Transport depot |
| | Veterinary hospital |
| | Woodlot |

OTHER CODES

PRECINCT CODES

Where a proposal is within an area covered by one of the following Precinct Codes, that Code applies in addition to any specified Development Code:

No Codes identified

GENERAL CODES

The following General Codes may be called up by Development Codes as relevant considerations in assessing a Development Application:

| Access and Mobility | Parking and Vehicular Access |
|--|---------------------------------------|
| Bicycle Parking | Planning for Bushfire Risk Mitigation |
| Communications Facilities and Associated Infrastructure | Signs |
| Community and Recreation Facilities Location | Water Sensitive Urban Design |
| Crime Prevention Through Environmental Design | Water Use and Catchment |

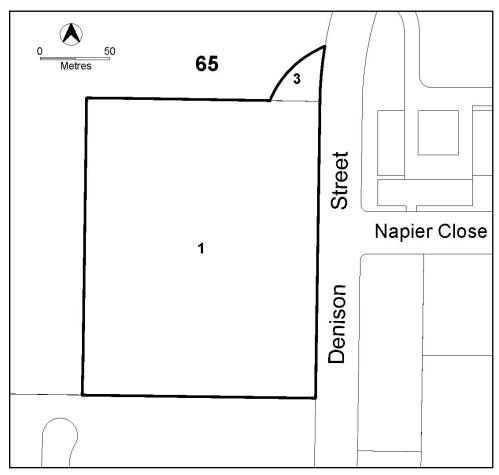


Figure 1 Australian Mint, Deakin

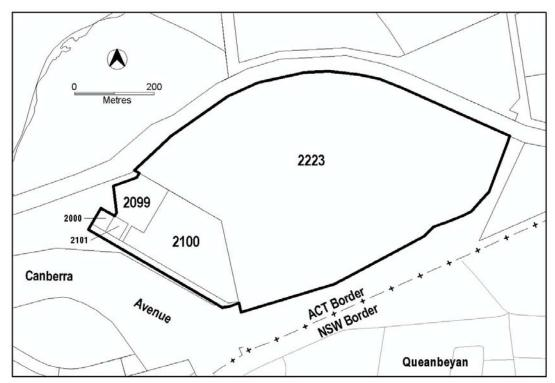
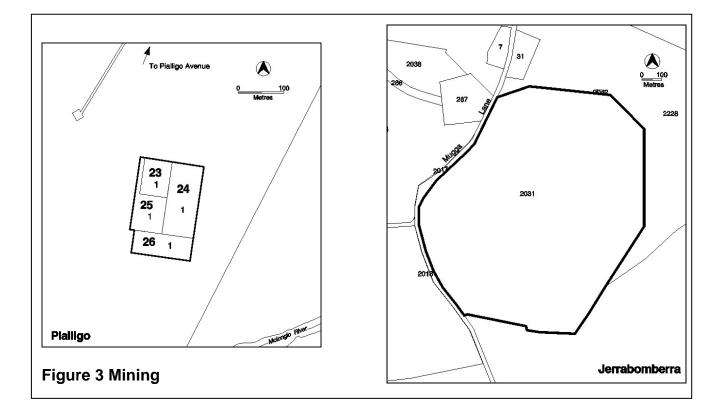


Figure 2 Harman Industrial Area, Jerrabomberra



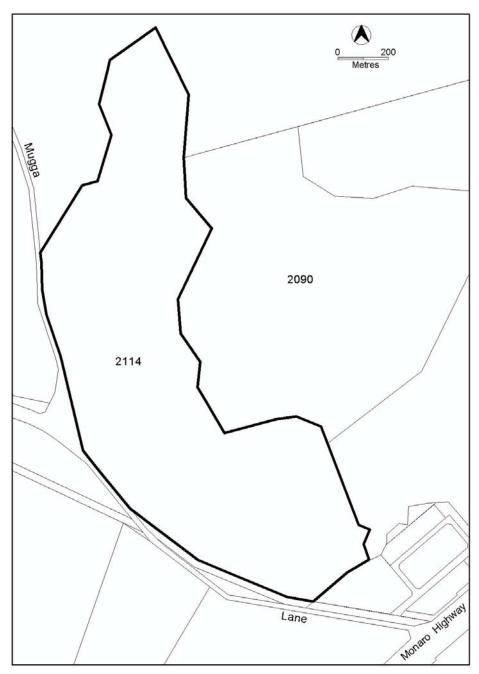
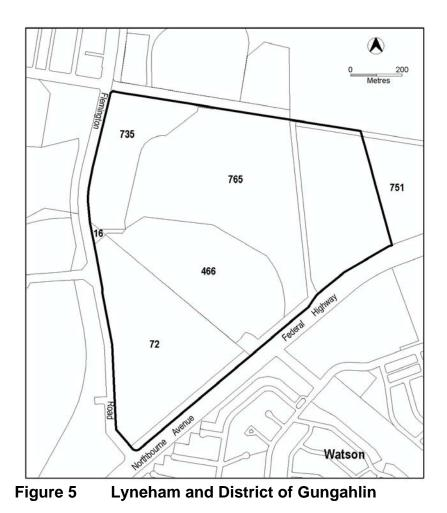
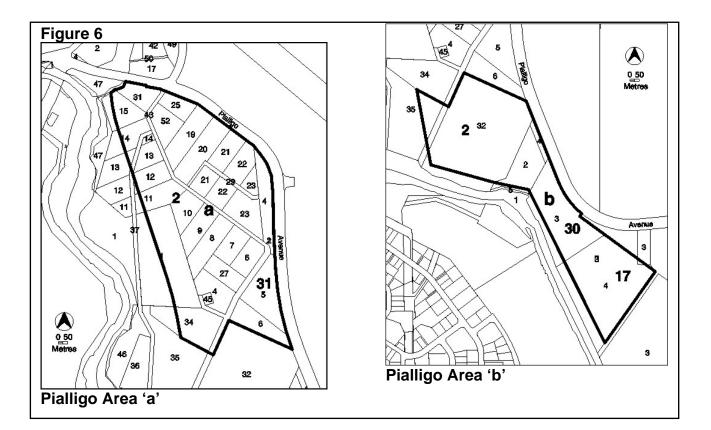
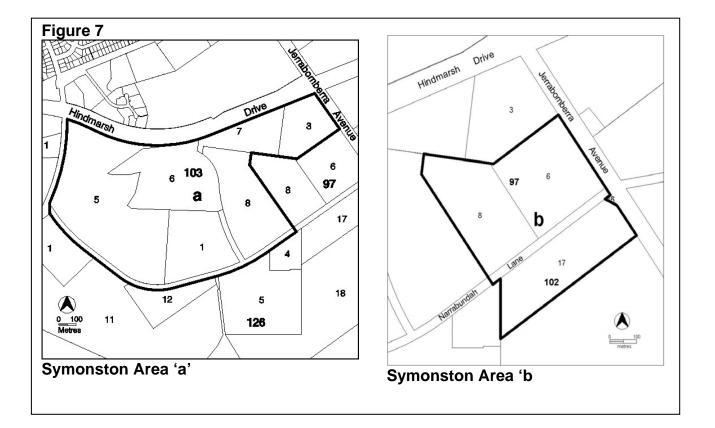


Figure 4 Mugga Lane Landfill, Jerrabomberra







9.1 NUZ1 – Broadacre Zone Development Table Effective: 21 November 2008