### CZ2 – Business Zone

#### **Zone Objectives**

- a) Provide for office and business sites that are accessible to public transport and convenience retailing and services
- b) Provide a diverse range of accommodation sizes and locations for offices close to the retail core
- c) Encourage provision of convenient outlets for goods, services and facilities to meet the needs of the workforce
- d) Create vibrant lively pedestrian routes and public spaces
- e) Ensure a high quality urban environment through use of sustainable design and materials and maintain a high level of amenity for employees and the public

## **CZ2 – Business Zone Development Table**

EXEMPT DEVELOPMENT Development approval not required, may need building approval Exempt Development identified in Section 20 and Schedule 1 of the Planning and Development Regulation 2008.		
ASSESSABLE	DEVELOPMENT	
	oplication required	
	SSMENT TRACK	
	DDE	
Development application require	d and assessed in the Code Track	
Development	Code	
No developm	nent identified.	
	ERIT	
	l in the Merit Track, unless specified in Schedule 4	
	s Impact Track) or listed as prohibited in the Site	
Development	Code	
Ancillary use	Code	
Car park		
Civic administration		
Club		
COMMERCIAL ACCOMMODATION USE		
Communications facility		
COMMUNITY USE		
Consolidation		
Craft workshop		
Demolition		
Drink establishment	No development code applies. Refer to the	
Emergency services facility	relevant Precinct Code.	
Indoor entertainment facility		
Indoor recreation facility		
Minor use		
NON RETAIL COMMERCIAL		
Outdoor recreation facility		
Parkland		
Pedestrian plaza		
Place of assembly		
Public transport facility Recyclable materials collection		
RESIDENTIAL USE	Residential Zones Single Dwelling Housing	
	Development Code	
	Residential Zones Multi Unit Housing	
	Development Code	
	Relevant Precinct Code	
Restaurant	No development code applies. Refer to the	
SHOP	relevant Precinct Code.	
Sign	Signs General Code	
Subdivision	No development code applies. Refer to the	
Temporary use	relevant Precinct Code.	
Tourist facility		

MINIMUM ASSESSMENT TRACK MERIT			
Development application required and assessed in the Merit Track, unless specified in Schedule 4			
of the Planning and Development Act 2007 (as Impact Track) or listed as prohibited in the Site Specific section below			
	evelopments that may be appro the additional developments a	oved subject to assessment. These re listed below	
Site Identifier	Additional Development	Code	
Belconnen Section 43 Block 2, Section 44 Blocks 10 and 11, Section 50 Blocks 7 and 8 and Section 152 Blocks 5 and 6 (refer Town Centre Precinct Code)	Service station		
Deakin, All blocks (Figure 1)	Defence installation		
	Scientific research establishment		
Griffith Sections 18, 19, 25, 26, 84 and 87, Kingston Section 14 and Fyshwick Section 6 (Canberra Avenue Corridor) (Figure 3)	Scientific research establishment		
Griffith Section 19 Block 2 and Section 25 Blocks 1 and 2 (Figure 3)	Service station	No development code applies. Refer to the relevant	
Group Centres (refer Group	Funeral parlour	Precinct Code.	
Centres Precinct Code)	Light industry Veterinary hospital	-	
Group Centres (refer Group Centres Precinct Code) except Griffith Section 2 and Kingston Sections 19, 20 and 22	Service station		
Kambah Sections 274, 275	Service station		
and 277 (Drakeford Drive Corridor) (Figure 4)	Store Scientific research establishment	-	
Phillip Section 1 Block 7	Warehouse		
(Yamba Drive Corridor) (Figure 5)	Scientific research establishment		
MINIMUM ASSESSMENT TRACK IMPACT Development application required and assessed in the Impact Track.			
1. A development that is not ar	n Exempt, Code Track or Merit er an existing lease, (see section	Track development where the	
2. A development that would b identified as prohibited deve	e permissible under the Nation lopment in this Table.	al Capital Plan but which is	
<ol> <li>Development specified in Schedule 4 of the Planning and Development Act 2007 and not listed as prohibited development in this Table.</li> </ol>			
4. Development declared under Section 123 and Section 124 of the Planning and Development Act 2007 and not listed as prohibited development in this Table.			
5. Any development not listed in this Table.			

#### PROHIBITED DEVELOPMENT A development application can not be made

	lication can not be made	
Development listed below is prohibited development except where it is an ancillary use, minor use or temporary use as defined in Volume 2 Section 3 – Definitions.		
Agriculture	Mining industry	
Airport	Mobile home park	
Animal care facility	Municipal depot	
Animal husbandry	Nature conservation area	
Aquatic recreation facility	Offensive industry	
Boarding house	Overnight camping area	
Bulk landscape supplies	Plant and equipment hire establishment	
Caravan park/camping ground	Plantation forestry	
Cemetery	Playing field	
Corrections facility	Produce market	
Defence installation	Railway use	
Drive-in cinema	Recycling facility	
Farm Tourism	Road	
Freight transport facility	Sand and gravel extraction	
Funeral parlour	Scientific research establishment	
General industry	Scientific research establishment	
Group or organised camp		
	Stock/sale yard	
Hazardous industry	Store Transport donot	
Hazardous waste facility	Transport depot Vehicle sales	
Incineration facility		
Industrial trades	Veterinary hospital	
Land fill site	Warehouse	
Land management facility	Waste transfer station	
Light industry (except for Craft workshop)	Woodlot	
Liquid fuel depot	Zoological facility	
MAJOR UTILITY INSTALLATION		
Specific areas have developments that are additional develop	prohibited in those areas. These areas and the ments are listed below	
Specific areas have developments that are additional develop Site Identifier	ments are listed below Development	
Specific areas have developments that are additional develop Site Identifier Braddon Section 18 and 19 (City Centre)	Development       Place of assembly	
Specific areas have developments that are additional develop Site Identifier	Place of worship	
Specific areas have developments that are additional develop Site Identifier Braddon Section 18 and 19 (City Centre) (Figure 6)	Development         Place of assembly         Place of worship         SHOP (except for Personal services)	
Specific areas have developments that are additional develop Site Identifier Braddon Section 18 and 19 (City Centre) (Figure 6) Braddon Section 21 and 29 (City Centre)	Place of worship	
Specific areas have developments that are additional develop Site Identifier Braddon Section 18 and 19 (City Centre) (Figure 6)	Development         Place of assembly         Place of worship         SHOP (except for Personal services)	
Specific areas have developments that are additional develop Site Identifier Braddon Section 18 and 19 (City Centre) (Figure 6) Braddon Section 21 and 29 (City Centre)	Development         Development         Place of assembly         Place of worship         SHOP (except for Personal services)         Club	
Specific areas have developments that are additional develop Site Identifier Braddon Section 18 and 19 (City Centre) (Figure 6) Braddon Section 21 and 29 (City Centre)	Development         Development         Place of assembly         Place of worship         SHOP (except for Personal services)         Club         COMMERCIAL ACCOMMODATION USE	
Specific areas have developments that are additional develop Site Identifier Braddon Section 18 and 19 (City Centre) (Figure 6) Braddon Section 21 and 29 (City Centre)	Development         Development         Place of assembly         Place of worship         SHOP (except for Personal services)         Club         COMMERCIAL ACCOMMODATION USE         Community theatre	
Specific areas have developments that are additional develop Site Identifier Braddon Section 18 and 19 (City Centre) (Figure 6) Braddon Section 21 and 29 (City Centre)	Development         Development         Place of assembly         Place of worship         SHOP (except for Personal services)         Club         COMMERCIAL ACCOMMODATION USE         Community theatre         Cultural facility	
Specific areas have developments that are additional develop Site Identifier Braddon Section 18 and 19 (City Centre) (Figure 6) Braddon Section 21 and 29 (City Centre)	Development         Place of assembly         Place of worship         SHOP (except for Personal services)         Club         COMMERCIAL ACCOMMODATION USE         Community theatre         Cultural facility         Drink establishment         Educational establishment	
Specific areas have developments that are additional develop Site Identifier Braddon Section 18 and 19 (City Centre) (Figure 6) Braddon Section 21 and 29 (City Centre)	Development         Place of assembly         Place of worship         SHOP (except for Personal services)         Club         COMMERCIAL ACCOMMODATION USE         Community theatre         Cultural facility         Drink establishment         Educational establishment         Emergency services facility	
Specific areas have developments that are additional develop Site Identifier Braddon Section 18 and 19 (City Centre) (Figure 6) Braddon Section 21 and 29 (City Centre)	Development         Place of assembly         Place of worship         SHOP (except for Personal services)         Club         COMMERCIAL ACCOMMODATION USE         Community theatre         Cultural facility         Drink establishment         Educational establishment         Emergency services facility         Financial establishment	
Specific areas have developments that are additional develop Site Identifier Braddon Section 18 and 19 (City Centre) (Figure 6) Braddon Section 21 and 29 (City Centre)	Development           Place of assembly           Place of worship           SHOP (except for Personal services)           Club           COMMERCIAL ACCOMMODATION USE           Community theatre           Cultural facility           Drink establishment           Educational establishment           Emergency services facility           Financial establishment           Indoor entertainment facility	
Specific areas have developments that are additional develop Site Identifier Braddon Section 18 and 19 (City Centre) (Figure 6) Braddon Section 21 and 29 (City Centre)	Development           Place of assembly           Place of worship           SHOP (except for Personal services)           Club           COMMERCIAL ACCOMMODATION USE           Community theatre           Cultural facility           Drink establishment           Educational establishment           Emergency services facility           Financial establishment           Indoor entertainment facility           Indoor recreation facility	
Specific areas have developments that are additional develop Site Identifier Braddon Section 18 and 19 (City Centre) (Figure 6) Braddon Section 21 and 29 (City Centre)	Development           Place of assembly           Place of worship           SHOP (except for Personal services)           Club           COMMERCIAL ACCOMMODATION USE           Community theatre           Cultural facility           Drink establishment           Educational establishment           Emergency services facility           Financial establishment           Indoor entertainment facility	
Specific areas have developments that are additional develop Site Identifier Braddon Section 18 and 19 (City Centre) (Figure 6) Braddon Section 21 and 29 (City Centre)	Development         Place of assembly         Place of worship         SHOP (except for Personal services)         Club         COMMERCIAL ACCOMMODATION USE         Community theatre         Cultural facility         Drink establishment         Educational establishment         Emergency services facility         Financial establishment         Indoor entertainment facility         Outdoor recreation facility         Place of assembly	
Specific areas have developments that are additional develop Site Identifier Braddon Section 18 and 19 (City Centre) (Figure 6) Braddon Section 21 and 29 (City Centre)	Development           Place of assembly           Place of worship           SHOP (except for Personal services)           Club           COMMERCIAL ACCOMMODATION USE           Community theatre           Cultural facility           Drink establishment           Educational establishment           Emergency services facility           Financial establishment           Indoor entertainment facility           Outdoor recreation facility	
Specific areas have developments that are additional develop Site Identifier Braddon Section 18 and 19 (City Centre) (Figure 6) Braddon Section 21 and 29 (City Centre)	Development         Place of assembly         Place of worship         SHOP (except for Personal services)         Club         COMMERCIAL ACCOMMODATION USE         Community theatre         Cultural facility         Drink establishment         Educational establishment         Emergency services facility         Financial establishment         Indoor entertainment facility         Outdoor recreation facility         Place of assembly	
Specific areas have developments that are additional develop Site Identifier Braddon Section 18 and 19 (City Centre) (Figure 6) Braddon Section 21 and 29 (City Centre)	Development           Place of assembly           Place of worship           SHOP (except for Personal services)           Club           COMMERCIAL ACCOMMODATION USE           Community theatre           Cultural facility           Drink establishment           Educational establishment           Emergency services facility           Financial establishment           Indoor entertainment facility           Outdoor recreation facility           Place of assembly           Place of worship	
Specific areas have developments that are additional develop Site Identifier Braddon Section 18 and 19 (City Centre) (Figure 6) Braddon Section 21 and 29 (City Centre)	Development           Place of assembly           Place of worship           SHOP (except for Personal services)           Club           COMMERCIAL ACCOMMODATION USE           Community theatre           Cultural facility           Drink establishment           Educational establishment           Emergency services facility           Financial establishment           Indoor entertainment facility           Outdoor recreation facility           Place of assembly           Place of worship           Religious associated use	
Specific areas have developments that are additional develop Site Identifier Braddon Section 18 and 19 (City Centre) (Figure 6) Braddon Section 21 and 29 (City Centre)	Development           Place of assembly           Place of worship           SHOP (except for Personal services)           Club           COMMERCIAL ACCOMMODATION USE           Community theatre           Cultural facility           Drink establishment           Educational establishment           Emergency services facility           Financial establishment           Indoor entertainment facility           Outdoor recreation facility           Place of assembly           Place of worship           Religious associated use           Restaurant	

PROHIBITED DEVELOPMENT A development application can not be made		
Site Identifier	Development	
Deakin (Figure 1)	Indoor entertainment facility	
	Tourist facility	
	Tourist resort	
Deakin except on Section 35 Blocks 2 and 28	COMMERCIAL ACCOMMODATION USE	
(Figure 1)	RESIDENTIAL USE	
Deakin except on Section 35 Block 28 (Figure 1)	Club	
Deakin Section 35 Block 27 (Figure 1)	All uses except Health facility	
Griffith Section 18 19 25 26 84 and 87	Drink establishment	
(Canberra Avenue Corridor) (Figure 3) Kambah Section 274, 275 and 277 (Drakeford	Indoor entertainment facility	
Drive Corridor) (Figure 4) Kingston Section 14 Fyshwick Section 6	Tourist facility	
(Canberra Avenue Corridor) (Figure 3)	Tourist resort	
Griffith Section 2 (Manuka Group Centre)	Club	
(Figure 2)	Drink establishment	
Kingston Section 19 and 20 (Kingston Group	Indoor entertainment facility	
Centre) (Figure 2)	Indoor recreation facility	
	Restaurant	
	Shop (except for Arts, craft and sculpture dealer	
	and Personal services)	
	Tourist facility	
Kingston Section 22 (Kingston Group Centre)	Tourist resort Club	
(Figure 2)	Drink establishment	
(	Indoor entertainment facility	
Mawson Section 57 (Mawson Group Centre)	SHOP (except for Arts, craft and sculpture	
(Figure 9)	dealer and Personal services)	
Phillip Section 23, 79 part and 104 (Woden Town Centre) (Figure 7)	RESIDENTIAL USE	
Phillip Section 1 Block 7 (Yamba Drive	Drink establishment	
Corridor (Figure 5)	Indoor entertainment facility	
	Restaurant (except where ancillary to other	
	permitted use)	
	SHOP	
	Tourist facility	
Turner Section 24, 35 and 45 (City Centre)	COMMERCIAL ACCOMMODATION USE	
(Figure 6)	(except Guest house) Drink establishment	
	Emergency services facility	
	Financial establishment	
	Indoor entertainment facility	
	Place of assembly	
	Restaurant	
	Serviced apartments	
	SHOP	
Turner Section 41 and 43 (City Centre)	Place of assembly	
(Figure 6)	Place of worship	
	SHOP (except for Personal services)	
Wanniassa Section 132, (Erindale Group	SHOP (except for Arts, craft and sculpture	
Centre) (Figure 8)	dealer and Personal services)	

OTHER CODES			
PRECINCT CODES			
Where a proposal is within an area covered by one of the following Precinct Codes, that Code applies in addition to any specified Development Code:			
City Centre Precinct Code	Group Centres Precinct Code		
Town Centres Precinct Code	CZ2 Business Zone Outside Centres Precinct Code		
Northbourne Avenue Precinct Code			
GENERAL CODES			
The following General Codes may be called up by Development Codes as relevant considerations in assessing a Development Application:			
Access and Mobility	Home Business		
Bicycle Parking	Parking and Vehicular Access		
Communications Facilities and Associated Infrastructure	Planning for Bushfire Risk Mitigation		
Community and Recreation Facilities Location Guidelines	Signs		
Crime Prevention Through Environmental Design	Water Ways: Water Sensitive Urban Design		

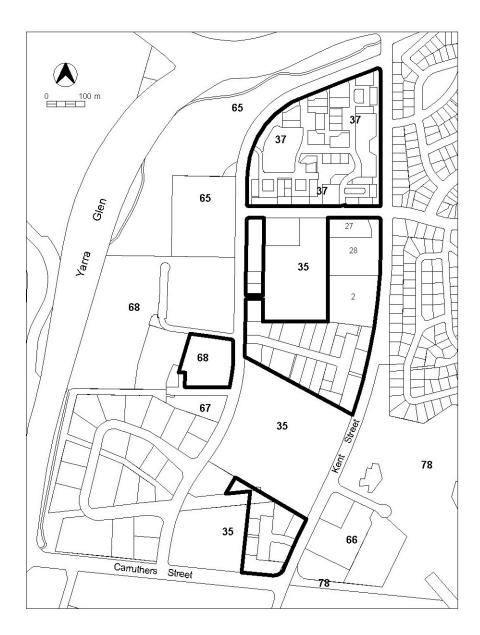


Figure 1 Deakin Office Sites

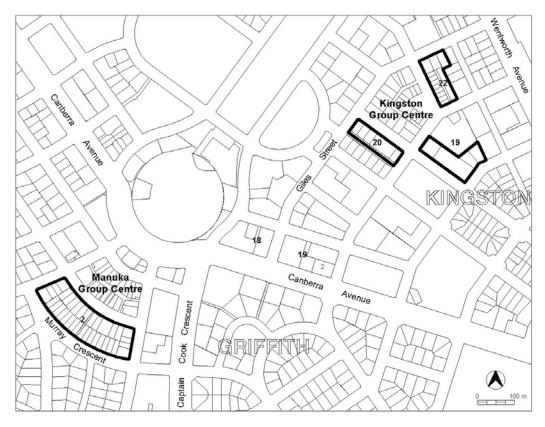


Figure 2 Manuka (Griffith) and Kingston Group Centres

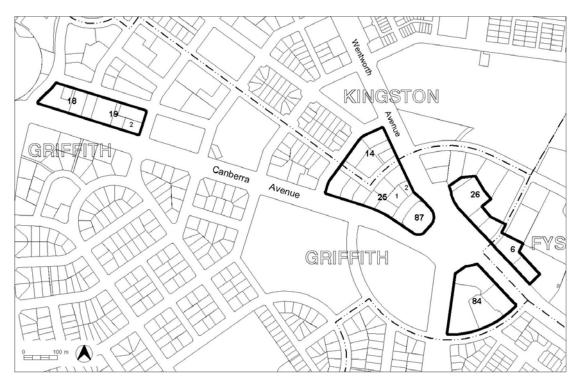


Figure 3 Canberra Avenue Corridor

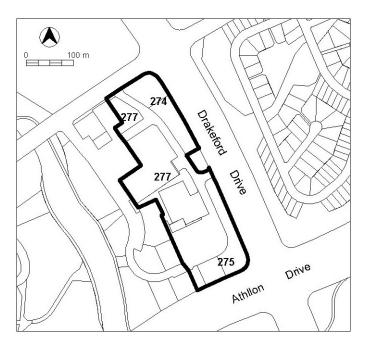


Figure 4 Drakeford Drive Corridor (Kambah)

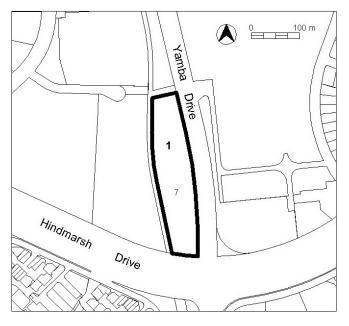
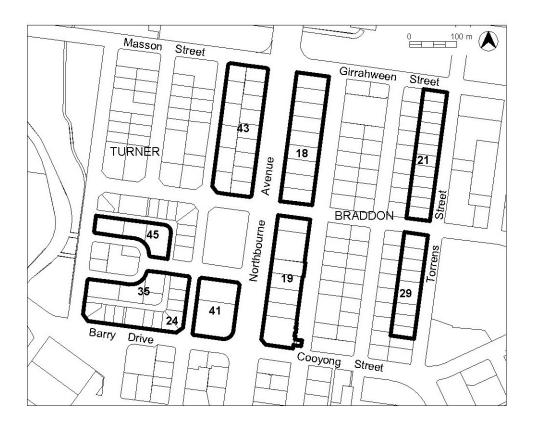


Figure 5 Yamba Drive Corridor (Phillip)



# Figure 6 City Centre (Braddon and Turner)

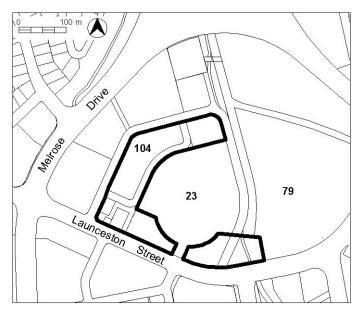


Figure 7 Woden Town Centre (Phillip)

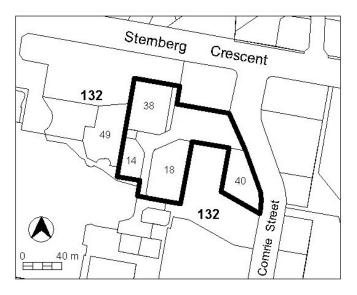


Figure 8 Erindale Group Centre (Wanniassa)

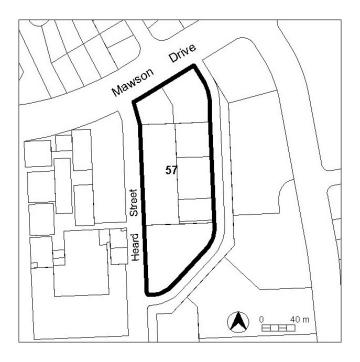


Figure 9 Mawson Group Centre