NUZ1 - Broadacre Zone

Zone Objectives

- a) Make provision in a predominantly rural landscape setting for a range of uses which require larger sites and/or a location outside urban areas
- b) Make provision for activities requiring clearance zones or protection from conflicting development
- c) Ensure that development does not adversely impact or visually intrude on the landscape and environmental quality of the locality
- d) Ensure, where appropriate, that development and the use of land does not undermine the future use of land which may be required for urban and other purposes

NUZ1 – Broadacre Zone Development Table

EXEMPT DEVELOPMENT

Development approval not required, may need building approval

Exempt Development identified in Section 20 and Schedule 1 of the *Planning and Development Regulation 2008*.

ASSESSABLE DEVELOPMENT

Development application required

MINIMUM ASSESSMENT TRACK

CODE

Development application required and assessed in the Code Track

Development Code

No development identified.

MINIMUM ASSESSMENT TRACK

MERIT

Development application required and assessed in the Merit Track, unless specified in Schedule 4 of the Planning and Development Act 2007 (as Impact Track) or listed as prohibited in the Site Specific section below

Development	Code
Agriculture	
Ancillary use	
Animal care facility	
Animal husbandry	
Caravan park/camping ground	
Cemetery	
Communications facility	
Community activity centre	
Consolidation	
Defence installation	
Demolition	
Educational establishment	
Emergency services facility	
Farm Tourism	
Health facility	
Land management facility	
MAJOR UTILITY INSTALLATION	Non Urban Zanas Davidanment Cada
Minor use	Non-Urban Zones Development Code
Municipal depot	
Nature conservation area	
Outdoor recreation facility	
Parkland	
Place of worship	
Residential care accommodation	
Road	
Scientific research establishment	
Service station	
Sign	
Subdivision	
Temporary use	
Tourist facility	
Transport depot	
Veterinary hospital	
Woodlot	

Site Identifier	Additional Development	Code
Deakin Section 65 Block 1 and	Australian Mint	
3 (Figure 1)	Australian Mint	
	Car park	
	Freight transport facility	
	General industry	
	Hazardous industry	
	Hazardous waste facility	
Jerrabomberra Blocks 182,	Incineration facility	
2100, 2099, 2000 and 2101	Light industry	
Figure 2)	Offensive industry	
,	Recycling facility	
	Recyclable materials	
	collection	
	Store	
	Warehouse Waste transfer station	
Jerrabomberra Block 2031	waste transfer station	Non-Urban Zones Developmen
Figure 3)	Mining industry	Code
	Land fill site	
Jerrabomerra Block 2114	Recycling facility	
Figure 4)	Recyclable materials collection	
i igaio i)	Waste transfer station	
unaham and Diatriat of	Waste transfer station	
Lyneham and District of Gungahlin (Figure 5)	Place of assembly	
Pialligo Area 'a' (Figure 6)	Bulk landscape supplies	
	Retail plant nursery	
Pialligo Area 'b' (Figure 6)	Produce market	
Pialligo Sections 23, 24, 25 &	Mining Industry	
26 (Figure 3)		_
Symonston Area 'a' (Figure 7)	Cultural facility	_
Symonston Area 'b' (Figure 7)	Mobile home park	
	IINIMUM ASSESSMENT TI IMPACT	
	olication required and assesse	Code
Development Corrections facility	Non-Urban	Zones Development Code
•	· · · · · · · · · · · · · · · · · · ·	·
	n Exempt, Code Track or Meri er an existing lease, (see sect	t Track development where the ion 134 of the Planning and
A development that would b identified as prohibited deve	e permissible under the Nation dopment in this Table.	nal Capital Plan but which is
Development specified in Solisted as prohibited developr		Development Act 2007 and not
Development declared under Act 2007 and not listed as p	er Section 123 and Section 12	4 of the Planning and Development

5. Any development not listed in this Table.

PROHIBITED DEVELOPMENT

A development application can not be made

Development listed below is prohibited development except where it is listed elsewhere in the Development Table.

Airport Liquid fuel depot
Aquatic recreation facility
Boarding house Mining industry
Bulk landscape supplies Mobile home park
Business agency Motel

Caretakers residence Multi-unit housing
Car park Offensive industry

Child care centre Office

Civic administration Overnight camping area

Club Pedestrian plaza
Community theatre Place of assembly

Commercial accommodation unit Plant and equipment hire establishment

Craft workshop
Cultural facility
Produce market
Public agency

Drive-in cinema Public transport facility

Financial establishment Railway use

Freight transport facility Recyclable materials collection

Funeral parlour Recycling facility

General industry Religious associated use

Group or organized camp

Guest house

Relocatable unit
Restaurant

Habitable suite Sand and gravel extraction

Hazardous industry SHOP

Hazardous waste facility Stock/sale yard

Home business Store

Hospital Supportive housing
Hotel Tourist resort
Incineration facility Vehicle sales
Indoor entertainment facility Warehouse

Indoor recreation facility

Industrial trades

Waste transfer station
Zoological facility

Land fill site

Specific areas have developments that are prohibited in those areas. These areas and the additional developments are listed below

Site Identifier	Development
Jerrabomberra Blocks 2223, 2100, 2099, 2000 and 2101 (Figure 2)	Agriculture
	Animal care facility
	Animal husbandry
	Caravan park/camping ground
	Cemetery
	Community activity centre
	Corrections facility
	Educational establishment
	Farm tourism
	Health facility
	Land management facility
	Municipal depot
	Nature conservation area
	Outdoor recreation facility
	Place of worship

	Road
	Scientific research establishment
	Residential care accomodation
	Tourist facility
	Transport depot
Jerrabomberra Blocks 182, 2100, 2099, 2000 and 2101 (Figure 2)	Veterinary hospital
	Woodlot
	Caravan park/camping ground
	Cemetery
	Communications facility
	Community activity centre
	Corrections facility
	Defence installation
	Educational establishment
	Emergency services facility
	Health facility
	Land management facility
Pialligo Areas 'a' and 'b' (Figure 6)	MAJOR UTILITY INSTALLATION
	Municipal depot
	Place of worship Residential care accommodation
	Road
	Scientific research establishment
	Supportive housing
	Tourist facility
	Transport depot
	Woodlot
Dialling Area (b) (Figure C)	Animal care facility
Pialligo Area 'b' (Figure 6)	Animal husbandry
	Veterinary hospital
	Animal care facility
	Caravan park/camping ground
	Cemetery
	Communications facility
	Community activity centre
	Corrections facility
	Defence installation
	Emergency services facility
	Health facility
0 (1/5: 7)	Land management facility
Symonston Area 'a' (Figure 7)	MAJOR UTILITY INSTALLATION
	Municipal depot
	Place of worship
	Residential care accommodation
	Road
	Scientific research establishment
	Supportive housing
	Tourist facility
	Transport depot
	Veterinary hospital
	Woodlot

OTHER CODES

PRECINCT CODES

Where a proposal is within an area covered by one of the following Precinct Codes, that Code applies in addition to any specified Development Code:

No Codes identified

GENERAL CODES

The following General Codes may be called up by Development Codes as relevant considerations in assessing a Development Application:

Access and Mobility	Parking and Vehicular Access
Bicycle Parking	Planning for Bushfire Risk Mitigation
Communications Facilities and Associated Infrastructure	Signs
Community and Recreation Facilities Location	Water Sensitive Urban Design
Crime Prevention Through Environmental Design	Water Use and Catchment

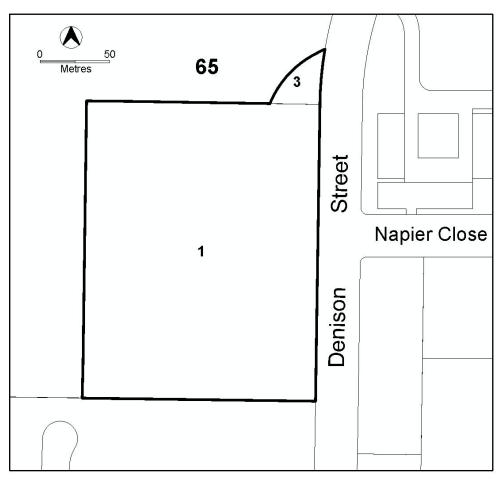


Figure 1 Australian Mint, Deakin

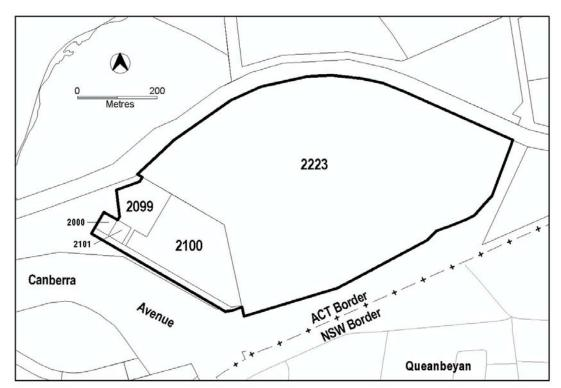
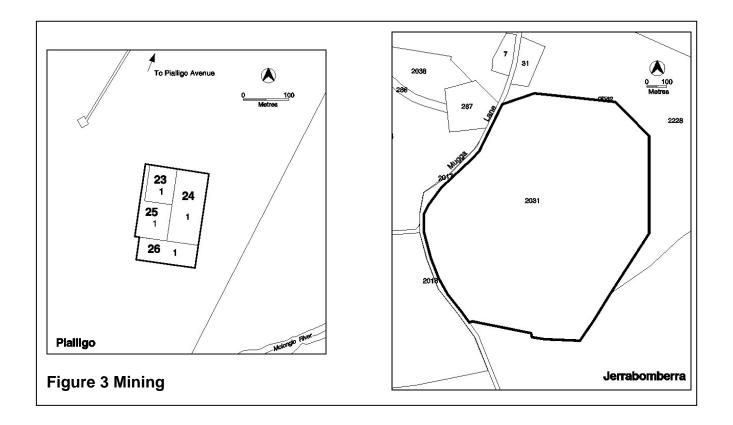


Figure 2 Harman Industrial Area, Jerrabomberra



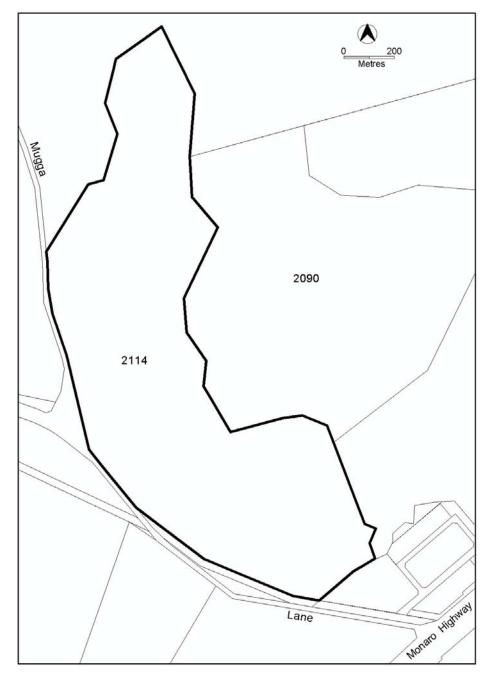


Figure 4 Mugga Lane Landfill, Jerrabomberra

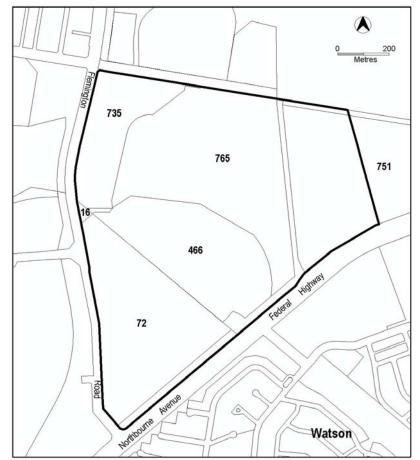
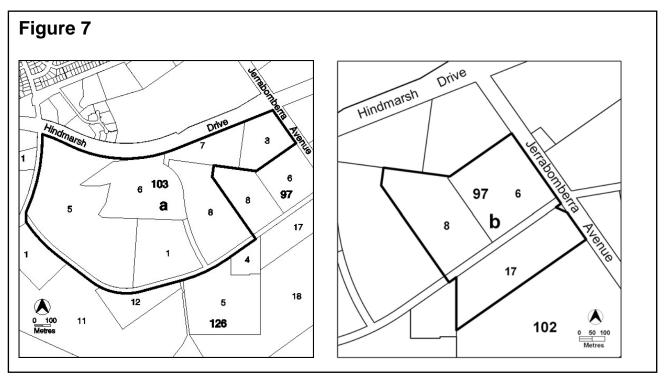


Figure 5 Lyneham and District of Gungahlin



Pialligo 'a'

Pialligo 'b'



Symonston 'a'

Symonston 'b'