

Territory Plan Zones and Overlays

(Refer to the Territory Plan at ACT Legislation Register www.legislation.act .gov.au/ni/2008-27/current/default.asp)

Designated Areas:



See National Capital Plan

Residential:

RZ1 - Suburban RZ2 - Suburban Core RZ3 - Urban Residential RZ4 - Medium Density Residential RZ5 - High Density Residential

Commercial:

CZ1 - Core CZ2 - Business CZ3 - Services CZ4 - Local Centre CZ5 - Mixed Use CZ6 - Leisure and Accommodation

Industrial:



IZ1 - General Industrial

IZ2 - Mixed Use Industrial

Community Facility:



Parks and Recreation:

PRZ1 - Urban Open Space

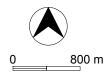
PRZ2 - Restricted Access Recreation

Transport and Services:

TSZ1 - Transport TSZ2 - Services

Non-Urban:

NUZ1 - Broadacre NUZ2 - Rural NUZ3 - Hills, Ridges and Buffer NUZ4 - River Corridor NUZ5 - Mountains and Bushland





Pb - a national park

Ph - a lake

Pc - a nature reserve Pd - a special purpose reserve


Pf - a cemetery or burial ground Pg - the protection of water supply

Pi - a sport and recreation reserve

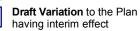
Pe - an urban open space

Education

(refer to Territory Plan part 6 Community Facility Zones)







- Urban Open Space Not Public Land
- Special Requirements apply flanking Main Avenues and Approach Routes (see National Capital Plan)

OODERING STREET ON THE INTERVIEW OF AN INTERV

NOTE:

Е

S

FUA

۷

Х

Suburb Precinct Codes are not shown on this map. Refer to the Territory Plan part 10 Precinct Codes at ACT Legislation Register www.legislation.act .gov.au/ni/2008-27/current/default.asp



Effective: 16 September 2011