

# CZ6 Leisure and Accommodation Zone Development Code

NI2008-27 Effective: 7 October 2011

# **Contents**

Introduction1		
Commercial Zo	ones – Overview	3
Part A – Genera	al Development Controls	5
Element 1:	Restrictions on Use	
	1.1 Shops	
	1.2 Residential Use	
Element 2:	Building and Site Controls	7
	2.1 Height - General	
	2.2 Setbacks	
	2.3 Subdivision	7
	2.4 Demolition	8
	2.5 National Capital Plan Requirements	8
Element 3:	Built Form	9
	3.1 Building Design and Materials	
	3.2 Crime Prevention Through Environmental Design	
	3.3 Access and Mobility	
	3.4 Car Parking Structures	
	3.5 Location Requirements for Community and Recreation Facilities	10
Element 4:	Parking and Site Access	11
	4.1 Traffic Generation	
	4.2 Main Pedestrian Areas and Routes	11
	4.3 Access	11
	4.4 Parking	12
	4.5 Service Access and Delivery	12
Element 5:	Amenity	13
	5.1 Landscape	
	5.2 Lighting	
	5.3 Signs	
	5.4 Neighbourhood Plans	
Element 6:	Environment	15
	6.1 Water Sensitive Urban Design	
	6.2 Heritage	
	6.3 Trees	
	6.4 Hazardous Material	
	6.5 Contamination	18
	6.6 Erosion and Sediment Control	18
	6.7 Excavation	
	6.8 Wind	
	6.9 Air Emissions – Odours	19
	6.10 Noise	19
Element 7:	Services	20
	7.1 Waste Management	20
	7.2 Servicing and Site Management	20
	7.3 Utilities	21
	7.4 Waste Water	21
	7.5 Storage	21
	7.6 Easements	21
Part B - Site Sp	pecific Development Controls	22
Element 1:	Restrictions on Use	
	1.1 Belconnen Section 65 and 187	
	1.2 Yarralumla Section 102	
	1.3 Greenway Sections 28 and 46 and Lake Tuggeranong	
	1.4 Narrabundah Section 34 Block 1	

Element 2:	Building and Site Controls	24
	2.1 Belconnen Sections 65 and 187	
	2.2 Yarralumla Section 102	
	2.3 Greenway Sections 28 and 46 and Lake Tuggeranong	25
Element 3:	Built form	26
	3.1 Nichalls Section 2 and Section 30 (Gold Creek)	

# Introduction

#### Application of this code

The CZ6 Leisure and Accommodation Zone Development Code applies to development within the all areas zoned CZ6. This code is intended on ensure that the type and form of development within the Zone is responsive and sympathetic to the character, or proposed character, of the locality.

The CZ6 Zone provides for Residential Use in specific locations (refer CZ6 Leisure and Accommodation Zone Development Table). Additional requirements for Residential Use in these areas are included in the Residential Zones Development Code. For multi unit housing refer to part C (5) of the Multi Unit Housing Development Code. For single dwelling housing refer to the relevant provisions in the Single Dwelling Housing Development Code.

#### **Purpose of codes**

Codes provide additional planning, design and environmental controls to support the zone objectives and assessable uses in the Development Tables.

The Codes are used by the Authority to assess development applications. The Codes therefore also provide guidance to intending applicants in designing their developments and preparing their development applications.

Each Code's controls are expressed as either **rules**, which are generally quantitative, or as qualitative **criteria**.

- Proposals in the code track must comply with all rules relevant to the development.
- Proposals in the merit track and impact track have the option to comply with the rules or criteria, unless the rule is mandatory. Where it is proposed to meet the criteria, the onus is on the applicant to demonstrate, by supporting plans and written documentation, that the proposed development satisfies the criteria and therefore the intent of the element.
- Proposals in the impact track also have the option to justify any non-compliance with the rules and the criteria, unless the rule is mandatory. Where it is proposed to not meet the rules and the criteria, the onus is on the applicant to justify the non-compliance by demonstrating that the proposed development is consistent with the relevant principles of the Statement of Strategic Directions. Supporting plans and written documentation, providing consideration of the relevant Intents of the Code and the Zone objectives, are to accompany the development application.

## Structure of codes

The CZ6 Leisure and Accommodation Zone Development Code is divided into two Parts:

Part A – General Development Controls provide general controls that are applicable to all development within the CZ6 Accommodation and Leisure Zone

**Part B – Site Specific Controls** provide any additional specific controls for particular areas or sites. Care is needed to check whether any specific controls apply to individual sites.

Each Part is divided into sections referred to as **Elements**, although each Part may not include provisions for every Element. The Elements describe the various issues for consideration:

- 1. Restrictions on Use
- 2. Building and Site Controls
- 3. Built Form
- 4. Parking and Site Access
- 5. Amenity
- 6. Environment
- 7. Services

Each Element consists of Intents and Items under which are Rules and Criteria.

Intent describes the purpose of the development controls

Rules provide the quantitative, or definitive, controls for development

Criteria provide the qualitative controls for development

In some instances, there are rules that are mandatory. For clarity of use, the mandatory rules are emphasized by the following words: "This is a mandatory requirement. There is no applicable criterion". Non-compliance with these provisions will result in the refusal of a development application. Conversely, the words "There is no applicable rule" is used when controls cannot be quantitative or definitive and only criteria exist.

Any application of a **General Code** to a development proposal is identified as part of the relevant rule or criteria.

Where more than one type of Code applies to a development, the order of precedence when there is inconsistency of provisions between Codes, as defined by the Act, is **Precinct Code**, then **Development Code**, and then **General Code**.

#### **Further information**

Please refer to the Planning Explained Guide for more information on preparing applications under the Territory Plan, including the use of assessment codes.

## **Abbreviations**

GFA = gross floor area m = metres m<sup>2</sup> = square metres

4.8 CZ6 Leisure and Accommodation Zone Development Code
Effective: 7 October 2011

# **Commercial Zones – Overview**

The Commercial Zones are established to recognise the various functions, values and characteristics within commercial areas, and to provide a level of consistency and equity across the geographic range of commercial centres. Commercial areas are structured to reflect the principles of a hierarchical system of centres, which comprise the City Centre, town centres, group centres, and local centres.

The City Centre is also known as Canberra City or Civic.

The Town Centres include Belconnen, Gungahlin, Tuggeranong and Woden.

The Group Centres include, Calwell, Charnwood, Chisholm, Conder, Curtin, Dickson, Erindale, Hawker, Jamison, Kaleen, Kambah, Kingston, Kippax, Manuka, Mawson, Wanniassa, Weston

The hierarchy has been developed to ensure that people have a wide choice of facilities and services wherever they live or work within Canberra. Outside this hierarchy, there are other commercial areas in office parks and in corridors along main avenues. The Commercial Zones also include areas for residential mixed and multi-use development, and leisure and accommodation.

All major centres include a number of commercial zones (Table 1) to reflect the different primary functions of their core, business and services areas. The Commercial Zones are described below.

City Centre	CZ1 CZ2 CZ3 Zones
Town Centres	CZ1 CZ2 CZ3 Zones
Group Centres	CZ1 CZ2 CZ3 Zones
Local Centres	CZ4 Zone
Office sites outside centres	CZ2 Zone
Mixed Use Areas	CZ5 Zone
Leisure and Accommodation areas	CZ6 Zone

**Table 1: Location of Commercial Zones** 

#### **CZ1 Core Zone**

This Zone is the main business core of higher order commercial centres and is the primary location of shops, non-retail commercial uses, restaurants, commercial accommodation, and indoor entertainment facilities. Residential and community uses are also permissible, subject to design and siting to minimise incompatibility with primary uses.

#### **CZ2 Business Zone**

This Zone is intended for more fringe commercial activities, primarily non-retail commercial uses, commercial accommodation, and some restaurants and indoor entertainment and recreation facilities. Residential and community uses are also permissible, subject to design and siting, provided they are not incompatible with primary uses.

#### **CZ3 Services Zone**

This Zone is intended for fringe retailing, which includes bulky goods, light industry, service trades, service stations, restaurants and indoor entertainment and recreation facilities. Residential, non-retail commercial and community uses are also permitted subject to compatibility with predominant land uses.

#### **CZ4 Local Centre Zone**

This Zone is intended for local shops, non-retail commercial and community uses, service stations, and restaurants to service a local community. Residential uses may also be permitted.

#### **CZ5 Mixed Use Zone**

This Zone provides for high-density residential uses in highly accessible locations (such as major Avenues) in conjunction with non-retail commercial uses, commercial accommodation, and limited shops, restaurants and community uses.

#### **CZ6 Leisure and Accommodation Zone**

This Zone provides for indoor entertainment and recreation facilities, clubs, drink establishments, restaurants and commercial accommodation. Limited shops, residential, and non-retail commercial and community uses may also be included.

# Part A – General Development Controls

The CZ6 Leisure and Accommodation Zone provides opportunities for recreation, tourism and leisure. The main uses within these areas are cultural, entertainment and tourist facilities such as cinemas, theatres, concert halls, galleries, clubs, hotels, motels, convention centres, tourist attractions and restaurants. A number of these uses specifically cater for tourists to the ACT, but many others provide entertainment opportunities for both visitors and residents of the ACT and surrounding region.

# Element 1: Restrictions on Use

- To ensure that retail development in leisure and accommodation areas does not undermine the function of commercial centres
- b) To provide opportunities for higher density residential development in specific locations, while protecting existing commercial uses and the amenity of residents living in commercial zones

Rules	Criteria	
1.1 Shops		
R1	C1	
Shops are related to the sale of entertainment, accommodation and leisure goods such as specialty items or arts, crafts and souvenirs.	Shops are appropriate to the primary function of the zone for tourist, recreation and leisure purposes.	
R2		
Shop (excluding for arts, crafts and souvenirs): maximum 250m <sup>2</sup> per shop.	This is a mandatory requirement. There is no applicable criterion.	
1.2 Residential Use		
R3 Where permitted, all multi-unit housing is designed to comply with Part C (5) of the Residential Zones Multi Unit Housing Development Code.	This is a mandatory requirement. There is no applicable criterion.	
R4		
Where permitted, all single dwelling housing is designed to comply with the relevant parts of the Residential Zones Single Dwelling Housing Development Code.	This is a mandatory requirement. There is no applicable criterion.	

Rules	Criteria
R5	
Where permitted, all dwellings for the purposes of supportive housing and/or residential care accommodation are designed to comply with the relevant parts of the Residential Zones Development Code and the relevant Australian Standard for Adaptable Housing.	This is a mandatory requirement. There is no applicable criterion.

# **Element 2: Building and Site Controls**

- a) To ensure that buildings are compatible with the built form, siting and scale of development in adjacent areas or the desired future character of the area established within the Plan
- b) To ensure that development is compatible with, and does not adversely impact on, the environment

Rules	Criteria	
2.1 Height - General		
R6	C6	
Maximum building heights are 2 storeys.	Building heights comply with all of the following:	
	are compatible with existing, or future desired character of, adjacent development	
	b) are appropriate to the scale and function of the use	
	c) minimise detrimental impacts including overshadowing and excessive scale.	
2.2 Setbacks		
R7	C7	
Minimum setbacks are 6m.	Setbacks comply with all of the following:	
	a) are compatible with existing, or future desired character of, adjacent development	
	b) are appropriate to the scale and function of the use	
	c) minimise detrimental impacts including overshadowing and excessive scale.	
2.3 Subdivision		
R8		
Subdivision is only permitted where it meets all of the following:	This is a mandatory requirement. There is no applicable criterion.	
a) it is part of a development application for another assessable development		
b) it is demonstrated that any residual block can accommodate another assessable development designed in accordance with the relevant sections of this Code.		

Rules Criteria

#### 2.4 Demolition

#### R9

In accordance with section 148 of the *Planning* and *Development Act 2007*, the application is accompanied by a Statement of Endorsement from utilities (including Water, Sewerage, Stormwater, Electricity and Gas) stating that:

- All network infrastructure on or immediately adjacent the site has been identified on the plan
- All potentially hazardous substances and conditions (associated with or resulting from the demolition process) that may constitute a risk to utility services have been identified
- All required network disconnections have been identified and the disconnection works comply with utility requirements
- All works associated with the demolition comply with and are in accordance with utility asset access and protection requirements.

#### C9

If a Statement of Endorsement is not provided the application will be referred to relevant utilities in accordance with the requirements of the *Planning and Development Act 2007.* 

# 2.5 National Capital Plan Requirements

# There is no applicable rule.

## C10

Where a development is subject to Special Requirements under the National Capital Plan, or any relevant Development Control Plan prepared under the National Capital Plan, the development is not inconsistent with the Special Requirements or Development Control Plan. Where any provision of this code is inconsistent with Special Requirements under the National Capital Plan, or any relevant Development Control Plan prepared under the National Capital Plan, that provision has no effect.

## **Element 3: Built Form**

# Intent:

- a) To ensure that buildings are compatible with the built form, siting and scale of development in adjacent areas or the desired future character of the area within the Plan
- b) To ensure that the massing, scale, colours and materials used for buildings results in harmonious and high quality urban design outcomes
- c) To provide for buildings that promote a safe and accessible environment

Note: Under the Building Act 2004, most buildings need to meet the requirements of the Building Code of Australia. For certain classes of buildings, this will include prescribed energy requirements.

Rules	Criteria	
3.1 Building Design and Materials		
	C11	
There is no applicable rule.	Development contributes to the amenity and character of the adjacent public spaces by addressing all of the following:	
	providing interesting, functional and attractive facades that contribute positively to the streetscape setting and pedestrian experience	
	b) minimising the visual impact of reflected sunlight	
	c) incorporating articulated building forms to compliment the existing, or future desired character of, adjacent development	
	d) integrating plant installations and service structures with the building design, so they are set back from the building facade and screened from public areas.	
3.2 Crime Prevention Through Environmental Design		
	C12	
There is no applicable rule.	The development meets the requirements of the Crime Prevention Through Environmental Design General Code.	

Rules	Criteria	
3.3 Access and Mobility		
	C13	
There is no applicable rule.	The development meets the requirements of the Access and Mobility General Code.	
3.4 Car Parking Structures		
	C14	
There is no applicable rule.	Car parking structures are designed to integrate with the built form of adjacent existing development.	
3.5 Location Requirements for Community and Recreation Facilities		
	C14A	
There is no applicable rule.	The development meets the requirements of the Community and Recreation Facilities Location Guidelines General Code.	

# **Element 4: Parking and Site Access**

- a) To ensure safe and efficient access for vehicles and pedestrians
- b) To ensure adequate parking facilities are provided

Rules	Criteria
4.1 Traffic Generation	
	C15
There is no applicable rule.	The existing road network can accommodate the amount of traffic that is likely to be generated by the development.
4.2 Main Pedestrian Areas and Routes	
	C16
There is no applicable rule.	Main pedestrian areas and routes are retained unless it can be shown that as part of any change, the legibility of the pedestrian system is adequately maintained.
4.3 Access	
	C17
There is no applicable rule.	Driveways and pedestrian entrances to the site are clearly visible from the front site boundary.
R18	C18
Loading docks or vehicular entries to buildings are not located on frontages to the street.	Loading docks and vehicular entries do not dominate the street frontage or conflict with parking and pedestrian movements in front of the building.
	C19
There is no applicable rule.	Site access complies with the requirements of the Parking and Vehicular Access General Code.

Rules	Criteria		
4.4 Parking			
	C20		
There is no applicable rule.	Car Parking complies with the requirements of the Parking and Vehicular Access General Code.		
	C21		
There is no applicable rule.	Bicycle Parking complies with the requirements of the Bicycle Parking General Code.		
4.5 Service Access and Delivery			
R22	C22		
Onsite provision is made for the loading and unloading of vehicles, with adequate manoeuvring space so that vehicles can enter	Provision is made for associated loading and unloading of goods which complies with all of the following:		
and leave the site travelling in a forward direction.  Note: Loading, unloading and associated manoeuvring area is in addition to minimum parking requirements.	a) demonstrates adequate justification for the proposed arrangements when not entering and exiting in a forward direction		
	<ul> <li>does not unreasonably compromise the safety of pedestrian and traffic movement and operation of any adjoining facilities such as road, cycleway or pedestrian pathway, and on-street and off-street parking</li> </ul>		
	c) provides adequate space for the manoeuvring of vehicles		
	d) is endorsed by the Department of Territory and Municipal Services.		

# **Element 5: Amenity**

# Intent:

a) To promote a high level of amenity through consideration of personal safety, landscaping and visual impact

Rules	Criteria
5.1 Landscape	
	C23
There is no applicable rule.	A documented landscape design concept shows how landscape associated with the development addresses all of the following:
	is sensitive to site attributes, including streetscapes and landscapes of documented heritage significance
	b) is of an appropriate scale relative to the road reserve width and building bulk
	c) uses vegetation types and landscaping styles which complement the streetscape
	d) integrates with parks, reserves and public transport corridors
	e) does not adversely affect the structure of the proposed buildings or adjoining buildings
	f) contributes to energy efficiency and amenity by providing substantial shade in summer, especially to west-facing windows and open car park areas, and admitting winter sunlight to outdoor and indoor living areas
	g) improves privacy and minimises overlooking between buildings
	<ul> <li>satisfies utility maintenance requirements and minimises the visual impact and risk of damage to aboveground and underground utilities</li> </ul>
	<ul> <li>i) provides adequate sight lines for vehicles and pedestrians, especially near street corners and intersections</li> </ul>
	<li>j) does not obscure or obstruct building entries, paths and driveways to reduce the actual or perceived personal safety and security.</li>

Rules	Criteria
	C24
There is no applicable rule.	Tree planting in and around car parks provides shade and softens the visual impact of parking areas.
5.2 Lighting	
R25	C25
External lighting is provided to building frontages, to all pathways, roads, laneways and car-parking areas in accordance with Australian Standard AS1158.3.1 <i>Pedestrian Lighting</i> .	External lighting is provided in accordance with the Crime Prevention Through Environmental Design General Code.
	C26
There is no applicable rule.	All outdoor lighting, including security and car park lighting, is designed and sited to minimise light spill.
5.3 Signs	
	C27
There is no applicable rule.	Signs comply with the Signs General Code.
5.4 Neighbourhood Plans	
	C28
There is no applicable rule.	Where a Neighbourhood Plan exists, development demonstrates a response to the key strategies of the relevant Neighbourhood Plan.

## **Element 6: Environment**

## Intent:

a) To identify and mitigate potential onsite and offsite environmental impacts of development and incorporate alternative design options where necessary

#### Rules Criteria 6.1 Water Sensitive Urban Design Note: Refer to the Water Ways: Water Sensitive Urban Design General Code for more information on Water Sensitive Urban Design R29 C29 Evidence is provided that shows the development This is a mandatory requirement. There is no achieves a minimum 40% reduction in mains applicable criterion. water consumption compared to an equivalent development constructed in 2003 using the ACTPLA on-line assessment tool or another tool as included in the Water Ways: Water Sensitive Urban Design General Code. The 40% target is met without any reliance on landscaping measures to reduce consumption. This requirement does not apply for extensions with an increase in the combined roof area, driveway, car manoeuvring areas and car parking areas of less than 25% of the original area. R30 C30 All sites of size greater than 2,000m<sup>2</sup> need to Evidence is provided that demonstrates that for provide evidence of stormwater storage greater all sites of size greater than 2,000m<sup>2</sup>, a reduction of 1-in-3 month stormwater peak run off flow to than or equal to the volume of 1.4kL per 100m<sup>2</sup> of pre-development levels with release of captured impervious area and release over a period of 1 to 3 days. 50% of the volume of rainwater tanks with flow over a period of 1 to 3 days can be achieved. a toilet connection may be regarded as contributing towards this requirement. This requirement does not apply for extensions This requirement does not apply for extensions with an increase in the combined roof area, with an increase in the combined roof area, driveway, car manoeuvring areas and car parking driveway, car manoeuvring areas and car parking areas of less than 25% of the original area. areas of less than 25% of the original area.

## Rules

#### R31

Sites of size greater than 5,000m<sup>2</sup> need to provide evidence showing a reduction in average annual stormwater pollutant export load of:

- a) suspended solids by 60%
- b) total phosphorous by 45%
- c) total nitrogen by 40%

compared to an urban catchment with no water quality management controls, using the MUSIC model to demonstrate compliance.

This requirement does not apply for extensions with an increase in the combined roof area, driveway, car manoeuvring areas and car parking areas of less than 25% of the original area.

#### R32

All sites of size greater than 2,000m2 and subject to redevelopment need to ensure that the capacity of the existing pipe (minor) stormwater connection to the site is not exceeded in the 1-in-10 year storm event.

All sites of size greater than 2,000m2 and subject to redevelopment need to ensure that the capacity of the existing overland (major) stormwater system to the site is not exceeded in the 1-in-100 year storm event.

For estate and multiple block developments larger than 5000 m2, retardation of stormwater to meet the above requirements are to be met at the estate scale rather than by measures on individual blocks.

## Criteria

#### C31

Sites of size greater than 5,000m<sup>2</sup> need to provide evidence showing a reduction in average annual stormwater pollutant export load of:

- a) suspended solids by 60%
- b) total phosphorous by 45%
- c) total nitrogen by 40%

compared to an urban catchment with no water quality management controls, using any other method.

This requirement does not apply for extensions with an increase in the combined roof area, driveway, car manoeuvring areas and car parking areas of less than 25% of the original area.

#### C32

Evidence is provided by a suitably qualified person that shows that for all sites of size greater than 2,000m<sup>2</sup> and subject to redevelopment

#### **EITHER**

a reduction of 1-in-5 year and 1-in-100 year stormwater peak run off flow to pre-development levels. See WaterWays General Code for more detail.

#### OR

That the capacity of the downstream piped stormwater system to its outlet with an open channel is not exceeded in the 1-in-10 year storm event.

For estate and multiple block developments larger than 5000 m<sup>2</sup>, retardation of stormwater to meet the above requirements are to be met at the estate scale unless it can be demonstrated that this is less feasible than measures on individual blocks.

#### Rules Criteria 6.2 Heritage R33 C33 In accordance with section 148 of the Planning If advice from the Heritage Council is required, and Development Act 2007, applications for but not provided, then the application will be referred to the Heritage Council in accordance development on land or buildings subject to interim or full heritage registration are to be with the requirements of the Planning and accompanied by advice from the Heritage Development Act 2007. Council stating that the development meets the requirements of the Heritage Act 2004. 6.3 Trees R34 C34 In accordance with section 148 of the Planning If an approved Tree Management Plan is and Development Act 2007, where the required, but not provided, then a draft Tree development proposal requires groundwork Management Plan is to accompany the within the tree protection zone of a protected tree, application. The draft Tree Management Plan will or is likely to cause damage to or removal of, any be referred to the relevant agency in accordance protected trees, the application must be with the requirements of the Planning and accompanied by a Tree Management Plan Development Act 2007. approved under the Tree Protection Act 2005. Note: "Protected tree" is defined under the Tree Protection Act 2005. **R35** C35 Trees on development sites may be removed Retained trees are protected and maintained only with the prior agreement in writing of the during construction to the satisfaction of the Territory. Territory. 6.4 Hazardous Material R36 C36 For the demolition of multi-unit housing (including If an endorsed Hazardous Materials Survey is not garages and carports) constructed\* prior to 1985, provided the application will be referred to the and Commercial / Industrial premises constructed relevant agency in accordance with the prior to 2005, a Hazardous Materials Survey requirements of the Planning and Development (including an asbestos survey) is carried out and Act 2007. signed by an appropriately licensed person and is endorsed by Environment Protection. The Survey is provided and covers the disposal of hazardous materials, showing that: Hazardous material disposal (including asbestos) is to be at a licensed disposal facility in the ACT b) b) If hazardous materials are to be transported for disposal interstate, approval

the site

from the Environment Protection Authority is obtained prior to removal of material from

Rules	Criteria	
c) An appropriately licensed contractor is engaged for the removal and transport of all hazardous materials (including asbestos) present at the site.		
* construction date means the date when the Certificate of Occupancy was issued		
6.5 Contamination		
R37	C37	
A statement is provided that the potential for land contamination has been assessed in accordance with the ACT Government Strategic Plan – Contaminated Sites Management 1995 and the ACT Environment Protection Authority Contaminated Sites Environmental Protection Policy 2000, and it is demonstrated that the land is suitable for the proposed development.	If a statement that the site has been assessed is not provided, the application will be referred to the relevant agency in accordance with the requirements of the <i>Planning and Development Act</i> 2007.	
6.6 Erosion and Sediment Control		
R38	C38	
For sites less than 0.3 of a hectare, a plan is provided to demonstrate that the development complies with the ACT Environment Protection Authority, Environment Protection Guidelines for Construction and Land Development in the ACT, August 2007.	If a plan is not provided, the application will be referred to the relevant agency in accordance with the requirements of the <i>Planning and Development Act 2007.</i>	
R39	C39	
For development on a site greater than 0.3 of a hectare, the application is accompanied by an Erosion and Sediment Control Plan endorsed by ACT Environment Protection.	If an endorsed Sediment and Erosion Control Plan is not provided the application will be referred to the relevant agency in accordance with the requirements of the <i>Planning and</i> Development Act 2007.	
6.7 Excavation		
	C40	
There is no applicable rule.	Onsite cut and fill is minimised and managed to ameliorate negative off site impacts.	
6.8 Wind		
	C41	
There is no applicable rule.	For buildings higher than 19 m but less than 28 m, a wind assessment report prepared by a suitably qualified person demonstrates that the development will not impact adversely on safety and comfort in the public realm and other open spaces associated with the development.	

# Rules Criteria R42 This is a mandatory requirement. There is no For buildings higher than 28 m, a report on wind testing conducted by a suitably qualified person applicable criterion. establishes that the following wind speeds are met by the development: main pedestrian areas and routes: 10 m/s, a) b) all other streets and public places: 16 m/s. 6.9 Air Emissions - Odours R43 C43 A statement is provided that all exhaust and This is a mandatory requirement. There is no ventilation systems for food retail premises are applicable criterion. installed and operated to comply with AS1668.1 The Use of Ventilation and Air-conditioning in Buildings 6.10 Noise R44 C44 A Noise Management Plan, prepared by an If an endorsed Noise Management Plan is not accredited acoustic specialist who is a member of provided, the application will be referred to the the Australian Acoustical Society, endorsed by relevant agency in accordance with the Environment Protection is provided for the requirements of the Planning and Development following uses: Act 2007. -club -drink establishment -hotel -industry (except light industry) -indoor entertainment facility -restaurant The Noise Management Plan details the design, siting and construction methods, which will be used to minimise the impact of noise on

neighbours.

# **Element 7: Services**

# Intent:

a) To ensure, to the satisfaction of the relevant authority, provision of all necessary onsite services required for the construction and operation stages of the proposed use

Rules	Criteria
7.1 Waste Management	
R45	C45
In accordance with section 148 of the <i>Planning</i> and <i>Development Act 2007</i> , applications are to be accompanied by a statement of compliance from the Department of Territory and Municipal Services stating that the waste facilities and management associated with the development are in accordance with the current version of the <i>Development Control Code for Best Practice Waste Management in the ACT</i> .	If a statement of compliance is not provided the application will be referred to the Department of Territory and Municipal Services in accordance with the requirements of the <i>Planning and Development Act 2007</i> .
R46	C46
A Statement of Compliance from the relevant agency is provided, which confirms that the discharge (or potential discharge by accident or spillage) of non-domestic liquid waste to the sewerage or stormwater networks complies with utility standards and requirements.	If a Statement of Compliance is not provided the application will be referred to the relevant agency in accordance with the requirements of the <i>Planning and Development Act 2007</i> .
7.2 Servicing and Site Management	
R47	C47
In accordance with section 148 of the <i>Planning</i> and <i>Development Act 2007</i> , the application is accompanied by a Statement of Endorsement from the relevant agency stating that the waste facilities and management associated with the development are in accordance with the <i>Design Standards for Urban Infrastructure</i> .	If a Statement of Endorsement is not provided the application will be referred to the relevant agency in accordance with the requirements of the <i>Planning and Development Act 2007</i> .

Rules	Criteria
7.3 Utilities	
R48	C48
A Statement of Compliance from each relevant utility provider (for water, sewerage, stormwater, electricity and gas) is provided, which confirms that the location and nature of earthworks, utility connections, proposed buildings, pavements and landscape features comply with utility standards, access provisions and asset clearance zones.	If a Statement of Compliance is not provided the application will be referred to the relevant agency in accordance with the requirements of the <i>Planning and Development Act 2007</i> .
Note: Where there is a conflict between planning and utility requirements, the utility requirements take precedence over other provisions of this Code.	
R49	
All new permanent or long-term electricity supply lines are underground	This is a mandatory requirement. There is no applicable criterion.
7.4 Waste Water	
R50	C50
Subject to ACTEWAGL approval, all under cover areas drain to the sewer.	This is a mandatory requirement. There is no applicable criterion.
7.5 Storage	
R51	C51
Outdoor storage areas address all of the following:	Where the proposed use requires open areas for storage of goods and materials, adequate
a) are located behind the building line	provision is included in the design and layout of the site for these areas, and they do not encroach
b) are screened from view from any road or other public area	on car parking, driveways or landscaped areas.
c) do not encroach on car-parking areas, driveways, or landscape areas.	
7.6 Easements	
R52	
There is no encroachment over easements or rights of way.	This is a mandatory requirement. There is no applicable criterion.

# Part B – Site Specific Development Controls

# Element 1: Restrictions on Use

- a) To ensure that development in leisure and accommodation areas does not undermine the function of commercial centres
- b) To provide for additional uses in appropriate locations to complement tourist, recreation and leisure facilities and promote better use of existing infrastructure
- c) To promote leisure and recreation activities in Belconnen along the lake foreshore
- d) To provide for uses that relate functionally and visually to the Tuggeranong Town Centre and the Murrumbidgee River Corridor and/or the Lake, while protecting the water quality of the River

Rul	es	Criteria
1.1	Belconnen Section 65 and 187	
R53	3	
	Belconnen Sections 65 and 187 (Figure B1) following uses are permitted on upper floors	This is a mandatory requirement. There is no applicable criterion.
a)	Office	
b)	Residential use	
1.2	Yarralumla Section 102	
R54	l e	
	Yarralumla Section 102 Blocks 1, 7 and 20 ure B2):	This is a mandatory requirement. There is no applicable criterion.
a)	Shops a total maximum 500 m <sup>2</sup> excluding shops associated with or related to entertainment, accommodation and leisure uses	
b)	Offices a total maximum of 1500 m <sup>2</sup> .	
1.3	Greenway Sections 28 and 46 and Lake Tu	ggeranong
R55	;	C55
28 a qua	d uses or subdivisions on Greenway Section and Section 46 that may jeopardise water lity or the visual character of the river corridor ake foreshores are prohibited (Figure B3).	Land uses on Greenway Section 28 and Section 46 are compatible visually and functionally with both the town centre and the river and lake environments, have minimal servicing and structural demands and generally contain storm water runoff on-site, or direct stormwater away from the river to Lake Tuggeranong.

Rules	Criteria
1.4 Narrabundah Section 34 Block 1	
R55A	
Where permitted, all multi-unit housing is designed to comply with Part A(3) – RZ3 – Urban Residential Zone, Part B and Part C(3) of the Residential Zones - Multi Unit Housing Development Code.	This is a mandatory requirement. There is no applicable criterion.

# **Element 2: Building and Site Controls**

- a) To ensure that buildings are compatible with the built form, siting and scale of development in adjacent areas or the desired future character of the area established within the Plan.
- b) To provide for development that relates functionally and visually to the Tuggeranong Town Centre and the Murrumbidgee River Corridor and/or the Lake, while protecting the water quality of the River

Rules	Criteria
2.1 Belconnen Sections 65 and 187	
	C56
There is no applicable rule.	For Belconnen Sections 65 and 187 (Figure B1)  a) building heights comply with all of the following:  i) are compatible with existing, or future desired character of, adjacent development  ii) are appropriate to the scale and function of the use  iii) minimise detrimental impacts including overshadowing and excessive scale.  b) Maximum building heights are:  i) 4 storeys on southern and western boundary of Section 187; and  ii) 2 storeys elsewhere.
There is no applicable rule.	C57 Setbacks on Belconnen Section 65 and 187 (Figure B1) retain a continuous pedestrian plaza along the shore of Lake Ginninderra.

Rules	Criteria
2.2 Yarralumla Section 102	
	C58
There is no applicable rule.	For Yarralumla Section 102 (Figure B2)
	a) Building heights comply with all of the following:
	<ul> <li>i) are compatible with existing, or future desired character of, adjacent development</li> </ul>
	ii) are appropriate to the scale and function of the use
	iii) minimise detrimental impacts including overshadowing and excessive scale.
	b) Maximum building heights are:
	i) 3 storeys for residential use; and
	ii) 2 storeys for other uses.
R59	C59
Minimum setbacks are 20m on the northern and eastern boundaries of Yarralumla Section 102 (Figure B2).	The impact of development on adjacent uses is minimised.
2.3 Greenway Sections 28 and 46 and Lake Tu	ggeranong
	C60
There is no applicable rule.	For Greenway Sections 28 and 46 (Figure B3) a)  Development does not prejudice water quality in the Murrumbidgee River.
	b) Development intensity is low and allows for point source retention of storm water and landscaping opportunities.

# **Element 3: Built form**

# Intent:

a) To ensure that buildings are compatible with the built form, siting and scale of development in adjacent areas

Rules	Criteria
3.1 Nicholls Section 2 and Section 39 (Gold Creek)	
There is no applicable rule.	Development within and adjacent to the Ginninderra Village Complex heritage area is sympathetic in materials and form to the historic features of the area.

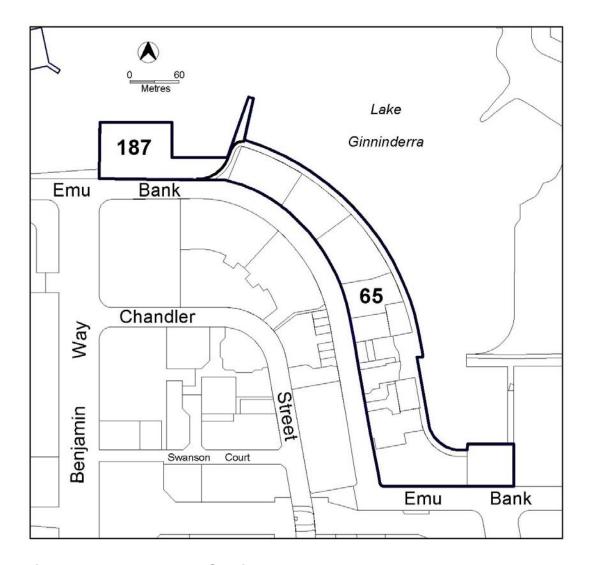


Figure B1 Belconnen Section 65 and 187

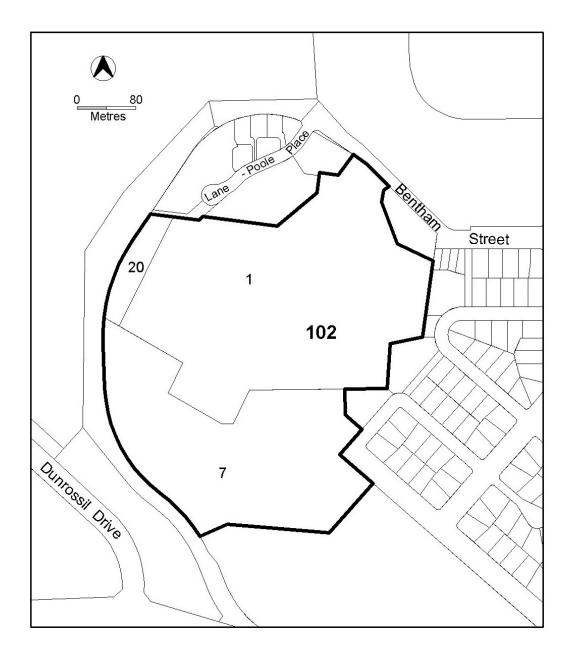


Figure B2 Yarralumla Section 102

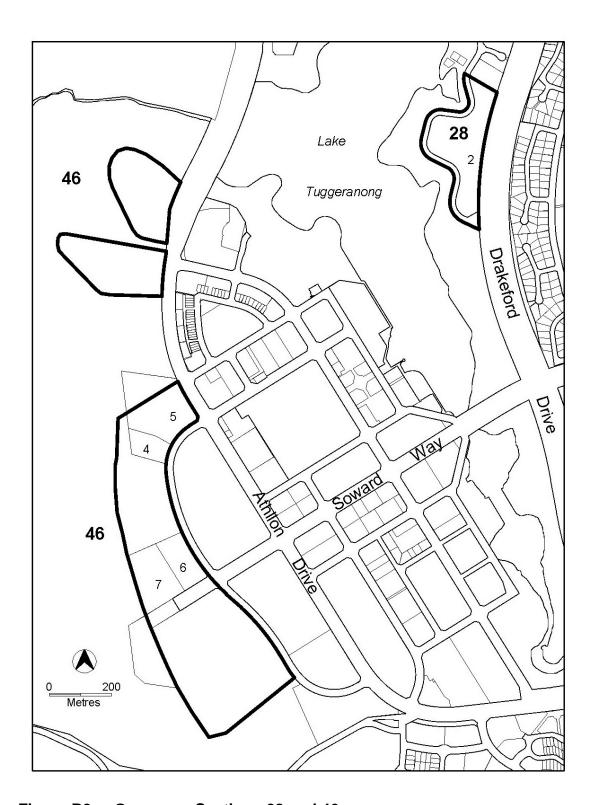


Figure B3 Greenway Sections 28 and 46