# **Precinct Code**

# **Gungahlin Town Centre**

This page is intentionally blank.

#### Contents

Introduction1				
Part A – Land Use and Subdivision5				
Element 1:	Land use zones in Future Urban Area	. 5		
Element 2:	Subdivision	. 6		
	3.1 Road network			
	3.4 Pedestrian and cyclist network	. 7		
	3.5 Bushfire protection	. 8		
Part B – Genera	I Development Controls	11		
Element 2:	Building and site controls	11		
	2.1 Height of buildings	11		
Element 3:	Built form			
	3.1 Building design - general			
	3.2 Public transport stations and adjacent development			
Element 4:	Parking and site access			
	<ul> <li>4.1 Sites for public car parking</li></ul>			
Flow out F.	5			
Element 5:	Amenity			
	5.2 Design of Gungahlin Place public realm			
	5.3 Active frontage			
	5.4 Landscape	18		
Part C – Area Sp	pecific Controls	21		
Part C(1) – Preci	inct 1a – Retail core	22		
Element 1:	Restrictions on use	22		
	1.1 Protection of retail expansion opportunities	22		
	1.2 Development in Gungahlin Place (Gungahlin sections 36, 37 and 38)			
	1.3 Distribution and coordination of retail			
Element 2:	Building and site controls			
	<ul> <li>2.1 Building envelope</li></ul>			
	2.3 Setbacks			
Element 3:	Built form			
Element J.	3.1 Building Design			
	3.1 Awnings			
Part C(2) – Preci	inct 1b – Retail core mixed use	28		
Element 1:	Restrictions on use			
	1.1 Scale of retail activity			
	1.2 Serviced apartment and RESIDENTIAL USE	28		
Element 2:	Building and site controls	28		
	2.1 Building envelope and setbacks	28		
Element 3:	Built form			
	3.1 Building Design			
	3.2 Awnings			
ι,	inct 2a – Office core			
Element 1:	Restrictions on use			
	<ul> <li>1.1 Protection of office development</li> <li>1.2 Street level uses</li> </ul>			
Element 0:				
Element 2:	Building and site controls         2.1       Building envelope and setbacks			
Element 3:	Built form			
LICINCIIL J.	3.1 Location of public entrances			
	3.2 Landscape			
Part C(4) – Preci	inct 2b – Office park			

Element 1:	Restrictions on use         1.1       Street level uses		
Element 2:	Building and site controls.         2.1       Building height	35	
Element 3:	Built form         3.1       Location of public entrances	35	
Part C(5) – Prec	inct 3a – Services and Trades		
Element 2:	Building and site controls.2.1Height and setbacks		
Element 3:	Built form         3.1       Building design		
Part C(6) – Prec	inct 3b – Major Community and Recreation Facilities	37	
Element 1:	Building and site controls.2.1Height and setbacks		
Element 3:	Built form         3.1       Building design		
Element 5:	Amenity         5.1       Open space		
Part C(7) – Prec	inct 4a – Southern Transition	38	
Element 2:	Building and site controls.2.1Building envelope2.2Redevelopment of sections 21 and 22 Gungahlin	38	
Element 3:	Built form         3.1       Building design		
Part C(8) – Prec	inct 4b – Northern Transition	41	
Element 2:	Building and site controls.2.1Building envelope and setbacks.		
Element 3:	Built form		
Appendix A – R	Appendix A – Road Reservation		

#### List of Figures

Figure 1	Area covered by this Precinct Code	1
Figure 2	Location of land available for zoning as Community Facility CFZ zone	5
Figure 3	Road hierarchy	6
Figure 4	Trunk walking and cycling network	7
Figure 5	Bushfire protection	9
Figure 6	Restrictions on blank facades	12
Figure 7	Entertainment precinct	12
Figure 8	Public transport stations	
Figure 9	Location of sites for public car parking	14
Figure 10	Restriction on driveway access and egress	
Figure 11	Active frontage requirements	
Figure 12	Precinct areas within the Gungahlin Town Centre	21
Figure 13	Main pedestrian areas and routes	22
Figure 14	Building envelope in Precinct 1a (north side of Hibberson Street)	24
Figure 15	Building envelope in Precinct 1a (south side of Hibberson Street)	25
Figure 16	Building envelope in Precinct 1a (south side of Hibberson Street)	
Figure 17	Building envelope in Precinct 1b	
Figure 18	Building envelope in Precinct 2a	
Figure 19	Setbacks and building height zones in Precinct 2a	
Figure 20	Building envelopes in Precinct 4a and Precinct 4b	40

# Introduction

**Gungahlin Town Centre** is the major hub for employment, shopping, social activities and public transport particularly serving suburbs within the Gungahlin district. **Gungahlin Town Centre** is bounded on the north-west by Gundaroo Drive, the south-west by Gungahlin Drive, Anthony Rolfe Avenue to the north, Manning Clark Crescent to the east and the Mulanggari Grasslands in the south.

#### Application

This **Precinct Code** applies to development on land in Gungahlin Town Centre in the District of Gungahlin as shown in Figure 1. This precinct code contains controls that apply to *blocks* in addition to the development and general codes for particular zones in the Territory Plan.

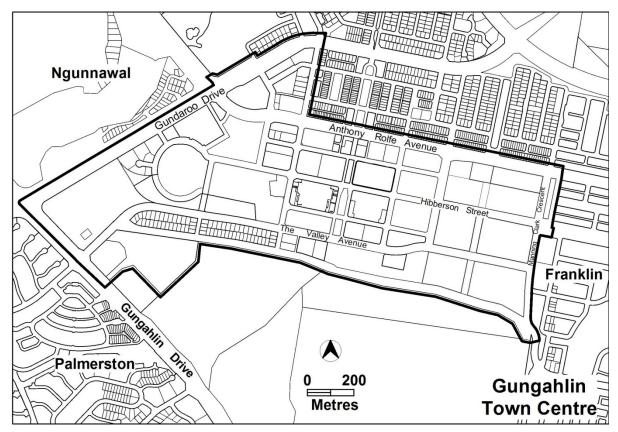


Figure 1 Area covered by this Precinct Code

#### Purpose

The purpose of this Precinct Code is to:

- a) guide the design and assessment of *estate development plans* (subdivision proposals) in **Gungahlin Town Centre**
- b) inform the allocation of final zones at the time when a parcel of land ceases to have a Future Urban Area (FUA) overlay (refer to note below) following subdivision
- c) guide the development of individual *blocks* in concert with other relevant codes under the *Territory Plan*
- d) support zone objectives and assessable uses in the development tables
- e) guide the development and management of the public realm.

A Future Urban Area (FUA) overlay on the Territory Plan map identifies land that has yet to be developed. The final zoning, while generally indicated on the Territory Plan map, will be set after *an estate development plan* has been approved in accordance with the provisions of a relevant precinct code.

#### Structure

#### This code has three parts

#### Part A – Land use and subdivision contains provisions for Future Urban Area land

#### Part B – General controls

#### Part C – Area specific controls

Generally, each part is divided into one or more elements. Each element has one or more rules, each having an associated criterion (unless the rule is mandatory). Rules provide quantitative, or definitive, controls, while criteria are chiefly qualitative in nature.

In some instances rules are mandatory and are accompanied by the words "This is a mandatory requirement. There is no applicable criterion." Non-compliance with a mandatory rule will result in the refusal of the development application. Conversely, the words "There is no applicable rule" is found where a criterion only is applicable. Where both rule and criterion apply, compliance with the rule is deemed to satisfy the particular requirement. Provided the relevant criterion can be met, strict compliance with the rule is not required.

#### Desired planning outcomes

The intent of the development controls is to:

- (a) provide a mix of land use types and densities
- (b) provide opportunities for people to live, work and recreate which delivers environmental, social and economic benefits for the community
- (c) balance and protect residential amenity with the commercial uses
- (d) provide a safe and vibrant night time economy
- (e) ensure retail activity is well distributed around the retail core and future sites are viable through inclusion of an anchor store
- (f) promote social inclusion through providing accessible commercial and community facilities
- (g) provide a structure to the town centre that is robust, while recognising the changing needs of the town centre
- (h) continue the 'main street' character to Hibberson Street that promotes quality of public realm and a 'human scale' to the built form
- (i) provide public spaces and a street network that promotes pedestrian movement, particularly along Hibberson Street and Gungahlin Place
- (j) provide opportunity for a variety of public transport
- (k) build upon the distinct public domain character and provide opportunity for variety and change in the public realm
- (I) encourage flexibility and innovation in design of the built form and open space
- (m) provide a street network designed for low vehicle speeds and easy pedestrian access
- (n) support a strong employment base in the district of Gungahlin
- (o) provide a business park within precinct 2b that contains a variety of building heights consistent with a campus style development

#### **Code hierarchy**

Under the Planning and Development Act 2007, where more than one type of code applies to a development, the order of precedence is precinct code, development code and general code.

If more than one precinct code applies to the site, the most recent precinct code takes precedence to the extent of any inconsistency.

#### Definitions

Defined terms and references to legislation and other documents are italicised.

Most terms are defined in the Territory Plan although additional terms, which are specific to this code, have been included within the relevant part of the code.

This page is intentionally blank.

# Part A – Land Use and Subdivision

This part applies to land with a Future Urban Area overlay in the town centre. Part B contains provisions that apply to all development within the area subject to this precinct code, while Part C contains additional area specific controls.

#### Element 1: Land use zones in Future Urban Area

Rules	Criteria
R1	C1
Zones are allocated in accordance with the Territory Plan map.	Zones identified in <i>estate development plans</i> are in accordance with the principles and policies set out in the structure plan.
R2 A minimum of 6 hectares of land is provided with a community facility zone within the area shown in Figure 2.	This is a mandatory requirement. There is no applicable criterion.

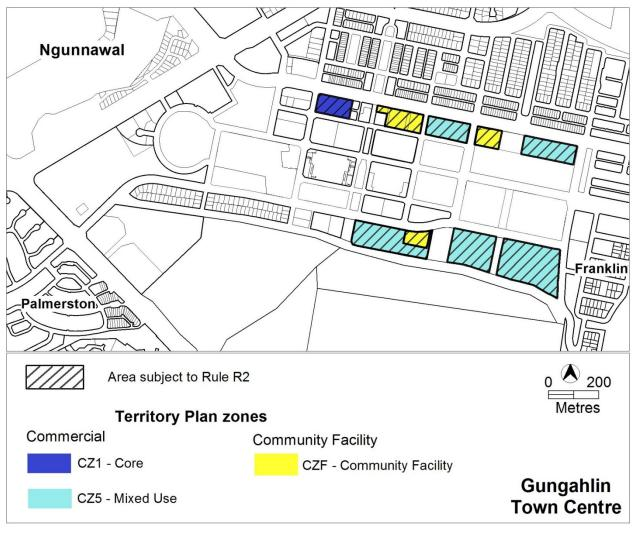
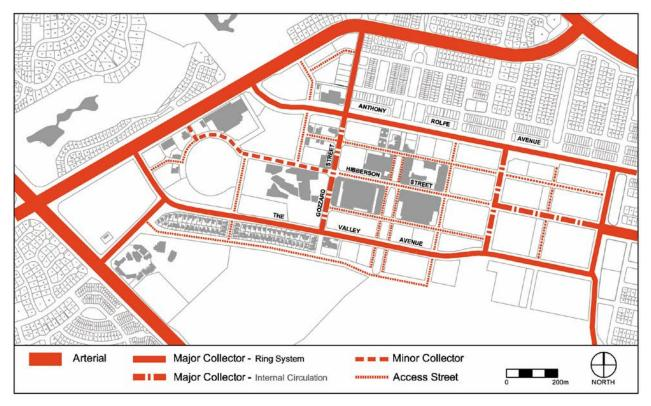


Figure 2 Location of land available for zoning as Community Facility CFZ zone

#### Element 2: Subdivision

Rules	Criteria
3.1 Road network	
R3	C3
The design of each street complies with all of the	Street design achieves all of the following:
following:	a) street functions and facilities can be provided
a) the road reservations specified in Appendix A	b) capable of accommodating traffic growth
b) the road hierarchy shown in Figure 3	c) hierarchy of the network is clearly identifiable
	d) endorsed by TAMS





Rules	Criteria	
3.4 Pedestrian and cyclist network		
R4	C4	
Pedestrian and cyclist network is consistent with the trunk walking and cycling network shown in Figure 4 and Appendix A.	<ul><li>Pedestrian and cyclist network meets all of the following:</li><li>a) supports walking and cycling</li></ul>	
	<li>b) provides a high level of accessibility to the existing network</li>	
	c) provides pedestrian and cycle facilities	
	d) is endorsed by the Territory.	

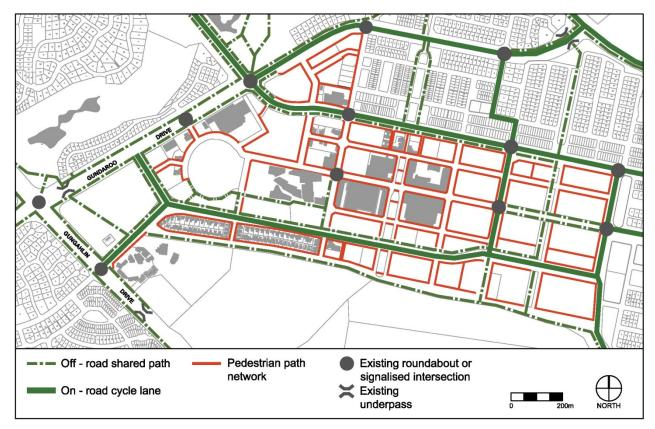


Figure 4 Trunk walking and cycling network

Rules		Criteria
3.5 Bushfire protection		
follo a)	elopment in Area A complies with all of the wing (see Figure 5): Any development in Area A complies with <i>Planning for Bushfire Risk Mitigation General</i> <i>Code</i>	C5 Development within or adjacent to the bushfire prone area identified in Figure 5 is endorsed by the Territory. In making its assessment the Territory will consider all of the following: a) vegetation types and management
b)	A perimeter road is to be provided along the southern edge of Area A. All roads constructed within this area need to comply with ACT Fire Brigade standards	<ul> <li>b) access for emergency vehicles</li> <li>c) management objectives and values on the land to be effected by the proposed bushfire management strategies.</li> </ul>
c)	Well Station Track is to be maintained as a fire trail and provide access gates from the perimeter road.	Development within this area must not impose any bushfire management strategies within Mulanggari Grasslands. If the proposed bushfire
d)	Fencing between Well Station Track and Mulanggari Grassland is to comply with <i>Planning for Bushfire Risk Mitigation General</i> <i>Code</i> and be endorsed by the relevant land manager	management strategies do not meet the standards specified in the Strategic Bushfire Management Plan, justification is required for any differences (for instance, reduced risk or alternative but equivalent strategy).
e)	Hydrants are to be provided along the perimeter road to the satisfaction of the ACT Emergency Services Agency (ESA)	
f)	Open space adjacent to the bushfire interface area within the town centre is maintained in accordance with the Strategic Bushfire Management Plan.	
ACT Fau adja Figu Zon The mar Gra iden mus	ushfire risk assessment plan endorsed by the TESA and the Conservator of Flora and na is required for any development within or acent to the bushfire prone area identified in ure 5 as a 20m wide Inner Asset Protection e (IAPZ) within the Well Station Track reserve. plan must not impose any bushfire nagement strategies within Mulanggari sslands. The bushfire management strategies atified in the bushfire risk management plan at be consistent with the standards specified in Strategic Bushfire Management Plan (SBMP).	

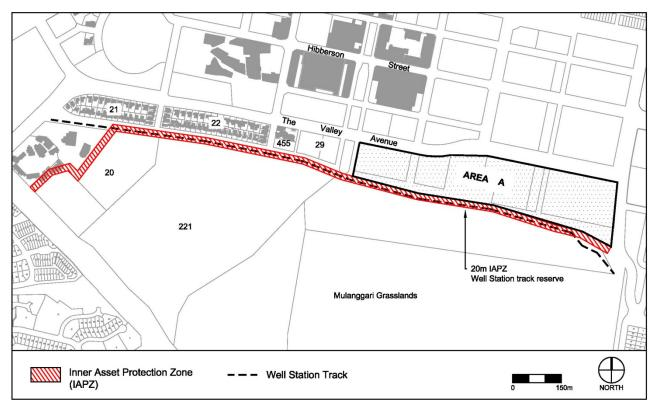


Figure 5 Bushfire protection

This page is intentionally blank.

# Part B – General Development Controls

### Element 2: Building and site controls

Rules	Criteria
2.1 Height of buildings	
R6 Minimum <i>height of buildings</i> is two (2) <i>storeys</i> however uses such as service stations, places of worship or ancillary structures may be one (1) <i>storey</i> .	C6 Buildings achieve a compact urban form and are consistent with the desired planning outcomes described in the introduction of this document.

3.1 Building design - general	
	C7
There is no applicable rule.	<ul> <li>Development complies with all of the following:</li> <li>a) contributes to the desired planning outcomes of the town centre as described in the introduction of this document</li> </ul>
	<ul> <li>b) corner buildings contain focal points providing architectural interest and variety to the building design</li> </ul>
	<ul> <li>entrances to common lobbies for residential use provide strong visual connection to the street and ensure a high level of surveillance</li> </ul>
	<ul> <li>buildings incorporate sun shading to reduce summer sun into the building interior</li> </ul>
	<ul> <li>e) car parking structures are designed to integrate with the built form of adjoining development.</li> </ul>
R8	
Open structured car parks, loading docks and substations are not located on frontages to the street in the area shown in Figure 6.	This is a mandatory requirement. There is no applicable criterion.

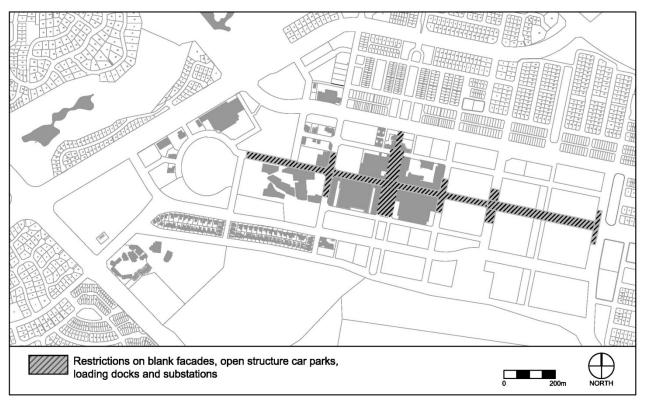
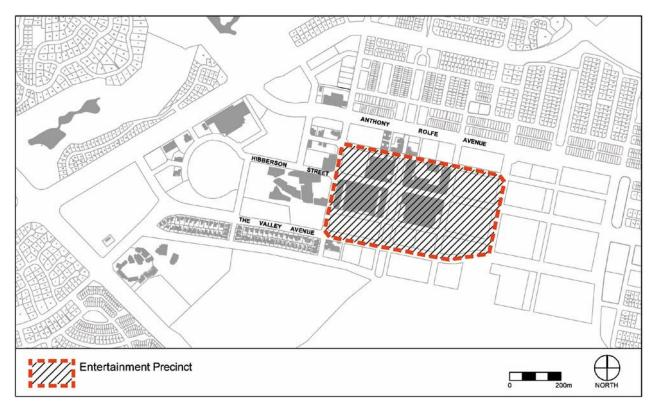


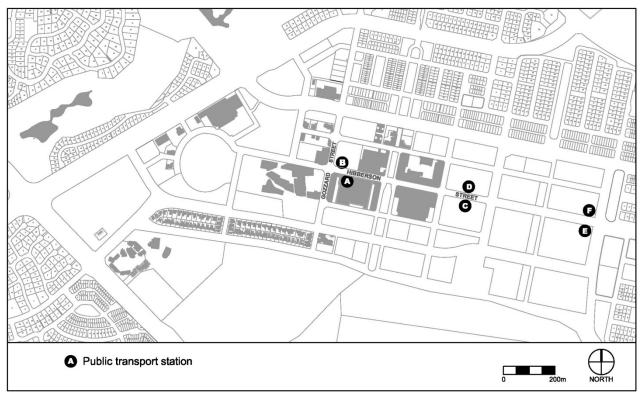
Figure 6 Restrictions on blank facades



#### Figure 7 Entertainment precinct

Note: Land included in the entertainment precinct includes blocks that may be affected by noise from external sources. Development of multi unit housing in this area is subject to the noise attenuation requirements contained in the multi unit housing development code.

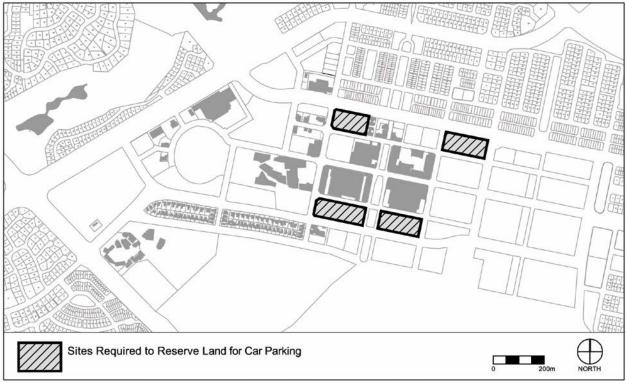
Rules	Criteria
3.2 Public transport stations and adjacent d	evelopment
R9 Public transport stops or stations are provided at the locations shown in Figure 8.	<ul> <li>C9</li> <li>The location of public transport stations on</li> <li>Hibberson Street achieve all of the following:</li> <li>a) supports public transport usage by town centre patrons</li> <li>b) provides access to retail and office areas</li> <li>c) is endorsed by the Territory</li> </ul>
There is no applicable rule.	C10 New buildings adjacent to a (current or future) public transport station shown in Figure 8 are designed to support public transport use by providing a comfortable environment for public transport patrons which is a short walking distance from a public transport station and locating a major public entrance of the development within close walking distance to the public transport station.





#### Element 4: Parking and site access

Rules		Criteria
4.1	Sites for public car parking	
R11	I	C11
Development on <i>sites</i> identified in Figure 9 includes one (1) of the following: a) surface car park with number of spaces		Development on <i>sites</i> identified in Figure 9 may be considered where the development achieves all of the following:
b)	endorsed by the Territory agency responsible for transport planning other development where all of the following	<ul> <li>any additional parking provision requirements (under the <i>Parking and</i> <i>Vehicular Access General Code</i>) for the</li> </ul>
	<ul> <li>are provided:</li> <li>i) provide a number of car parking spaces endorsed by the Territory agency responsible for transport planning</li> </ul>	<ul> <li>development</li> <li>b) makes a substantial contribution to the long-term public parking supply for the whole town centre as endorsed by the Territory.</li> </ul>
<ul> <li>ii) accommodate onsite any addition demand for car parking generate development</li> </ul>	demand for car parking generated by the	
	<ul> <li>iii) ensure the number of car parking spaces identified in R11 b) i) remains available for public access</li> </ul>	
	iv) complies with the <i>Parking and Vehicular</i> Access General Code.	



#### Figure 9 Location of *sites* for public car parking

Rules	Criteria
4.2 Restrictions on driveway access	
R12	
Driveway access or egress to Hibberson Street, Flemington Road and Gungahlin Place is not permitted, other than for ceremonial and visitor access, in the areas shown in Figure 10.	This is a mandatory requirement. There is no applicable criterion.

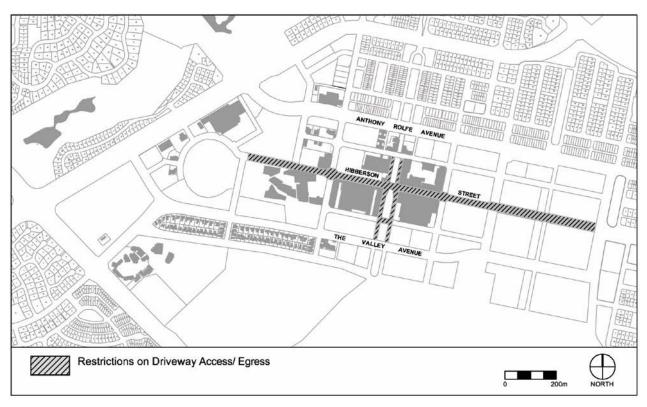


Figure 10 Restriction on driveway access and egress

#### Element 5: Amenity

Rules	Criteria
5.1 Design of Hibberson Street public realm	
	Criteria         C13         Hibberson Street, between Gozzard Street and Kate Crace Street, has all of the following characteristics:         a)       provides convenient pedestrian access along both sides of Hibberson Street to promote an accessible and safe environment for active shop fronts         b)       provides convenient and safe pedestrian access across Hibberson Street at appropriate locations between the adjacent retailing         c)       provides direct and visible pedestrian access to public transport facilities along Hibberson Street.         C14       Gungahlin Place, between Ernest Cavanagh Street and The Valley Avenue, has all of the following characteristics:         a)       provide direct and convenient east-west and north-south pedestrian access in Gungahlin Place between adjacent retailing and community amenities
	<ul> <li>active snop fronts</li> <li>provide open space in Gungahlin Place that allows for outdoor seating areas and promotes uses such as community events, markets, cafes and kiosks</li> </ul>
	<ul> <li>d) provide unobtrusive weather protection and high quality landscaping within Gungahlin Place that is consistent with the surrounding character and use of Gungahlin Place.</li> </ul>

Ru	les	Criteria
5.3	Active frontage	
Mar	building frontages shown as 'Active Frontage – ndatory' in Figure 11, building design is to nply with all of the following: buildings fronting streets and / or public open spaces incorporate display windows and shop fronts at the ground floor level buildings incorporate direct pedestrian access at grade with the verge level for access and egress for persons with disabilities buildings incorporate a minimum of two shop fronts and entrances per frontage.	This is a mandatory requirement. There is no applicable criterion.
Ada	building frontages shown as 'Active Frontage – aptable Built Form' in Figure 11, building design o comply with all of the following: buildings fronting streets and/or public open spaces incorporate display windows or shop fronts at the ground floor level direct pedestrian access at grade with the verge level is to be provided for access and egress for persons with disabilities.	<ul> <li>C16</li> <li>For buildings fronting streets identified as 'Active Frontage – Adaptable Built Form' in Figure 11, development at ground floor level achieves all of the following:</li> <li>a) be adaptable for shops</li> <li>b) where building access is provided, direct pedestrian access is at street level.</li> </ul>
From a from inco	building frontages shown as "Partial Active ntage" in Figure 11, no less than 20% of ontage to the street or public open space orporates shop fronts with pedestrian access at und floor level.	C17 Each street frontage of a development can be adapted to incorporate active frontages with direct pedestrian access.

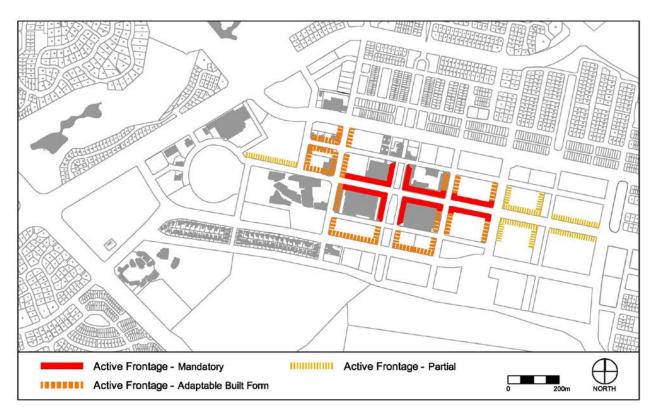


Figure 11	Active frontage	requirements
	/ tott to the state go	. oquin onnonito

Rules	Criteria	
5.4 Landscape		
There is no applicable rule.	<ul> <li>C18 <ul> <li>Landscaping achieves all of the following:</li> <li>a) is sensitive to <i>site</i> attributes, including <i>streetscapes</i> and landscapes of documented heritage significance</li> <li>b) use of vegetation types and landscaping styles which complement the <i>streetscape</i> character and integrate with Gungahlin Place, linear parks, public spaces, reserves and public transport corridors</li> <li>c) contributes to energy efficiency and amenity of public space by providing substantial shade in summer, especially to west-facing windows and open car park areas, and admitting winter sunlight to outdoor and indoor spaces</li> <li>d) satisfies utility maintenance requirements and minimises the visual impact and risk of damage to aboveground and underground utilities</li> <li>e) provides landscaping with low and high elements which does not obscure or obstruct sightlines to building entries, paths and driveways to reduce the actual or perceived personal safety and security</li> </ul></li></ul>	

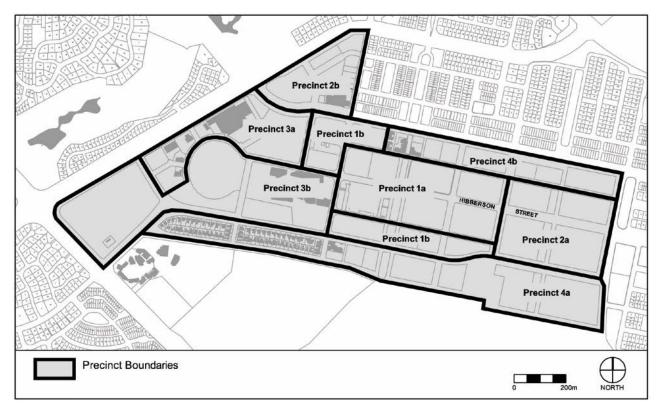
<ul> <li>f) tree planting in and around car parks to provide shade and soften the visual impact of parking areas</li> </ul>
<ul> <li>g) Water Sensitive Urban Design (WSUD)</li> <li>principles are applied to all landscape</li> <li>treatments within the town centre</li> </ul>
<ul> <li>h) Drought tolerant plant species are used in both public and private realms to contribute to a high quality landscape character.</li> </ul>

This page is intentionally blank.

# Part C – Area Specific Controls

This part contains controls that apply to development within the selected areas in the Gungahlin Town Centre.

To remove any doubt, the provisions in this part apply to development in the precincts. Where there is any consistency between parts B and C, the latter shall prevail to the extent of any consistency.



#### Figure 12 Precinct areas within the Gungahlin Town Centre

Gungahlin Town Centre has several precincts as the following:

- Precinct 1a Retail Core
- Precinct 1b Retail Core Mixed Use
- Precinct 2a Office Core
- Precinct 2b Office Park
- Precinct 3a Services and Trades
- Precinct 3b Major Community and Recreation Facilities
- Precinct 4a Southern Transition
- Precinct 4b Northern Transition

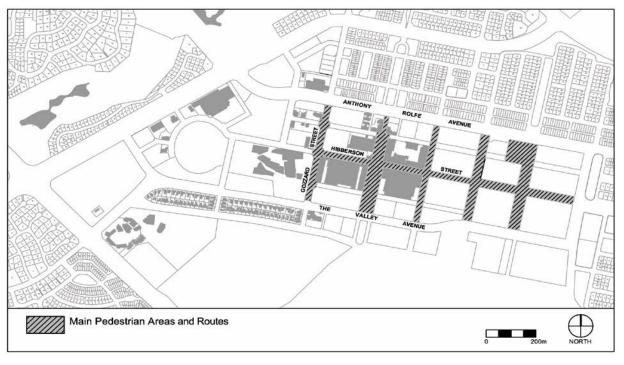
#### In this part

*Large retail anchor* means a department store, cinema complex with more than 3 screens or a supermarket or retail outlet of 1 200m<sup>2</sup> or more in *gross floor area*.

### Part C(1) – Precinct 1a – Retail core

#### Element 1: Restrictions on use

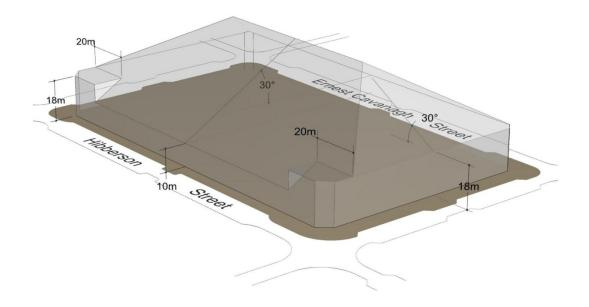
Rules	Criteria
1.1 Protection of retail expansion opportunities	
R19	
The following uses are not permitted on both the ground and first floors of buildings in Precinct 1a:	This is a mandatory requirement. There is no applicable criterion.
Serviced apartment	
RESIDENTIAL USE	
1.2 Development in Gungahlin Place (Gungahlin sections 36, 37 and 38)	
R20	
Development achieves all of the following: a) a maximum of 200 m <sup>2</sup> GFA per section	This is a mandatory requirement. There is no applicable criterion.
b) a maximum of 75m <sup>2</sup> GFA per tenancy	
c) is endorsed by the land custodian.	
1.3 Distribution and coordination of retail	
R21	
Each section contains at least one large retail anchor.	This is a mandatory requirement. There is no applicable criterion.
Note: The definition of <i>large retail anchor</i> can be found on the first page of Part C of this code.	



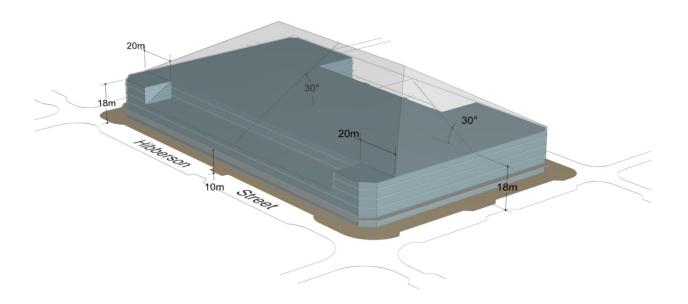
#### Figure 13 Main pedestrian areas and routes

#### Element 2: Building and site controls

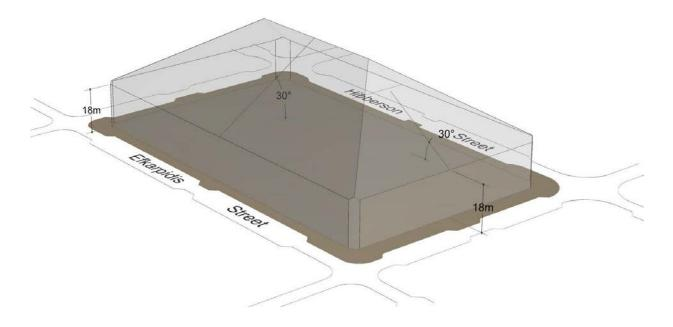
Rules	Criteria
2.1 Building envelope	
R22	
Rooftop building elements, including lift overruns and plant and equipment are contained within the building envelope controls shown in Figure 14 for <i>sites</i> north of Hibberson Street and Figure 15 for <i>sites</i> south of Hibberson Street.	This is a mandatory requirement. There is no applicable criterion.
Note: Minor encroachments of building envelopes are addressed below, in a separate provision.	



Note: This illustration shows a potential built form within the building envelope



#### Figure 14 Building envelope in Precinct 1a (north side of Hibberson Street)



Note: This illustration shows a potential built form within the building envelope

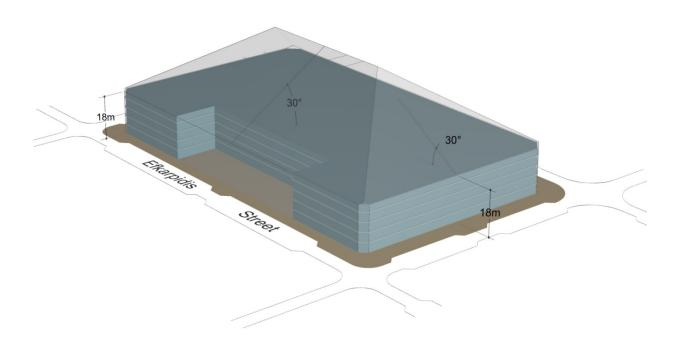
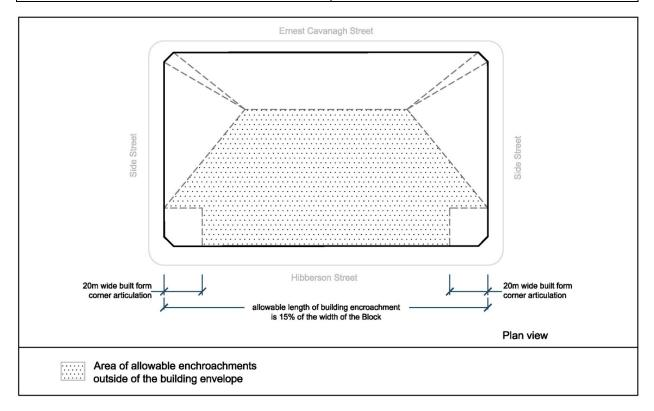


Figure 15 Building envelope in Precinct 1a (south side of Hibberson Street)

Rules	Criteria
2.2 Protection of solar access for activities	on south side of Hibberson Street
R23	
For development on sections on the northern side of Hibberson Street, encroachment above the building envelope shown in Figure 14 is permitted <b>only</b> in the area identified in Figure 16 where all of the following is achieved:	This is a mandatory requirement. There is no applicable criterion.
<ul> <li>a) on the vertical plane, the height of any building elements is a maximum 1.5m above the 30 degree pitch on the building envelope</li> </ul>	
<ul> <li>b) on the horizontal plane, the length of all building elements is a maximum of 15% of the length of each block frontage.</li> </ul>	



#### Figure 16 Building envelope in Precinct 1a (south side of Hibberson Street)

Rules	Criteria
2.3 Setbacks	
R24 Buildings are joined at party walls and built to the front property boundary along main pedestrian areas and routes identified in Figure 13.	<ul> <li>C24</li> <li>Buildings achieve all of the following: <ul> <li>a) consistency with desired planning outcomes</li> <li>b) compatibility with adjacent development.</li> </ul> </li> <li>Minor setbacks in building alignment may be permitted to provide small spaces for active uses.</li> </ul>

Rules		Criteria
3.1 Building Design		
R25 The minimum ground floor ceiling height is 3.6m.	level floor to	C25 Ground floor level of buildings are designed to be adaptable for commercial use.
There is no applicable rule		<ul> <li>C26</li> <li>Major public entrances of retail centres achieve all of the following:</li> <li>a) are visible from the major public entrances of nearby retail centres</li> <li>b) provide convenient access between major</li> </ul>
		public entrances of nearby retail centres.
3.1 Awnings		
R27		
	awnings that comply for the full extent of the g main pedestrian areas	This is a mandatory requirement. There is no applicable criterion.
and routes identified i	• •	
b) awnings are to be a n cantilever width	-	
<ul> <li>c) awnings are to be a n above finished paven the verge</li> </ul>	ninimum height of 3m nent or ground level of	
<ul> <li>awnings are to be intended of the design at the first floor</li> </ul>	egrated into the building r level.	

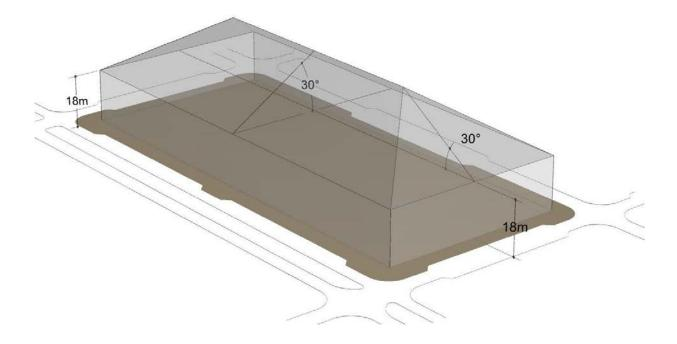
# Part C(2) – Precinct 1b – Retail core mixed use

#### Element 1: Restrictions on use

Rules	Criteria
1.1 Scale of retail activity	
R28	
Until the six sections in Precinct 1a contains one (1) <i>large retail anchor</i> , the following uses in Precinct 1b are restricted to a maximum of 200m <sup>2</sup> <i>Gross Floor Area</i> per tenancy:	This is a mandatory requirement. There is no applicable criterion.
Department Store	
Discount Department Store	
Supermarket	
SHOP selling food	
<b>Note:</b> This rule restricts the scale of the listed developments until the retail core area is developed. The definition of <i>large retail anchor</i> can be found on the first page of Part C of this code.	
1.2 Serviced apartment and RESIDENTIAL US	SE
R29	
The following uses are not permitted on both the ground and first floors of buildings in Precinct 1b: Serviced apartment RESIDENTIAL USE	This is a mandatory requirement. There is no applicable criterion.

#### Element 2: Building and site controls

Rules	Criteria
2.1 Building envelope and setbacks	
R30 All building elements, including lift overruns and roof top plant are contained within the building envelope controls shown in Figure 17.	This is a mandatory requirement. There is no applicable criterion.
R31 Buildings are joined at party walls and built to the front property boundary along main pedestrian areas and routes identified in Figure 13.	<ul> <li>C31</li> <li>Buildings achieve all of the following: <ul> <li>a) consistency with desired planning outcomes</li> <li>b) compatibility with adjacent development.</li> </ul> </li> <li>Minor setbacks in building alignment may be permitted to provide small spaces for active uses.</li> </ul>



Note: This illustration shows a potential built form within the building envelope

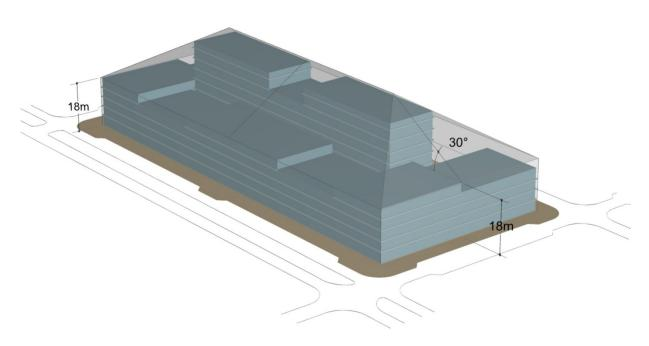


Figure 17 Building envelope in Precinct 1b

Rul	es	Criteria
3.1	3.1 Building Design	
R32		C32
The	minimum ground floor level floor to	Ground floor level of buildings are designed to
ceili	ng height is 3.6m.	be adaptable for commercial use.
3.2	Awnings	
R33		
	dings must incorporate awnings that comply all of the following:	This is a mandatory requirement. There is no applicable criterion.
a)	cantilevered awnings for the full extent of the building frontage along main pedestrian areas and routes identified in Figure 13	
b)	awnings are to be a minimum of 3m in cantilever width	
c)	awnings are to be a minimum height of 3m above finished pavement or ground level of the verge	
d)	awnings are to be integrated into the building design at the first floor level.	

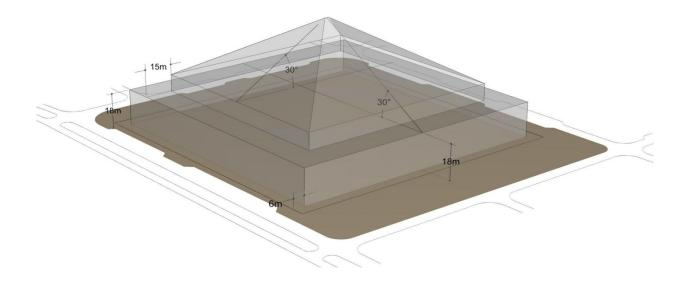
# Part C(3) – Precinct 2a – Office core

#### Element 1: Restrictions on use

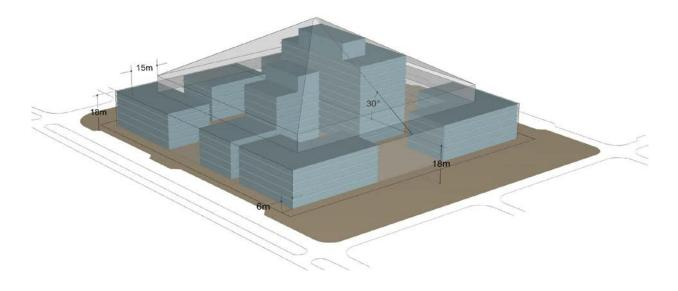
Rules	Criteria
1.1 Protection of office development	·
R34 The following uses are not permitted on <i>sites</i> in Precinct 2a: Serviced <i>apartment</i> <i>RESIDENTIAL USE</i>	This is a mandatory requirement. There is no applicable criterion.
1.2 Street level uses	
R35 A minimum of one (1) of the following uses is provided at the ground floor level adjacent to the street or main building entry for buildings of 2,000m <sup>2</sup> or greater: <i>Business agency</i> <i>Drink establishment</i> <i>Health facility</i> <i>Public agency</i> <i>Restaurant</i> <i>SHOP</i> with a maximum GFA of 200m <sup>2</sup> .	C35 Buildings facing main pedestrian areas and routes identified in Figure 13 incorporate uses that generate activity at the ground level in the public space.

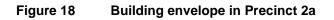
#### Element 2: Building and site controls

2.1 Building envelope and setbacks	
R36 All building elements, including lift overruns and roof top plant are contained within the building envelope illustrated in Figure 18.	This is a mandatory requirement. There is no applicable criterion.
Note: Building envelopes shown in Figure 18 and 19 are applied to whole sections in precinct 2a.	
R37 Minimum 6m setback to all front boundaries as illustrated in Figures 18 and 19.	This is a mandatory requirement. There is no applicable criterion.



Note: This illustration shows a potential built form within the building envelope





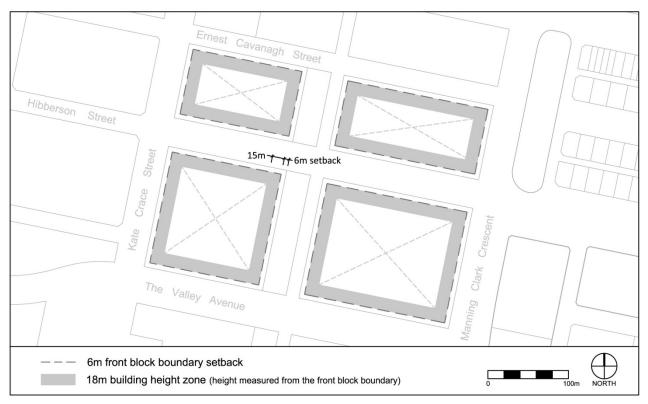


Figure 19 Setbacks and building height zones in Precinct 2a

Rules	Criteria
3.1 Location of public entrances	
There is no applicable rule.	C38 To provide public entrances that are easily identifiable and convenient, the development achieves all of the following:
	a) entrances to commercial and other uses provide a strong visual connection to the street
	<ul> <li>b) the main building entrance relates to the overall bulk and scale of the building to emphasise the entrance to main lobby or foyer</li> </ul>
	<ul> <li>provide articulated building entrance to the street and/ or public space at grade with the adjoining verge or finished <i>site</i> levels.</li> </ul>

Rules	Criteria
3.2 Landscape	
There is no applicable rule.	<ul> <li>C39</li> <li>Provide a high quality landscape character to the office core Precinct 2a and achieve all of the following:</li> <li>a) a documented landscape design showing how landscape associated with the development addresses all of the items described in criterion C18 in this code</li> <li>b) use vegetation types and landscaping styles which complement the <i>streetscape</i> character and integrate with the north-south linear park, public spaces, reserves and public transport corridors.</li> </ul>

# Part C(4) – Precinct 2b – Office park

#### Element 1: Restrictions on use

Rules	Criteria
1.1 Street level uses	
R40 A minimum of one (1) of the following uses is provided at the ground floor level abutting the street or main building entry for buildings of 2,000m <sup>2</sup> or greater: <i>Business agency</i> <i>Drink establishment</i> <i>Health facility</i> <i>Public agency</i> <i>Restaurant</i> <i>SHOP</i>	C40 Buildings abutting the street or main building entry incorporate uses that generate activity at the ground level in the public space.

#### Element 2: Building and site controls

2.1 Building height	
R41 Maximum <i>height of buildings</i> is 23 metres above the <i>datum ground level</i> .	C41 Maximum <i>height of buildings</i> comply with all of the following:
For leases granted before 30 November 2010, this provision will not apply until five (5) years from that date, being 30 November 2015.	<ul> <li>a) are compatible with adjacent development</li> <li>b) are appropriate to scale and function of use</li> <li>c) minimise detrimental impacts, including overshadowing and excessive scale</li> <li>d) contribute to the desired planning outcomes.</li> </ul>

3.1 Location of public entrances	
	C42
There is no applicable rule.	<ul> <li>To provide public entrances that are easily identifiable and convenient, the development provides all of the following:</li> <li>a) entrances to commercial and other uses provide a strong visual connection to the street</li> <li>b) the main building entrance relate to the overall bulk and scale of the building to emphasise the entrance to main lobby or foyer</li> <li>c) provide articulated building entrance to the street and/ or public space that is at grade with the adjoining verge or finished <i>site</i> levels.</li> </ul>

### Part C(5) – Precinct 3a – Services and Trades

#### Element 2: Building and site controls

Rules	Criteria	
2.1 Height and setbacks		
R43 Maximum <i>height of buildings</i> is 14 metres above the <i>datum ground level</i> .	<ul> <li>C43 <ul> <li>Height of buildings comply with all of the following:</li> <li>a) are compatible with existing character in the Service Trades Precinct</li> <li>b) is appropriate to the scale and function of the use</li> <li>c) minimise detrimental impact to adjacent open space and development, including overshadowing and excessive scale.</li> </ul> </li> </ul>	
R44 Buildings maintain a continuous <i>building line</i> along Hibberson Street.	<ul> <li>C44</li> <li>Building setbacks comply with all of the following: <ul> <li>a) frontages to Hibberson Street maintain a continuous <i>building line</i></li> </ul> </li> <li>b) setbacks in building alignment may be permitted where it provides small spaces for active uses and / or building entrances.</li> </ul>	

3.1 Building design	
	C45
There is no applicable rule.	<ul> <li>To provide development that is identifiable and contributes to the existing <i>streetscape</i> character, the development is to provide all of the following:</li> <li>a) entrances provide a strong visual connection to the street and ensure a high level of surveillance</li> </ul>
	<ul> <li>b) building frontages to streets provide interesting and attractive facades that positively contribute to the <i>streetscape</i>.</li> </ul>

# Part C(6) – Precinct 3b – Major Community and Recreation Facilities

#### Element 1: Building and site controls

Rules	Criteria
2.1 Height and setbacks	
R46 Maximum <i>height of buildings</i> is 14m above the <i>datum ground level</i> .	<ul> <li>C46</li> <li>Maximum <i>height of buildings</i> comply with all of the following:</li> <li>a) are compatible with adjacent development</li> <li>b) are appropriate to the scale and function of the use</li> <li>c) minimise detrimental impacts, including overshadowing and excessive scale.</li> </ul>
R47 A minimum setback of 6 metres applies to Warwick Street and The Valley Avenue street frontages.	<ul> <li>C47</li> <li>Setbacks comply with all of the following: <ul> <li>a) are compatible with adjacent development</li> <li>b) are appropriate to the scale and function of the use</li> <li>c) minimise detrimental impacts, including overshadowing and excessive scale.</li> </ul> </li> </ul>

#### Element 3: Built form

3.1 Building design			
	C48		
There is no applicable rule.	<ul> <li>To provide development that is identifiable and contributes to the existing <i>streetscape</i> character, development achieves all of the following:</li> <li>a) entrances have a strong visual connection to the street</li> <li>b) ensure a high level of surveillance</li> <li>c) building frontages to streets provide interesting and attractive facades that positively contribute to the <i>streetscape</i></li> </ul>		
	<ul> <li>building frontage onto The Valley Avenue is to provide articulation in the building facade.</li> </ul>		

#### **Element 5: Amenity**

5.1 Open space				
	C49			
There is no applicable rule.	<ul> <li>Provide a landscape buffer along the southern <i>block</i> boundary parallel to The Valley Avenue that achieves all of the following:</li> <li>a) variety in vegetation species and sizes</li> <li>b) vegetation types and landscaping styles that complement the <i>streetscape</i> character, particularly street trees on The Valley Avenue, public spaces and reserves</li> <li>c) is appropriate to the bulk and scale of the development.</li> </ul>			

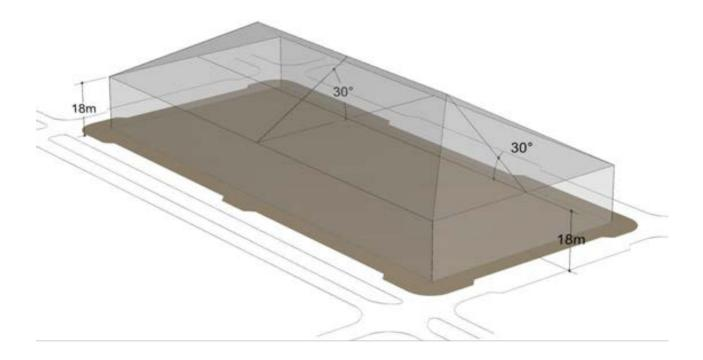
# Part C(7) – Precinct 4a – Southern Transition

#### Element 2: Building and site controls

Criteria		
This is a mandatory requirement. There is no applicable criterion.		
ngahlin		
C51		
Amalgamation of less than six (6) <i>blocks</i> is permitted where less than six (6) adjoining single <i>dwelling blocks</i> remain in a section and these adjoining single <i>dwelling blocks</i> are all amalgamated. The resulting <i>block</i> is required to have approximately equal frontage to both The Valley Avenue and Delma View.		
This is a mandatory requirement. There is		
no applicable criterion.		
C53 Minor boundary realignments to the side boundaries of redevelopment <i>sites</i> shared with single <i>dwelling blocks</i> is only permitted where the resulting development on the affected <i>blocks</i> is consistent with Rule R56 and Rule R57 of this Code.		
This is a mandatory requirement. There is no applicable criterion.		

Rules	Criteria
R55	C55
Development is built to a minimum 4m <i>front boundary</i> setback to all street frontages.	Minor encroachments into the front setback are permitted to allow for elements such as awnings, sun shading and roof overhang.
R56	
Articulation is provided to a minimum depth of 2m behind the front setback to all street frontages for all <i>storeys</i> in the development.	This is a mandatory requirement. There is no applicable criterion.

3.1 Building design			
	C56		
There is no applicable rule.	<ul> <li>Buildings are to contribute to the public realm that is safe and convenient by providing the following:</li> <li>a) corner buildings are to provide focal points providing interest and variety</li> <li>b) building entrances are to be at grade with the adjoining verges or finished <i>site</i> levels to provide level building access</li> <li>c) entrances to commercial and residential uses are to provide a strong visual connection to the street</li> <li>d) entrances ensure a high level of surveillance.</li> </ul>		



Note: The following illustration shows a potential built form within the building envelope

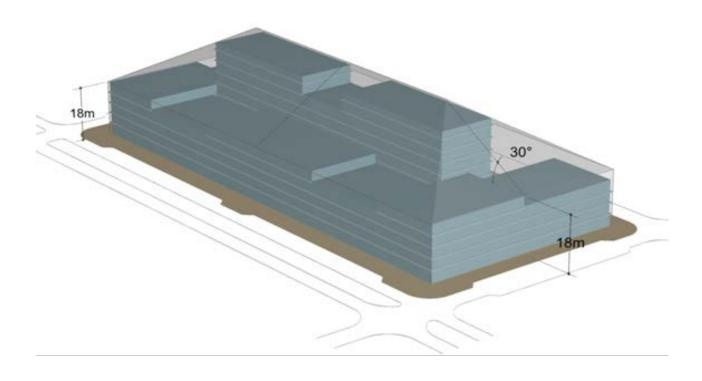


Figure 20 Building envelopes in Precinct 4a and Precinct 4b

# Part C(8) – Precinct 4b – Northern Transition

#### Element 2: Building and site controls

Rules	Criteria		
2.1 Building envelope and setbacks			
R58 All building elements, including lift overruns and roof top plant are contained within building	This is a mandatory requirement. There is no applicable criterion.		
envelope controls shown in Figure 20.			
R59 Buildings are joined at party walls and built to the	C59 Buildings achieve all of the following:		
front property boundary along Anthony Rolfe Avenue and main pedestrian areas and routes	<ul> <li>a) strong urban edge for the town centre along Anthony Rolfe Avenue</li> </ul>		
identified in Figure 13.	b) compatibility with adjacent development		
	<ul> <li>consistency with desired planning outcomes.</li> </ul>		

3.1	Building design		
There is no applicable rule.		<ul> <li>C60</li> <li>Buildings are to contribute to the public realm that is safe and convenient by providing all of the following: <ul> <li>a) corner buildings are to provide focal points giving interest and variety</li> <li>b) building entrances are to be at grade with the adjoining verges or finished <i>site</i> levels to provide level building access</li> <li>c) entrances to commercial and lobbies to residential use are to provide a strong visual connection to the street and ensure a high level of surveillance.</li> </ul> </li> </ul>	
	dings must incorporate awnings that comply the following: cantilevered awnings for the full extent of the building frontage along main pedestrian areas and routes identified in Figure 13 awnings are to be a minimum of 3m in cantilever width awnings are to be a minimum height of 3m above finished pavement or ground level of the verge awnings are to be integrated into the building design at the first floor level.	This is a mandatory requirement. There is no applicable criterion.	

# Appendix A – Road Reservation

Г

Table 1         Major collector street network requirements					
Street name	The Valley Avenue	The Valley Avenue extension (up to Gundaroo Drive)	Flemington Road (Kate Crace Street to Hamer Street)	Kate Crace Street	North–south leg of ring system at eastern end of the town centre (adjacent to Hamer Street, Manning Clark Crescent south to The Valley Avenue)
Carriageway	4 traffic lanes	4 traffic lanes	2 traffic lanes	4 traffic lanes	4 traffic lanes
Median	required (including turning)	required	required	required (including turning)	required (including turning)
On-street car parking	both sides	not required	both sides	western side only	not required
Verge width each side (m)	7 (northern side) 7 (southern side)	8 (northern side) 7 (southern side)	7 (northern side) 7 (southern side)	7 (western side) 5 (eastern side)	7 (western side) 7 (eastern side)
Bike path each side	yes (refer Figure 4)	yes (refer Figure 4)	yes (refer Figure 4)	yes (refer Figure 4)	yes (refer Figure 4)
Service lane	on the southern side, with parking only on the northern side				
Bus lane each side			yes		

Table 2         Access street network requirements					
Street name	Ernest Cavanagh Street	Access streets (not specifically listed above)	Hibberson Street	Hinder Street	
Carriageway	2 traffic lanes	2 traffic lanes	continue current width	continue current width	
Median	not required	not required			
On-street car parking each side (m)	yes (both sides)	yes (both sides)			
Verge	yes (both sides)	yes (both sides)			