NUZ1 – Broadacre Zone

Zone Objectives

- a) Make provision in a predominantly rural landscape setting for a range of uses which require larger sites and/or a location outside urban areas
- b) Make provision for activities requiring clearance zones or protection from conflicting development
- c) Ensure that development does not adversely impact or visually intrude on the landscape and environmental quality of the locality
- d) Ensure, where appropriate, that development and the use of land does not undermine the future use of land which may be required for urban and other purposes

NUZ1 – Broadacre Zone Development Table

EXEMPT DEVELOPMENT Development approval is not required. Building approval may be required. On leased land, development must be authorised by a lease. Development identified in the Planning and Development Act 2007 as exempt (see sections 133 and 134 of the Act and section 20 and schedule 1 of the Planning and Development Regulation 2008)		
ASSESSABLE DEVELOPMENT		
Development application required. On leased land, development must be authorised by a lease.		
MINIMUM ASSESSMENT TRACK		
CODE Development listed below requires a development application and is assessed in the code track		
	opment	
No development identified.		
MINIMUM ASSESSMENT TRACK MERIT Development listed below requires a development application and is assessed in the merit track, unless specified in schedule 4 of the Planning and Development Act 2007 (as impact track) or		
specified as prohibited development in a precinct map. Development		
agriculture	MAJOR UTILITY INSTALLATION	
ancillary use	minor road	
animal care facility	minor use	
animal husbandry	municipal depot	
caravan park/camping ground	nature conservation area	
cemetery	outdoor recreation facility	
communications facility	parkland	
community activity centre	place of worship	
consolidation	residential care accommodation	
defence installation	scientific research establishment	
demolition	service station	
development in a location and of a type indentified in a precinct map as additional merit track development	sign	
educational establishment	subdivision	
emergency services facility	temporary use	
farm tourism	tourist facility	
health facility	transport depot	
land management facility	veterinary hospital	
major road woodlot MINIMUM ASSESSMENT TRACK IMPACT Development listed below requires a development application and is assessed in the impact track		
1. Development that is not:		
a. Exempt code track or merit track development; or		
 Prohibited development other than development that is permitted under s137 of the Planning and Development Act 2007. 		
2. Development specified in schedule 4 of the Planning and Development Act 2007 and not listed as a prohibited use in this table.		
3. Development that is authorised by a lease and listed as a prohibited use in this table.		

4. Development declared under section 124 or section 125 of the Planning and Development Act 2007 and not listed as a prohibited development in this table.

5. Varying a lease to add a use assessable under the impact track.

PROHIBITED DEVELOPMENT

Douglopment listed below is prohibited douglopment	nt unloss the development is identified electricity	
Development listed below is prohibited developme in this development table as assessable under the		
airport	liquid fuel depot	
aquatic recreation facility	light industry	
boarding house	mining industry	
bulk landscape supplies	mobile home park	
	motel	
business agency caretakers residence		
	multi-unit housing offensive industry	
car park child care centre	office	
civic administration	overnight camping area	
club	pedestrian plaza	
community theatre	place of assembly	
commercial accommodation unit	plant and equipment hire establishment	
craft workshop	plantation forestry	
cultural facility	produce market	
development in a location and of a type identified in a precinct map as additional prohibited development	public agency	
drink establishment	public transport facility	
drive-in cinema	railway use	
financial establishment	recyclable materials collection	
freight transport facility	recycling facility	
funeral parlour	religious associated use	
general industry	relocatable unit	
group or organized camp	restaurant	
guest house	sand and gravel extraction	
habitable suite	SHOP	
hazardous industry	stock/sale yard	
hazardous waste facility	store	
home business	supportive housing	
hospital	tourist resort	
hotel	varying a lease to add a use listed as "prohibited development" in this development table	
incineration facility	vehicle sales	
indoor entertainment facility	warehouse	
indoor recreation facility	waste transfer station	
industrial trades	zoological facility	
land fill site		
RELEVANT CODE		

RELEVANT CODE

Development proposals must comply with the Non Urban Zones Development Code.

NOTE ABOUT ANCILLARY, MINOR AND TEMPORARY USE

Some development that would otherwise be prohibited may be assessed under the merit track if they can be defined as *ancillary*, *minor or temporary use*. For example, a *car park* alone is prohibited, but could be considered if it is ancillary to an *outdoor recreation facility* which is an assessable development under the merit track.

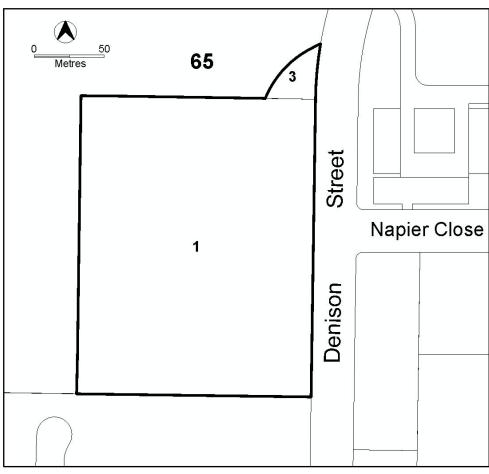


Figure 1 Australian Mint, Deakin

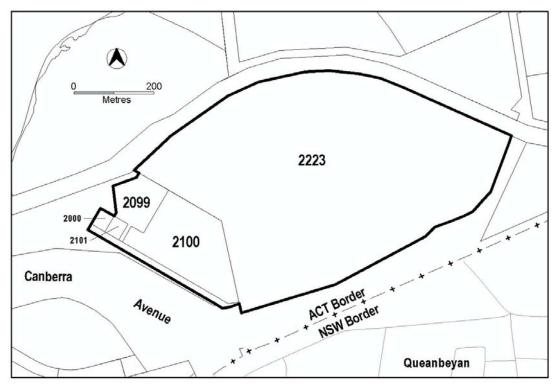
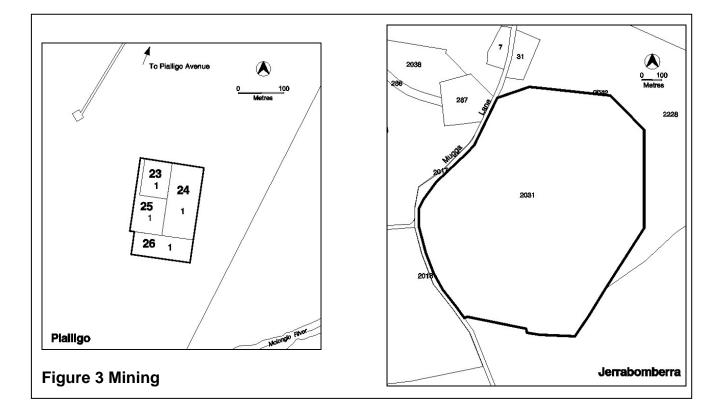


Figure 2 Harman Industrial Area, Jerrabomberra



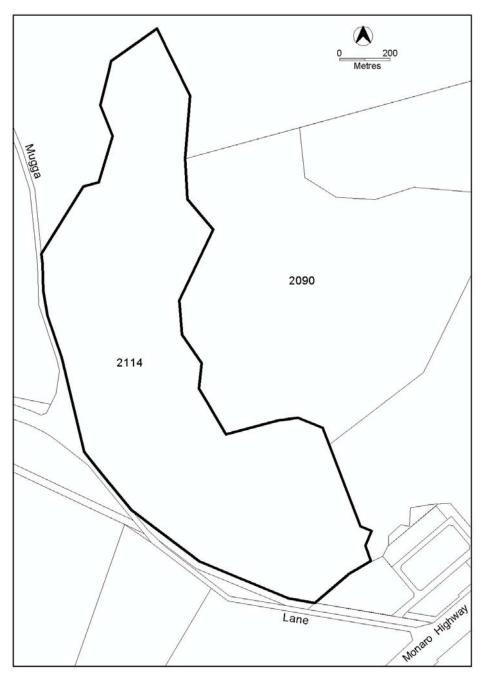
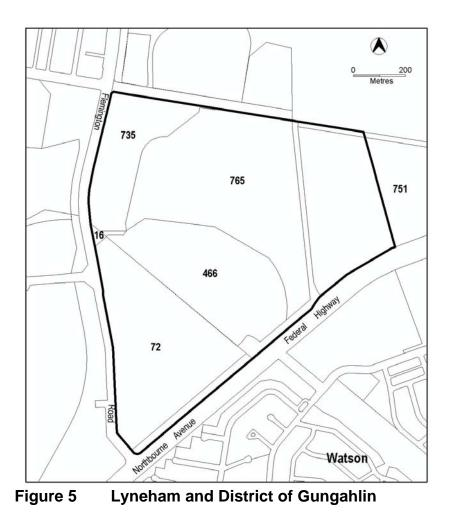
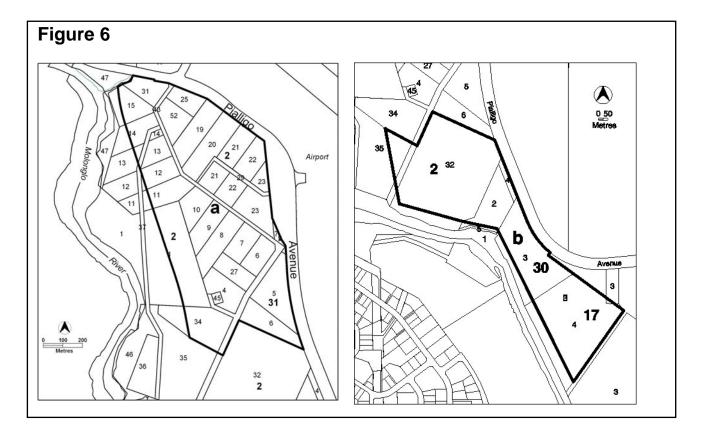


Figure 4 Mugga Lane Landfill, Jerrabomberra

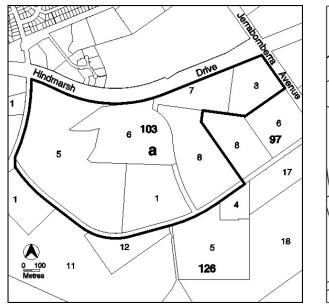


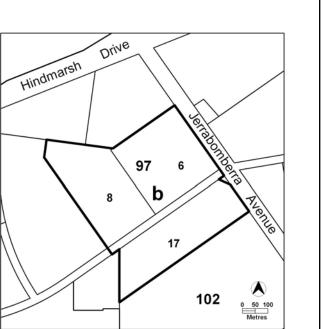


Pialligo 'a'

Pialligo 'b'

Figure 7





Symonston 'a'

Symonston 'b'

NI2008-27

9.1 NUZ1 – Broadacre Zone Development Table Effective: 18 December 2012 page 9