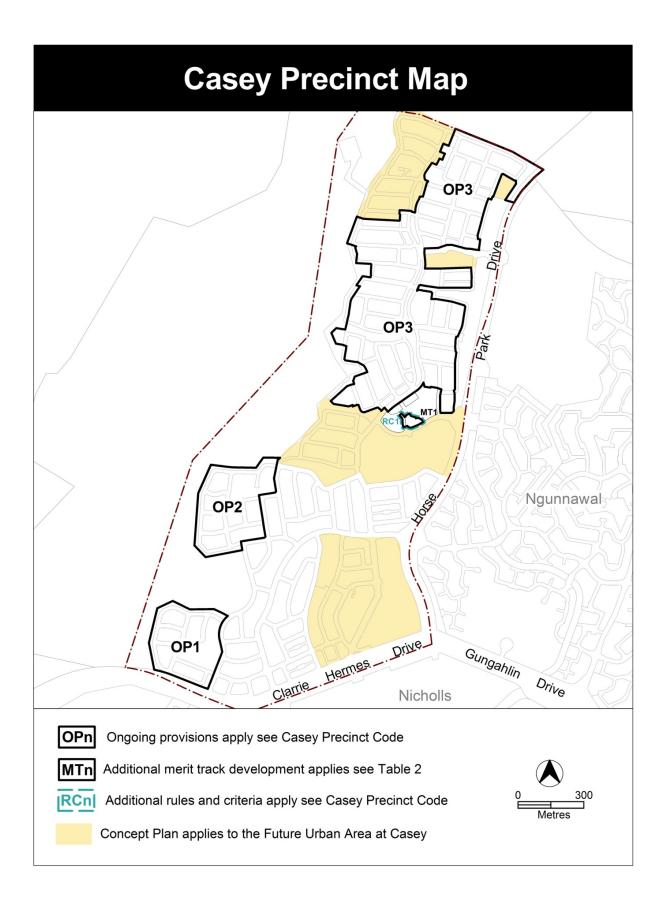


# **Casey Precinct Map and Code**





Effective: 3 May 2013

### **Assessment Tracks**

The following tables identify the additional prohibited development and additional merit track development for blocks and parcels shown in the Casey Precinct Map (identified as PDn or MTn). Development that is exempt from requiring development approval, other prohibited development and the minimum assessment track applicable to each development proposal is set out in the relevant zone development table.

The following table constitutes part of the relevant zone development table.

Table 2 – Additional merit track development

Additional merit track development that may be approved subject to assessment			
Suburb precinct map label	Zone	Development	
MT1	CZ5	craft workshop drink establishment indoor entertainment facility tourist resort	

# **Casey Precinct Code**

### **Contents**

Introduction		4
Additional rule	es and criteria	6
RC1 – Mixed U	lse Commercial Development	6
	Use	6
Element 2:	Buildings2.1 Number of storeys	
Other ongoing	provisions	8
OP1 – Casey re	esidential area 1	8
OP2 – Casey re	esidential area 2	8
OP3 – Casey re	esidential area 3	10
Figures		
_	y residential area 1	
Figure 2 Case	y residential area 2	9
Figure 3 Cases	v residential area 3	10

## Introduction

#### Name

The name of this code is Casey Precinct Code.

#### **Application**

The code applies to the Division of Casey.

#### **Purpose**

This code provides additional planning, design and environmental controls for specific areas or blocks and may also contain references to provisions in other codes.

In conjunction with other relevant codes it will be used by the *Authority* to assess development applications and offer guidance to intending applicants in designing development proposals and preparing development applications.

#### Structure

This code contains additional rules and/or criteria for particular blocks or parcels identified as areas RCn on the precinct map, to be read in conjunction with the relevant development code. It may also contain sub-parts.

Each element has one or more rules and, unless the respective rule is mandatory, each rule has an associated criterion. Rules provide quantitative, or definitive, controls. By contrast, criteria are chiefly qualitative in nature.

In some instances rules are mandatory. Such rules are accompanied by the words "This is a mandatory requirement. There is no applicable criterion." Non-compliance with a mandatory rule will result in the refusal of the development application. Conversely, the words "There is no applicable rule" is found where a criterion only is applicable.

#### **Code hierarchy**

Under the *Planning and Development Act 2007*, where more than one type of code applies to a development, the order of precedence if there is inconsistency of provisions between codes is: precinct code, development code and general code.

If more than one precinct code applies to the site, the most recent precinct code takes precedence to the extent of any inconsistency.

#### **Definitions**

Defined terms, references to legislation and other documents are italicised.

Definitions of terms used in this code are listed in part 13 of the Territory Plan or, for terms applicable only to this code, associated with the respective rule.

NI2008-27

Acronyms

ACTPLA Planning and Land Authority within the ACT Environment and

Sustainable Development Directorate

EPA ACT Environment Protection Authority

ESA ACT Emergency Services Agency

ESDD ACT Environment and Sustainable Development Directorate

NCA National Capital Authority

P&D Act Planning and Development Act 2007

TAMS ACT Territory and Municipal Services Directorate

Effective: 3 May 2013

# Additional rules and criteria

This part applies to blocks and parcels identified in the Casey Precinct Map (RCn). It should be read in conjunction with the relevant zone development code and related codes.

# **RC1 – Mixed Use Commercial Development**

This part applies to blocks and parcels identified in area RC1 shown on the Casey Precinct Map.

#### Element 1: Use

Rules	Criteria			
1.1 Ground floor use				
R1 One or more of the following uses are not permitted above the ground floor:  a) COMMUNITY USE  b) craft workshop	C1 Noise generating uses are located to minimise impacts on residential or commercial accommodation.			
c) indoor entertainment facility d) indoor recreation facility e) NON RETAIL COMMERCIAL USE f) restaurant g) SHOP				
1.2 Ground floor use – floor area limit				
R2 Where development includes one or more of the following:  a) COMMUNITY USE  b) craft workshop  c) indoor entertainment facility  d) indoor recreation facility  e) NON RETAIL COMMERCIAL USE  f) Restaurant  g) SHOP  the maximum gross floor area per establishment or tenancy is 200 m²	The scale of leisure, recreation, community and commercial activities included with multi unit housing development achieves all of the following:  a) ancillary to RESIDENTIAL USE  b) services the local residents only			

# **Element 2: Buildings**

Rules	Criteria		
2.1 Number of storeys			
R3	C3		
The maximum number of storeys is 3.	Buildings achieve all of the following:		
	a) compatibility with the desired character		
	b) reasonable solar access to dwellings on adjoining residential blocks and their associated private open space		
	The maximum number of storeys is 4.		

# Other ongoing provisions

This part applies to blocks and parcels identified as ongoing provisions (OPn) in the Casey Precinct Map. It should be read in conjunction with the relevant zone development code and related codes.

# OP1 - Casey residential area 1

This part applies to blocks and parcels identified in area OP1 shown on the Casey Precinct Map.

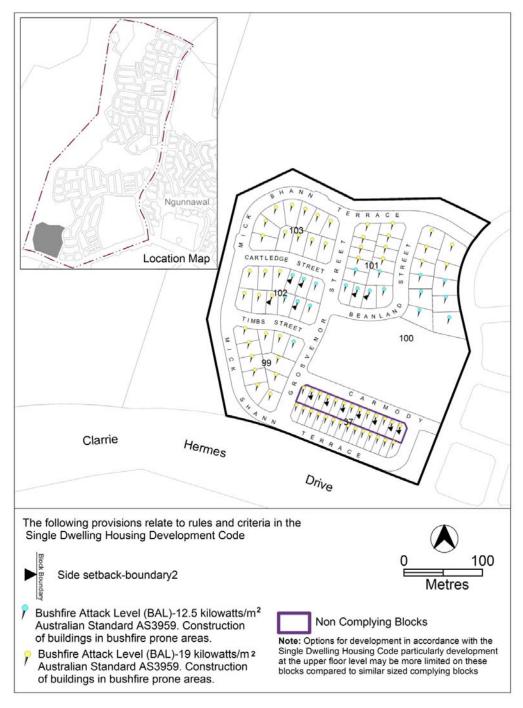


Figure 1 Casey residential area 1

NI2008-27

## **OP2 – Casey residential area 2**

This part applies to blocks and parcels identified in area OP2 shown on the Casey Precinct Map.

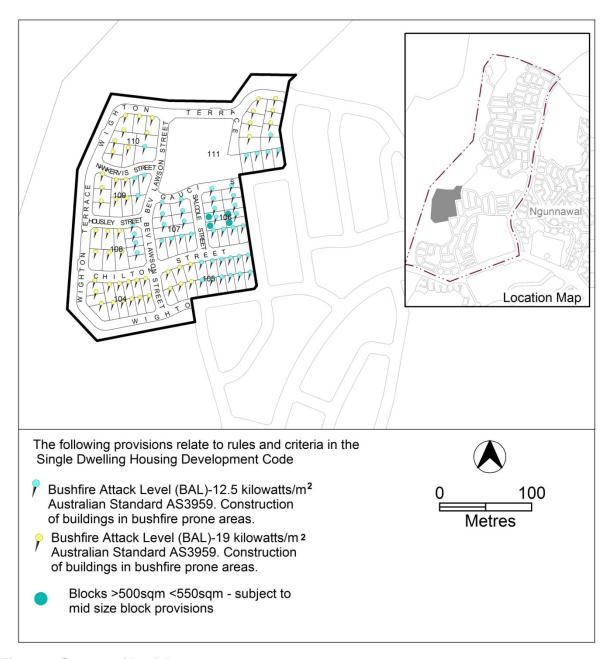


Figure 2 Casey residential area 2

page 9

Effective: 3 May 2013

## OP3 – Casey residential area 3

This part applies to blocks and parcels identified in area OP3 shown on the Casey Precinct Map.

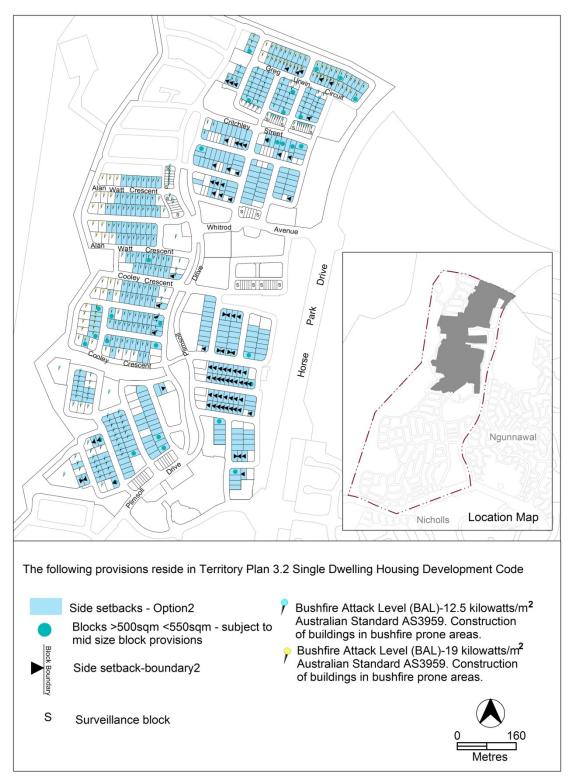


Figure 3 Casey residential area 3