

Territory Plan Zones and Overlays


(Refer to the Territory Plan at ACT Legislation Register www.legislation.act .gov.au/ni/2008-27/current/default.asp)

Designated Areas:



See National Capital Plan

Residential:



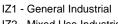
RZ2 - Suburban Core RZ3 - Urban Residential

RZ4 - Medium Density Residential RZ5 - High Density Residential

Commercial:

CZ1 - Core
CZ2 - Business
CZ3 - Services
CZ4 - Local Centre
CZ5 - Mixed Use
CZ6 - Leisure and Accommodation

Industrial:



IZ2 - Mixed Use Industrial

Community Facility:

CFZ - Community Facility

Parks and Recreation:

PRZ1 - Urban Open Space PRZ2 - Restricted Access Recreation

Transport and Services:

TSZ1 - Transport TSZ2 - Services

Non-Urban:

NUZ1 - Broadacre NUZ2 - Rural NUZ3 - Hills, Ridges and Buffer NUZ4 - River Corridor NUZ5 - Mountains and Bushland



- FUA **Future Urban Area**
 - **Special Requirements** apply flanking Main Avenues and Approach Routes (see National Capital Plan)
- **OODERING TRANSPORT ROUTE**

NOTE:

District and Suburb Precinct Maps and Codes are not shown on this map. Refer to the Territory Plan on the ACT Legislation Register www.legislation.act .gov.au/ni/2008-27/current/default.asp section **10 Precinct Maps and Codes.**



Public Land, arrows point inwards •• and encompass the type of public

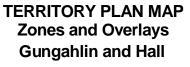
Pa-i

land reserve listed below (see also Chapter 10 of the Planning and Development Act 2007)

Type of Public Land Reserve:

(see also Schedule 3 of the Planning and Development Act 2007)

- Pa a wilderness area Pb a national park
- Pc a nature reserve
- Pd a special purpose reserve Pe an urban open space
- Pf a cemetery or burial ground
- Pg the protection of water supply Ph a lake
- Pi a sport and recreation reserve



Incorporating amendments to 02 October 2013

NI2008-27

Authorised by the ACT Parliamentary Counsel - also accessible at www.legislation.act.gov.au