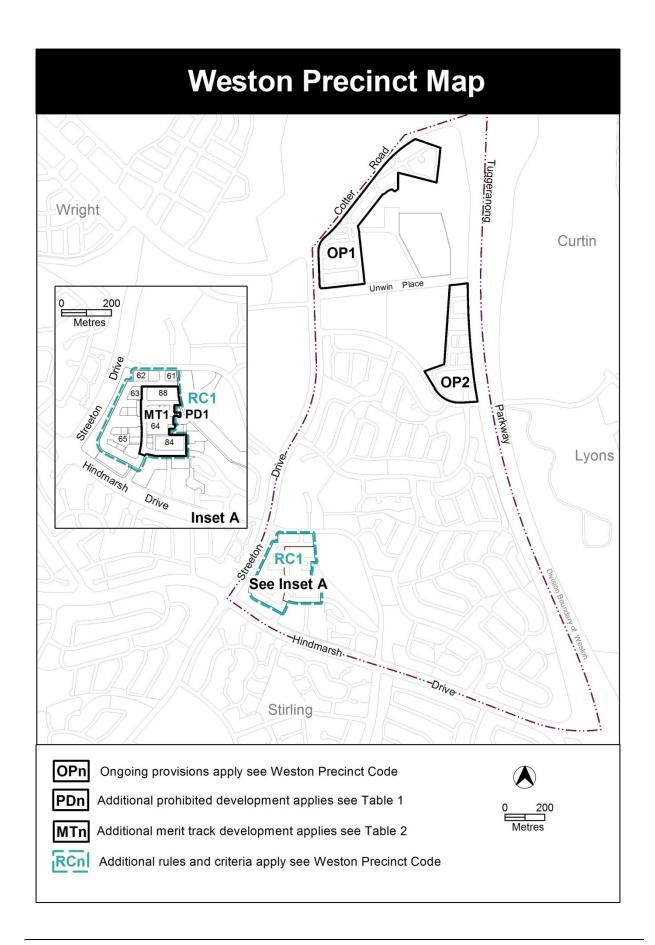


Weston Precinct Map and Code

includes
Weston Group Centre

This page is intentionally blank.



Assessment Tracks

The following tables identify the additional prohibited development and additional merit track development for blocks and parcels shown in the Weston Precinct Map (identified as PDn or MTn). Development that is exempt from requiring development approval, other prohibited development and the minimum assessment track applicable to each development proposal is set out in the relevant zone development table.

The following tables constitute part of the relevant zone development table.

Table 1 – Additional prohibited development

Additional prohibited development				
Suburb precinct map labe	Zone	9	Development	
PD1	CF7		retirement village	
	CFZ		supportive housing	

Table 2 - Additional merit track development

Table 2 / Additional mone track de vote pinett				
Additional merit track development that may be approved subject to assessment				
Suburb precinct map label	Zone	Development		
		industrial trades		
MT1	CZ1	municipal depot		
		store		

Weston Precinct Code

Contents

Introduction			4
Additional rule	s and	criteria	6
RC1 – Weston	Group	Centre	6
	Use . 1.1	Ground floor uses	6
Element 2:	Build	dings Active frontages	8
Other ongoing	provis	sions	9
OP1 - Weston r	resideı	ntial area	9
Figures			
Figure 1			7
Figure 2 Westo	on res	idential area	9
Figure 3 Westo	on resi	idential area 2	10

Introduction

Name

The name of this code is Weston Precinct Code.

Application

The code applies to the Division of Weston.

Purpose

This code provides additional planning, design and environmental controls for specific areas or blocks and may also contain references to provisions in other codes.

In conjunction with other relevant codes it will be used by the *Authority* to assess development applications and offer guidance to intending applicants in designing development proposals and preparing development applications.

Structure

This code contains additional rules and/or criteria for particular blocks or parcels identified as areas RCn on the precinct map, to be read in conjunction with the relevant development code. It may also contain sub-parts.

Each element has one or more rules and, unless the respective rule is mandatory, each rule has an associated criterion. Rules provide quantitative, or definitive, controls. By contrast, criteria are chiefly qualitative in nature.

In some instances rules are mandatory. Such rules are accompanied by the words "This is a mandatory requirement. There is no applicable criterion." Non-compliance with a mandatory rule will result in the refusal of the development application. Conversely, the words "There is no applicable rule" is found where a criterion only is applicable.

Code hierarchy

Under the *Planning and Development Act 2007*, where more than one type of code applies to a development, the order of precedence if there is inconsistency of provisions between codes is: precinct code, development code and general code.

If more than one precinct code applies to the site, the most recent precinct code takes precedence to the extent of any inconsistency.

Definitions

Defined terms, references to legislation and other documents are italicised.

Definitions of terms used in this code are listed in part 13 of the Territory Plan or, for terms applicable only to this code, associated with the respective rule.

Acronyms

ACTPLA Planning and Land Authority within the ACT Environment and

Sustainable Development Directorate

EPA ACT Environment Protection Authority

page 4

ESA ACT Emergency Services Agency

ESDD ACT Environment and Sustainable Development Directorate

NCA National Capital Authority

P&D Act Planning and Development Act 2007

TAMS ACT Territory and Municipal Services Directorate

Additional rules and criteria

This part applies to blocks and parcels identified in the Weston Precinct Map (RCn). It should be read in conjunction with the relevant zone development code and related codes.

RC1 – Weston Group Centre

This part applies to blocks and parcels identified in area RC1 shown on the Weston Precinct Map. RC1 includes the Weston Group Centre.

Element 1: Use

Rules	Criteria				
1.1 Ground floor uses					
R1	C1				
This rule applies to buildings in area a shown on figure 1.	Buildings fronting main pedestrian areas and routes incorporate uses on the ground floor that				
Only the following uses are permitted at ground floor level:	generate activity in the public space.				
a) business agency					
b) club					
c) community activity centre					
d) drink establishment					
e) financial establishment					
f) hotel					
g) indoor entertainment facility					
h) indoor recreation facility					
i) public agency					
j) restaurant					
k) SHOP					
1.2 Industrial trades, Municipal depot, Store					
R2					
This rule applies to the shaded area shown on figure 1.	This is a mandatory requirement. There is no applicable criterion.				
Development involving one or more of the following uses is only permitted in association with a structure <i>car park</i> :					
industrial trades					
b) municipal depot					
c) store					

Rules Criteria

1.3 Development on nominated car parking areas

R3

This rule applies to the shaded area shown on figure 1.

Development complies with all of the following:

- the existing number of car parking spaces is retained on the site and made available for public use at all times
- b) provides car parking that is generated by the development on site in accordance with in accordance with the *Parking and Vehicular Access General Code*, in addition to the spaces required by item a)

C3

Development meets all of the following:

- in accordance with the Parking and Vehicular Access General Code, there is enough car parking for the needs of the centre as a whole
- the development does not adversely affect the overall function of the centre in terms of economic, social, traffic and parking and urban design impacts.

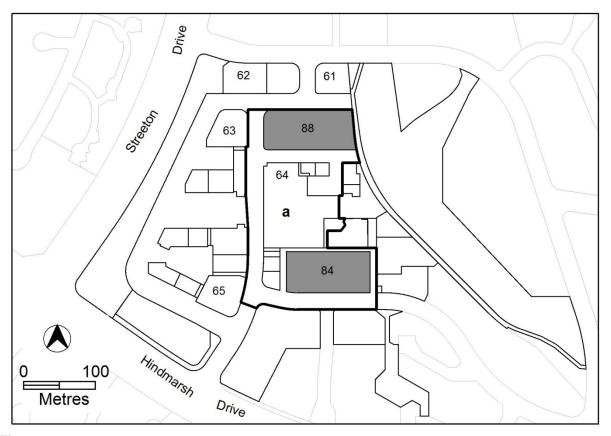


Figure 1

Element 2: Buildings

Rules	Criteria			
2.1 Active frontages				
R4 Buildings incorporate display windows and entrances with direct pedestrian access at ground floor level on frontages to main pedestrian areas and routes and public open spaces.	C4 Buildings achieve all of the following: a) direct access from main pedestrian areas b) avoid extensive lengths of blank walls unrelieved by doors, display windows or the like.			

Other ongoing provisions

This part applies to blocks and parcels identified as ongoing provisions (OPn) in the Weston Precinct Map. It should be read in conjunction with the relevant zone development code and related codes.

OP1 - Weston residential area

This part applies to blocks and parcels identified in area OP1 shown on the Weston Precinct Map.

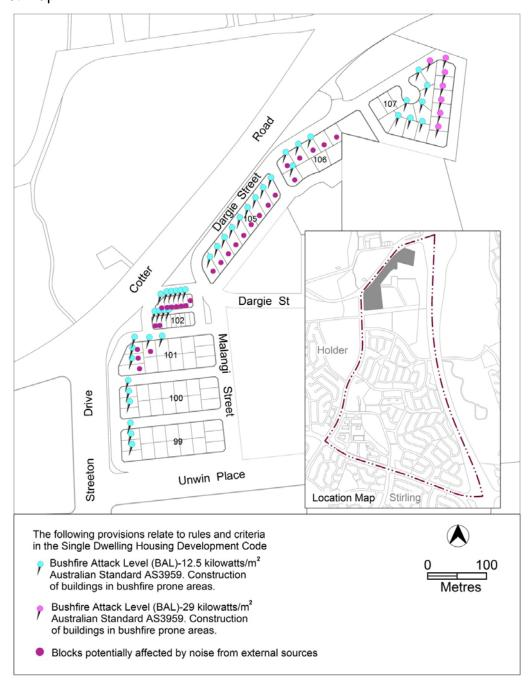


Figure 2 Weston residential area

OP2 - Weston residential area 2

This part applies to blocks and parcels identified in area OP2 shown on the Weston Precinct Map.

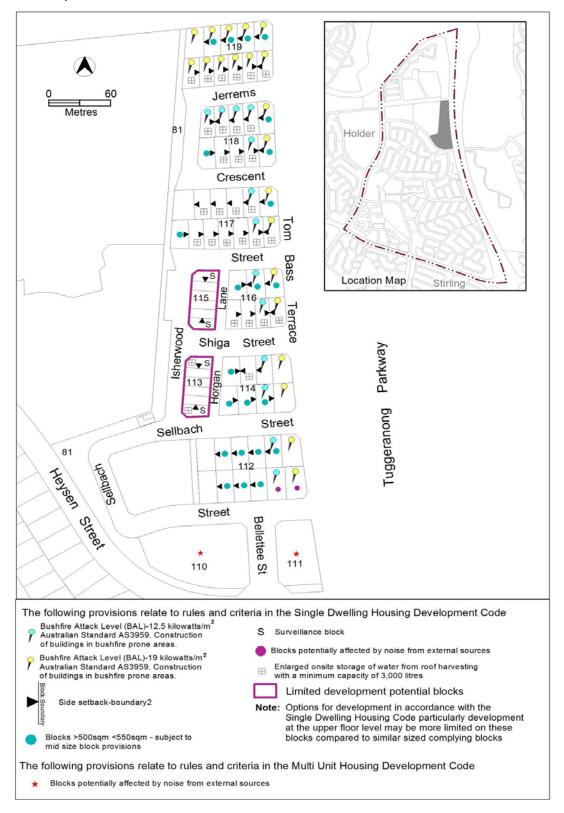


Figure 3 Weston residential area 2