Planning and Development (Technical Amendment—Kingston) Plan Variation 2017 (No 1)

Notifiable instrument NI2017—479

Technical Amendment No 2017-20

made under the

Planning and Development Act 2007, s 89 (Making technical amendments) and s 96 (Effect of approval of estate development plan)

1 Name of instrument

This instrument is the *Planning and Development (Technical Amendment—Kingston) Plan Variation 2017 (No 1).*

2 Technical amendment

I am satisfied under section 89 (1) (a) of the *Planning and Development Act 2007* (the *Act*) that the Kingston plan variation is a technical amendment to the Territory Plan.

3 Commencement

This instrument commences on the day after its notification day.

4 Meaning of Kingston plan variation

For this instrument:

Kingston plan variation means the Technical Amendment to the Territory Plan, Variation 2017-20, in the schedule.

Note: No consultation was required in relation to the Kingston plan variation under section 87 of the Act.

Fleur Flanery
Delegate of the planning and land authority
08 September 2017



Planning & Development Act 2007

Technical Amendment to the Territory Plan Variation 2017-20

Future urban area variation for Section 67
Kingston and associated new rules and criteria in
the Kingston Precinct Map and Code

September 2017

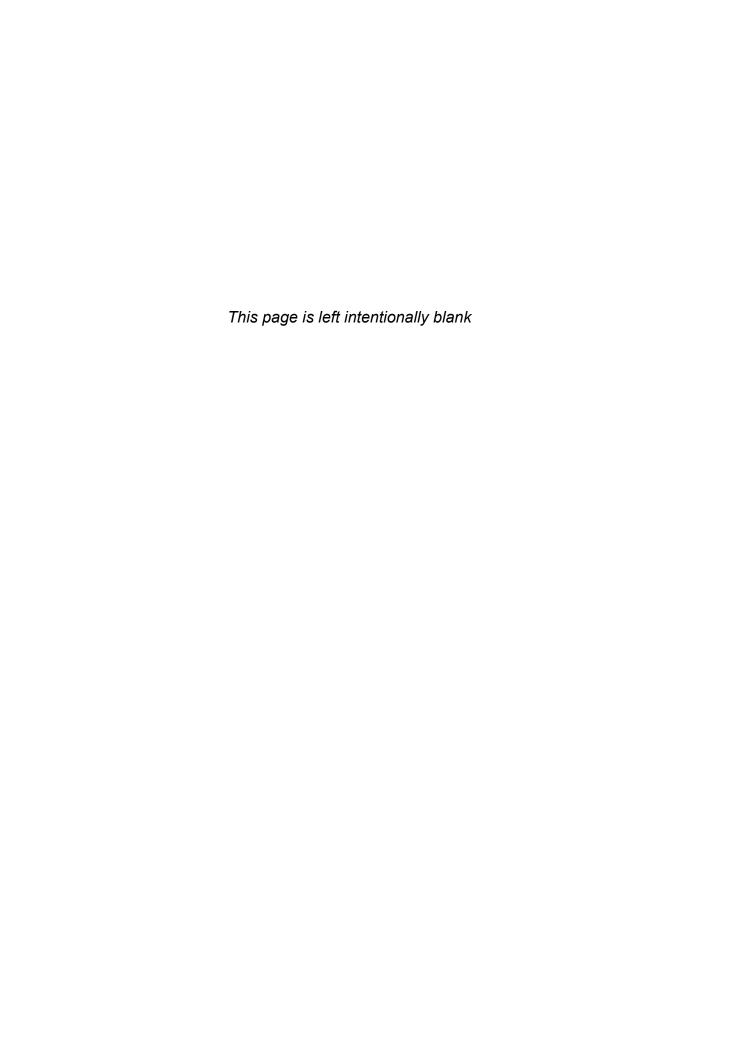


Table of Contents

1.	INTRODUCTION	3
1.1	Purpose	3
1.2	Public consultation	3
1.3	National Capital Authority	3
1.4	Process	3
1.5	Types of technical amendments under the Act	4
2.	EXPLANATION	5
2.1	Territory Plan Map	5
2.2	Kingston Precinct Map and Code	7
3.	TECHNICAL AMENDMENT	13
3.1	Territory Plan Map	13
3.2	Kingston Precinct Map and Code	14

This page is left intentionally blank

1. INTRODUCTION

1.1 Purpose

This technical amendment makes the following changes to the Territory Plan:

Territory Plan Map

• The Territory Plan map is varied to remove the Future Urban Overlay from section 67 in the Division of Kingston.

Kingston Precinct Map and Code

- Insert new rules and criteria for setbacks, building design, and pedestrian areas for section 67 (Honeysett View)
- Insert new Figure 8 Honeysett View
- Amend renumbered rule R63 (formerly R54) to include reference to new Figure 8

1.2 Public consultation

Under section 87 of the Planning and Development Act 2007 (the Act) this type of technical amendment is not subject to public consultation.

1.3 National Capital Authority

The National Capital Authority does not need to be advised of this technical amendment as per 1.2.

1.4 Process

This technical amendment has been prepared in accordance with section 87 and made in accordance with section 89 of the *Planning and Development Act 2007* (the Act).

1.5 Types of technical amendments under the Act

The following categories of technical amendments are provided under section 87 of the Act:

- (1) Each of the following territory plan variations is a **technical amendment** for which no consultation is needed before it is made under section 89:
 - (a) a variation (an error variation) that -
 - (i) would not adversely affect anyone's rights if approved; and
 - (ii) has as its only object the correction of a formal error in the plan;
 - (b) a variation to change the boundary of a zone or overlay under section 90A (Rezoning boundary changes);
 - (c) a variation, other than one to which subsection (2) (d) applies, in relation to an estate development plan under section 96 (Effect of approval of estate development plan);
 - (d) a variation required to bring the territory plan into line with the national capital plan;
 - (e) a variation to omit something that is obsolete or redundant in the territory plan.
- (2) Each of the following territory plan variations is a **technical amendment** for which only limited public consultation is needed under section 90:
 - (a) a variation (a **code variation**) that
 - (i) would only change a code; and
 - (ii) is consistent with the policy purpose and policy framework of the code; and
 - (iii) is not an error variation;
 - (b) a variation to change the boundary of a zone under section 90B (Rezoning development encroaching on adjoining territory land);
 - (c) a variation in relation to a future urban area under section 90C (Technical amendments future urban areas);
 - (d) a variation in relation to an estate development plan under section 96 (Effect of approval of estate development plan) if it incorporates an ongoing provision that was not included in the plan under section 94 (3) (g);
 - (e) a variation to clarify the language in the territory plan if it does not change the substance of the plan;
 - (f) a variation to relocate a provision within the territory plan if the substance of the provision is not changed.

TA2017-20 has been prepared in accordance with section 87 (1) (c).

2. EXPLANATION

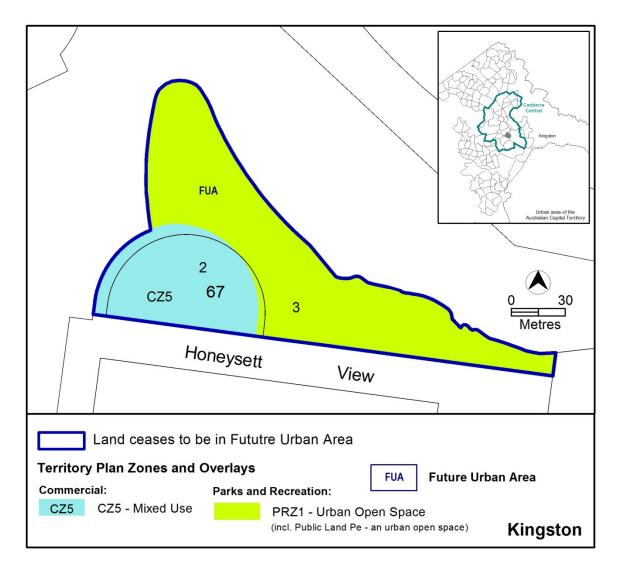
This part of the technical amendment document explains the changes to be made to the Territory Plan.

2.1 Territory Plan Map

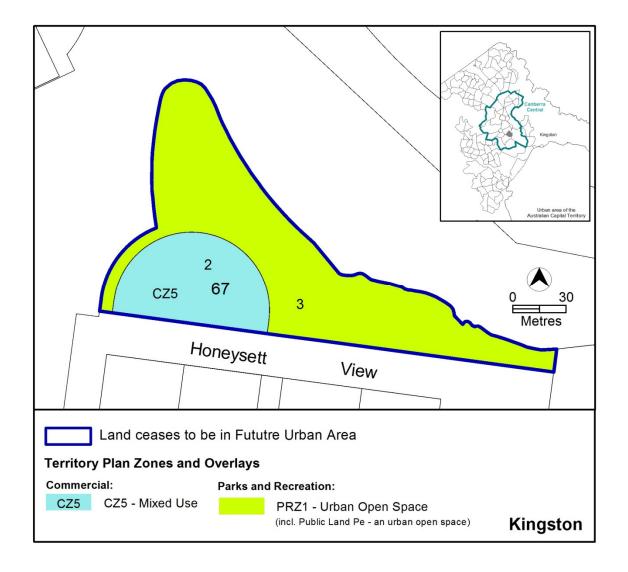
Variation to the Territory Plan

The Territory Plan map is varied to identify the zones that apply to land ceasing to be in a future urban area.

Existing Territory Plan Map



Proposed Territory Plan Map



2.2 Kingston Precinct Map and Code

Variation to the Kingston Precinct Map and Code

The Kingston Precinct Map and Code is varied to incorporate the following additional rules and criteria that were approved as part of the Estate Development Plan.

In RC4 – Kingston Foreshore:

Insert new Figure 8 after existing Figure 7.

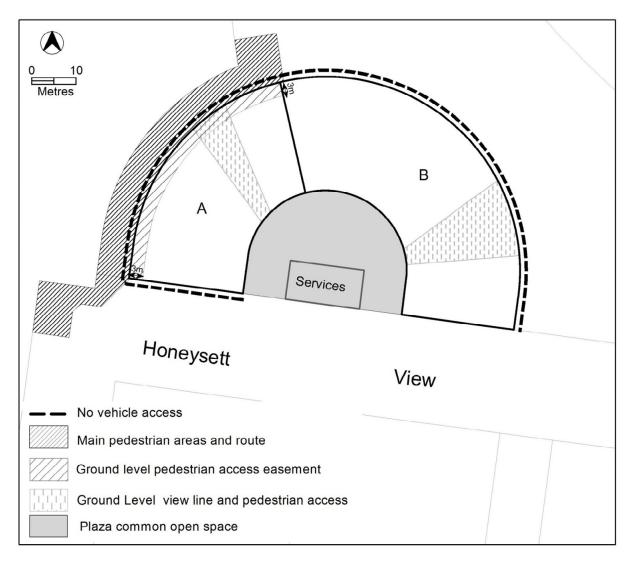


Figure 8 Honeysett View

Insert new rules and criteria under the new element heading **8.4 Setbacks – Honeysett View** and *Insert* new rules and criteria under the new element heading **8.5 Building Design – Honeysett View** (new R45 to R52/C52)

Rules	Criteria	
8.4 Setbacks – Honeysett View		
R45		
This rule applies to area A shown in figure 8.	This is a mandatory requirement. There is no	
The ground floor of the building (except colonnade supports) adjoining the harbour open space is setback minimum 3m; and	applicable criterion.	
3m wide pedestrian access easement to be provided for the length of area A adjoining the harbour open space in accordance with figure 8.		
R46		
This rule applies to area A shown in figure 8. Levels above ground floor have a minimum zero metre setback to the harbour open space	This is a mandatory requirement. There is no applicable criterion.	
8.5 Building Design – Honeysett View		
R47	C47	
This rule applies to area A shown in figure 8.	This criterion applies to area A in figure 8.	
Finished Floor Level (FFL) of the ground floor is RL558.5 Australian Height Datum	The finished floor level of the ground floor provides regular spaced and convenient access (including access for use by people with a disability) between the pedestrian access easement within the block and the public open space adjoining Kingston Harbour and is endorsed by TCCS and EPSDD.	

Rules	Criteria
R48	
This rule applies to area A shown in figure 8.	This is a mandatory requirement. There is no
For buildings fronting both Honeysett View and the main pedestrian area/route, frontages and building design comply with all of the following:	applicable criterion.
a) buildings incorporate clear display windows and/or shop fronts at the ground floor level	
b) buildings incorporate direct pedestrian access at grade for access and egress for persons with disabilities to each commercial tenancy	
 c) any small areas of walls without windows contain displays, showcases and/or public art, with a maximum of 30% blank frontage per tenancy. 	
d) courtyard walls are not permitted adjoining the main pedestrian route	
e) open structured car parks, loading docks, substations and service infrastructure are not located along the frontage	
Note: C36 in the Kingston Precinct Map and Code still applies.	

Rules	Criteria
R49	C49
This rule applies to area B shown in figure 8.	This criterion applies to area B in figure 8.
Courtyard walls adjoining the public open space achieve all of the following:	Courtyard walls are to be designed to preserve residential privacy while
a) Solid boundary elements are to be limited to a maximum 1m high from	maintaining a relationship with the public domain.
the finish floor level of the ground floor;	b) The courtyard walls are designed to enhance the ability of the ground floor to
b) Elements above 1m high are to be	be adapted to commercial use.
transparent;	c) Each dwelling is to have pedestrian access to the public open space
 c) Maximum wall height is 1.6m from the finished floor level of the ground floor; 	d) Location of entrances to the open space
d) Location of the courtyard wall entrances to align with the dwelling/commercial entrance;	minimise the number of connecting ramps/stairs required and maximise the area of soft landscaping between the shared path in the open space and the
e) Entrances to the courtyard walls are to	block boundary.
be paired to allow one public open space ramp/stairs to service two courtyards; and	e) Courtyard walls are constructed from high quality materials consistent with the character of the building
f) Materials of the courtyard wall match the building	Note: this Criterion replaces C42 in the Residential Zones – Multi Housing Development Code
Note: this Rule replaces R42 in the Residential Zones – Multi Housing Development Code	·

Rules	Criteria
R50	C50
This rule applies to area B shown in figure 8	This criterion applies to area B in figure 8
Each dwelling provided on the ground floor adjoining the public open space will have direct pedestrian access to the public open space	Frequent and convenient access is provided between the commercial and residential uses to the adjoining public open space.
Where commercial uses are provided on the ground floor, pedestrian access is provided between the building and the public open space every 15m.	
R51	C51
This rule applies to figure 8.	This criterion applies to figure 8
Buildings on the ground floor level are not permitted within the "Ground level view line and	Buildings on the ground floor level enable all of the following:
pedestrian access" area as shown in figure 8, to enable pedestrian access and a visual connection from the site through to the urban open space along Jerrabomberra Creek and Kingston Harbour.	Safe and convenient public pedestrian access to buildings on the site and the urban open space
	b) Generous path width to support pedestrian comfort, safety and amenity and views of the urban open space and Jerrabomberra Creek
	c) Integration with the pedestrian routes and design of the urban open space
R52	C52
This rule applies to figure 8.	This criterion applies to figure 8
Buildings are not permitted within the "Plaza Common Open Space" area as shown in figure 8, to enable a shared plaza for entry to the site and connection to the "Ground level view line and pedestrian access" through to the urban open space along Jerrabomberra Creek and Kingston Harbour.	The "Plaza Common Open Space" achieves all of the following:
	A shared plaza with safe and convenient public pedestrian access to buildings on the site and Honeysett View
	b) Reasonable vehicular access to the site in a shared space environment
Smaller built elements relating to site servicing infrastructure are permitted within the area marked "services" as long as the services	Adequate siting and screening of smaller built elements relating to site servicing infrastructure to minimise visual impact
themselves are adequately screened from public view.	d) Integration with the adjacent pedestrian routes and design of Honeysett View

Insert a new Item 9.5 and corresponding new rule R62

Rules	Criteria	
9.5 Honeysett View – pedestrian areas		
R62		
Main pedestrian areas and routes are defined in figure 8	This is a mandatory requirement. There is no applicable criterion.	

Substitute renumbered R63 (formerly R54) with

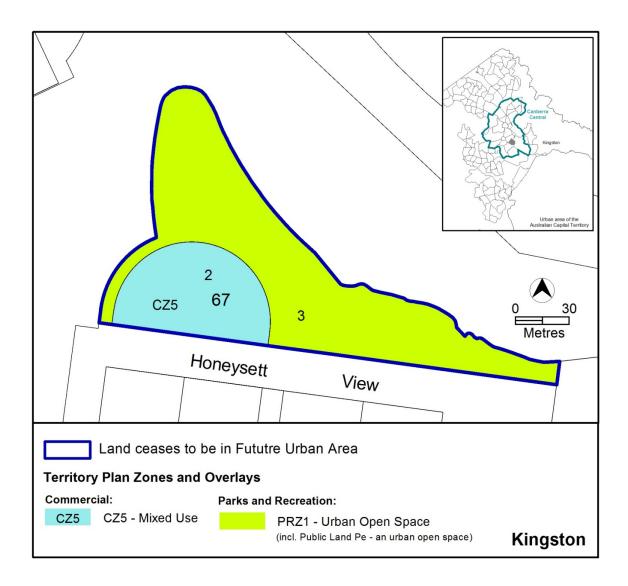
R63	
This rule applies to figure 5 and figure 8. No vehicle access is permitted in areas shown in figure 5 and figure 8.	This is a mandatory requirement. There is no applicable criterion.

3. TECHNICAL AMENDMENT

This section of the technical amendment document provides the actual instructions for implementing the changes to the Territory Plan.

3.1 Territory Plan Map

The Territory Plan map is varied as indicated below to identify the zones that apply to the land ceasing to be in a future urban area.



3.2 Kingston Precinct Map and Code

Substitute the existing RC4 – Kingston Foreshore and existing RC5 – Canberra Avenue Corridor Site with ${\bf Appendix}\;{\bf A}$

RC4 – Kingston Foreshore

This part applies to the Kingston Foreshore shown as RC4 on the Kingston precinct map.

Element 7: Use

Rules	Criteria	
7.1 Shop		
	C33	
There is no applicable rule.	SHOP development achieves one or more of the following:	
	a convenience service limited to the local workforce andresidents	
	b) related to the sale of entertainment and leisure goods such as specialty items or arts, crafts and souvenirs	
R34		
The maximum <i>gross floor area</i> of <i>SHOP</i> selling food is 250m ² .	This is a mandatory requirement. There is no applicable criterion.	
7.2 Major utility installation		
R35		
Only a MAJOR UTILITY INSTALLATION that is essential to the operation of the electricity supply network, the augmentation of the local water and sewerage system or the management of the stormwater system may be approved. An application for a MAJOR UTILITY INSTALLATION is accompanied by written endorsement of a relevant service provider.	This is a mandatory requirement. There is no applicable criterion.	

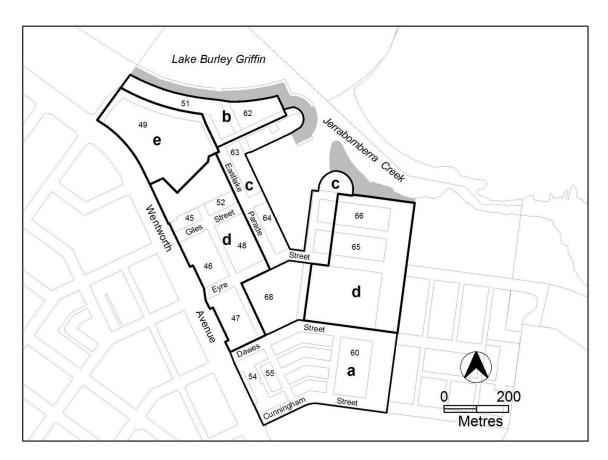


Figure 4 Kingston Foreshore

Rules	Criteria
7.3 Residential use and office	
	C36
There is no applicable rule.	This rule applies to the area c shown in figure 4.
	Buildings at the ground floor level achieve all of the following:
	a) avoid office and RESIDENTIAL USE in areas fronting main pedestrian areas and routes
	b) adaptable for commercial use
7.4 Office	
R37	
This rule applies to the areas b , c and e shown in figure 4.	This is a mandatory requirement. There is no applicable criterion.
The maximum gross <i>floor area</i> of <i>office</i> complies with all of the following	
a) 500m² per tenancy	
b) 2000m² per lease	

Rules	Criteria
R38	
This rule applies to the area d shown in figure 4.	This is a mandatory requirement. There is no
The maximum gross floor area of office per lease is 2000m ²	applicable criterion.
7.5 Parberry Street/ The Causeway	
	C39
There is no applicable rule.	This criterion applies to figure 5:
	The ground floor level of all buildings fronting The Causeway are designed to be adaptable for commercial use.

Element 8: Buildings

Rules	Criteria
8.1 Number of storeys	
R40	C40
Unless otherwise stated in this precinct code, the maximum number of <i>storeys</i> is 4 with a	The number of <i>storeys</i> achieve all of the following:
parapet level at the third storey level.	 a limited number of buildings may exceed 4 storeys provided they comply with all of the following:
	 they achieve urban design objectives such as adding visual interest to the built form, appropriately framing major public spaces, marking important corners or transition points, or screening unsightly elements from the public domain
	ii) they do not significantly impact on the landscape of the area
	iii) their ground floor level is not greater than RL 560m
	iv) they do not detract or compromise views and vistas to the Power House
	v) the footprint of the higher building elements is no greater than a 15m x 20m rectangle
	b) to retain significant visual links between the Power House building and East Basin, the roofline of development in area b is punctuated to frame and emphasise the views of the Power Housebuilding
	 the overall maximum height of building does not exceed the lesser of RL578mor 20m
R41	
This rule applies to area A shown in figure 5. A maximum of 2 storeys is permitted to Parberry Street.	This is a mandatory requirement. There is no applicable criterion.
The two storey height limit applies for the first 3m of all built form along the frontage with Parberry Street.	

Rules	Criteria
R42	C42
This rule applies to area B shown in figure 5. The maximum number of storeys is 4.	The number of <i>storeys</i> achieve all of the following:
	a limited number of buildings may exceed 4 storeys provided they comply with all of the following:
	i. they achieve urban design objectives such as adding visual interest to the built form, appropriately framing major public spaces, marking important corners or transition points, or screening unsightly elements from the public domain
	ii. they do not significantly impact on the landscape of the area
	iii. they do not detract or compromise views and vistas to the Power House
	iv. the footprint of the higher building elements is no greater than a 15m x 20m rectangle
	b) to retain significant visual links between the Power House building and East Basin, the roofline of development in area b is punctuated to frame and emphasise the views of the Power Housebuilding
	c) the overall maximum height of building does not exceed the lesser of RL578mor 20m
8.2 Built Form	
R43	
This rule applies to figure 5. Built form fronting The Causeway is broken into a minimum of 3 buildings.	This is a mandatory requirement. There is no applicable criterion.
The separation between buildings is a minimum of 10m.	
Separation may need to be increased to allow for solar access to all north facing dwellings at all levels in order to meet the requirements of the Multi Unit Housing Development Code.	

Rules	Criteria	
8.3 Roof forms, materials and finishes		
	C44	
There is no applicable rule.	Building roof forms, materials and finishes achieve all of the following	
	a) colour scheme is light in tone although some highlighting with darker colours may be acceptable where these do not present the dominant colour scheme when viewed from or across Lake Burley Griffin	
	b) high quality, durable and low maintenance materials are used on buildings and structures near the edge of Lake Burley Griffin	
	c) avoid the use of highly reflective materials on buildings fronting the edge of Lake Burley Griffin	

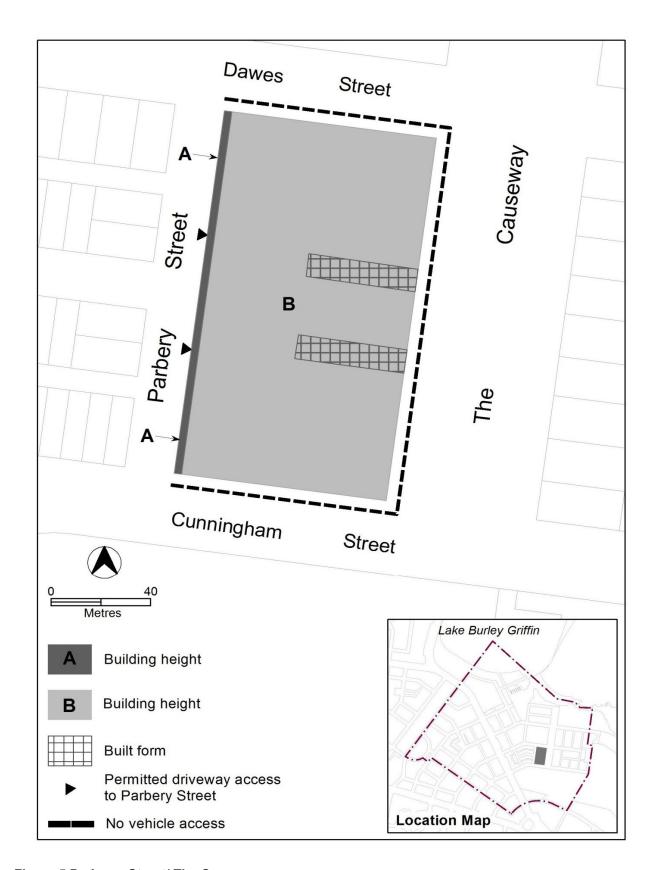


Figure 5 Parberry Street/ The Causeway

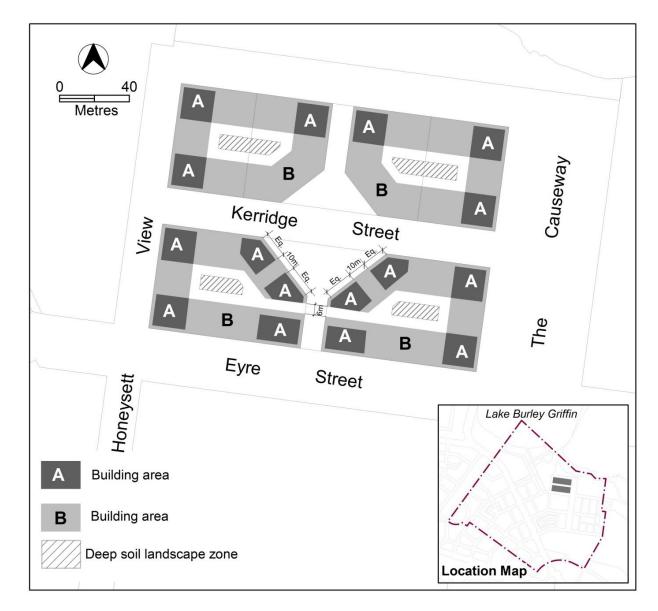


Figure 6 Kerridge Street

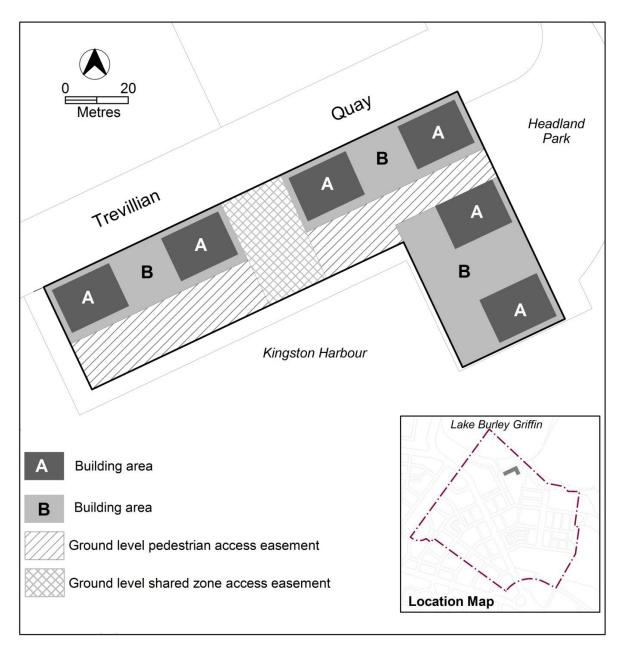


Figure 7 Trevillian Quay - South

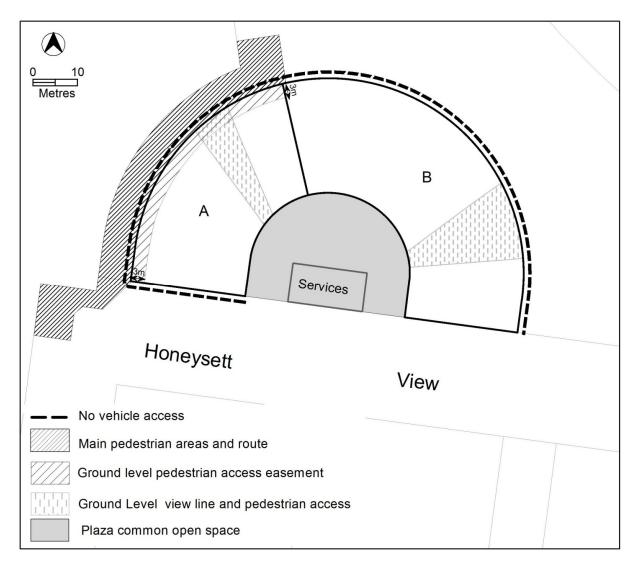


Figure 8 Honeysett View

Rules	Criteria
8.4 Setbacks – Honeysett View	
R45	
This rule applies to area A shown in figure 8.	This is a mandatory requirement. There is no
The ground floor of the building (except colonnade supports) adjoining the harbour open space is setback minimum 3m; and	applicable criterion.
3m wide pedestrian access easement to be provided for the length of area A adjoining the harbour open space in accordance with figure 8.	
R46	
This rule applies to area A shown in figure 8.	This is a mandatory requirement. There is no applicable criterion.
Levels above ground floor have a minimum zero metre setback to the harbour open space	
8.5 Building Design – Honeysett View	
R47	C47
This rule applies to area A shown in figure 8.	This criterion applies to area A in figure 8.
Finished Floor Level (FFL) of the ground floor is RL558.5 Australian Height Datum	The finished floor level of the ground floor provides regular spaced and convenient access (including access for use by people with a disability) between the pedestrian access easement within the block and the public open space adjoining Kingston Harbour and is endorsed by TCCS and LDA.

Rules	S	Criteria
R48		
This r	ule applies to area A shown in figure 8.	This is a mandatory requirement. There is no
the m	uildings fronting both Honeysett View and ain pedestrian area/route, frontages and ng design comply with all of the following:	applicable criterion.
a)	buildings incorporate clear display windows and/or shop fronts at the ground floor level	
b)	buildings incorporate direct pedestrian access at grade for access and egress for persons with disabilities to each commercial tenancy	
c)	any small areas of walls without windows contain displays, showcases and/or public art, with a maximum of 30% blank frontage per tenancy.	
d)	courtyard walls are not permitted adjoining the main pedestrian route	
e)	open structured car parks, loading docks, substations and service infrastructure are not located along the frontage	
Note: (C36 in the Kingston Precinct Map and Code still s.	

Rules	S	Criter	ia
R49		C49	
This r	ule applies to area B shown in figure 8.	This cr	iterion applies to area B in figure 8.
	yard walls adjoining the public open achieve all of the following:	a)	Courtyard walls are to be designed to preserve residential privacy while
a)	limited to a maximum 1m high from		maintaining a relationship with the public domain.
	the finish floor level of the ground floor;	b)	The courtyard walls are designed to enhance the ability of the ground floor to be adapted to commercial use.
b)	Elements above 1m high are to be transparent;	c)	Each dwelling is to have pedestrian access to the public open space
c)	Maximum wall height is 1.6m from the finished floor level of the ground floor;	d)	Location of entrances to the open space
d)	Location of the courtyard wall entrances to align with the dwelling/commercial entrance;		minimise the number of connecting ramps/stairs required and maximise the area of soft landscaping between the shared path in the open space and the
e)	Entrances to the courtyard walls are to be paired to allow one public open	-)	block boundary.
	space ramp/stairs to service two courtyards; and	e)	Courtyard walls are constructed from high quality materials consistent with the character of the building
f)	Materials of the courtyard wall match the building		nis Criterion replaces C42 in the Residential - Multi Housing Development Code
	this Rule replaces R42 in the Residential Zones Housing Development Code		ğ .
R50		C50	
This r	ule applies to area B shown in figure 8	This cr	iterion applies to area B in figure 8
adjoin	dwelling provided on the ground floor ing the public open space will have direct strian access to the public open space	betwee	ent and convenient access is provided en the commercial and residential uses to joining public open space.
groun	e commercial uses are provided on the difloor pedestrian access is provided een the building and the public open space 15m.		

Rules	Criteria
R51	C51
This rule applies to figure 8.	This criterion applies to figure 8
Buildings on the ground floor level are not permitted within the "Ground level view line and pedestrian access" area as shown in figure 8, to enable pedestrian access and a visual connection from the site through to the urban open space along Jerrabomberra Creek and	Buildings on the ground floor level enable all of the following:
	Safe and convenient public pedestrian access to buildings on the site and the urban open space
Kingston Harbour.	b) Generous path width to support pedestrian comfort, safety and amenity and views of the urban open space and Jerrabomberra Creek
	c) Integration with the pedestrian routes and design of the urban open space
R52	C52
This rule applies to figure 8.	This criterion applies to figure 8
Buildings are not permitted within the "Plaza Common Open Space" area as shown in figure 8, to enable a shared plaza for entry to the site and connection to the "Ground level view line and pedestrian access" through to the urban	The "Plaza Common Open Space" achieves all of the following:
	A shared plaza with safe and convenient public pedestrian access to buildings on the site and Honeysett View
open space along Jerrabomberra Creek and Kingston Harbour.	b) Reasonable vehicular access to the site in a shared space environment
Smaller built elements relating to site servicing infrastructure are permitted within the area marked "services" as long as the services	c) Adequate siting and screening of smaller built elements relating to site servicing infrastructure to minimise visual impact
themselves are adequately screened from public view.	d) Integration with the adjacent pedestrian routes and design of Honeysett View

Rules	Criteria
8.6 Kerridge Street	
R53	
This rule applies to each area A shown in figure 6.	This is a mandatory requirement. There is no criterion.
The maximum number of <i>storey</i> s is 6.	
The maximum <i>height of building</i> is the lesser of RL578 and 20m.	
The maximum floor area for storey 5 is 300m².	
The maximum floor area for storey 6 is 300m².	
The maximum external horizontal dimension for any part of the building over 4 <i>storeys</i> is 20m.	
The minimum <i>front boundary</i> setback for that part of the building with more than 4 <i>storeys</i> is 2m.	
Rule 18 does not apply.	
R54	C54
This rule applies to each area B shown in figure 6.	4 storey building elements achieve all of the following:
The maximum number of <i>storeys</i> is 4. The maximum external horizontal depth is 18m	e) alignment to the block perimeter a) high levels of natural daylight, ventilation
(including enclosed building area and	and solar access to dwellings
articulation elements but excluding awnings over footpaths and basements).	b) central courtyards sized to meet the reasonable needs of residents.
8.7 Trevillian Quay	
R55	
This rule applies to each area A shown in figure 7.	This is a mandatory requirement. There is no criterion.
The maximum dimensions for each area A are 20m x 15m.	
The maximum number of storeys is 6.	
The maximum <i>height of building</i> is the lesser of RL578 and 20m	
The minimum setback from Trevillian Quay and Headland Park for that part of the building with more than 4 <i>storeys</i> is 2m.	
Rule 18 does not apply.	
R56	
This ruleapplies to each area B shown in figure 7.	This is a mandatory requirement. There is no criterion.
The maximum number of storeys is 4.	

Element 9: Site

Rules	Criteria	
9.1 Outdoor lighting		
There is no applicable rule.	C57 Outdoor lighting in the area should generally use full-cut off light fittings and up-lighting of buildings and structures should be carefully designed to keep night time overspill lighting to a minimum.	
There is no applicable rule.	The overall lighting impact should not compete in prominence with the lighting of the National Triangle. The area should be lit predominantly with high pressure sodium light sources for streets and mercury vapour for pedestrian routes. Lake frontages external lighting should use metal halide sources. There should be no flashing or laser beam lighting on or around buildings fronting Lake Burley Griffin.	
9.2 Kerridge Street - deep soil landscape zone	es	
R59 This rule applies to the hatched areas identified as deep soil landscape zones in figure 6. The location of deep soil landscape zones are indicatively shown in figure 6. Deep soil landscape zones represent a minimum of 10% of the total site area.	C59 Provision is made for sufficient soil to allow planting and growth of healthy canopy trees in the central courtyards.	
9.3 Trevillian Quay - shared zone		
R60 Ground level shared zone access easements are provided in accordance with figure 7.	C60 Shared zones achieve all of the following: a) safe and convenient public pedestrian access to buildings on the site and the foreshore b) reasonable vehicular access to the foreshore.	

Rules	Criteria
9.4 Trevillian Quay - pedestrian areas	
R61	C61
Ground level pedestrian access easements are provided in accordance with figure 7.	Pedestrian access easements achieve all of the following:
	 a) safe and convenient public pedestrian access to buildings on the site and the foreshore b) provision for small scale ancillary buildings and structures associated with harbour operations.
9.5 Honeysett View – pedestrian areas	
R62 Main pedestrian areas and routes are defined in figure 8.	This is a mandatory requirement. There is no applicable criterion.
9.6 Vehicular access	
R63 This rule applies to figure 5 and figure 8. No vehicle access is permitted in areas shown in figure 5 and figure 8.	This is a mandatory requirement. There is no applicable criterion.
R64	
This rule applies to figure 5.	This is a mandatory requirement. There is no
Driveways are permitted to Parberry Street in locations shown in figure 5.	applicable criterion.
9.7 Site contamination – Section 49	
R65	C65
Applications for any permitted uses (including hotel and child care centre) proposed on a site are to be accompanied by a report from an Environment Protection Authority (EPA) approved auditor, with written endorsement from the EPA, advising that the site has been assessed for suitability from a contamination perspective.	Applications without written auditor and EPA endorsement will be referred to the EPA.

RC5 – Canberra Avenue Corridor Site

This part applies to blocks and parcels within area RC5 shown on the Kingston precinct map.

RC5 includes the Canberra Avenue corridor site.

Element 10: Use

Rules	Criteria
10.1 Restaurant and shop	
R66	
One or more of the following uses are permitted where it is ancillary to other uses:	This is a mandatory requirement. There is no applicable criterion.
a) restaurant	
b) SHOP	

Element 11: Buildings

Rules	Criteria	
11.1 Number of storeys		
R67	C67	
The maximum number of <i>storey</i> is 4.	The number of <i>storeys</i> comply with all of the following:	
	are compatible with existing, or future desired character of, adjacent development	
	b) are appropriate to the scale and function of the use	
	c) minimise detrimental impacts, including overshadowing and excessive scale	
	d) are no higher than the established tree canopy along main avenues with primarily landscaped frontage	
11.2 Materials and finishes		
R68	C68	
Building colours are off-white to light buff/grey.	Building colours achieve all of the following:	
	Relate to clearly defined elements of the building	
	b) are predominantly earthy toned	
	c) minor elements in the building facade may be accented	
	d) subsidiary to the main off-white to light buff/grey materials	