Nature Conservation (Closed Reserves— Total Fire Ban) Declaration 2020 (No 1)*

Notifiable instrument NI2020-1

made under the

Nature Conservation Act 2014, s 259 (Conservator may close reserve)

1 Name of instrument

This instrument is the *Nature Conservation (Closed Reserves—Total Fire Ban) Declaration 2020 (No 1).*

2 Commencement

This instrument commences on 28 December 2019.

Note Section 259 (5) of the *Nature Conservation Act 2014* provides that a closed reserve declaration may commence on a day or at a time earlier than its notification date.

3 Declaration

I declare public access to the reserves specified in column 2 of schedule 1 is prohibited.

4 Expiry

This instrument expires on 29 December 2019.

Brian Levine Delegate of the Conservator of Flora and Fauna

27 December 2019

^{*}Name amended under Legislation Act, s 60

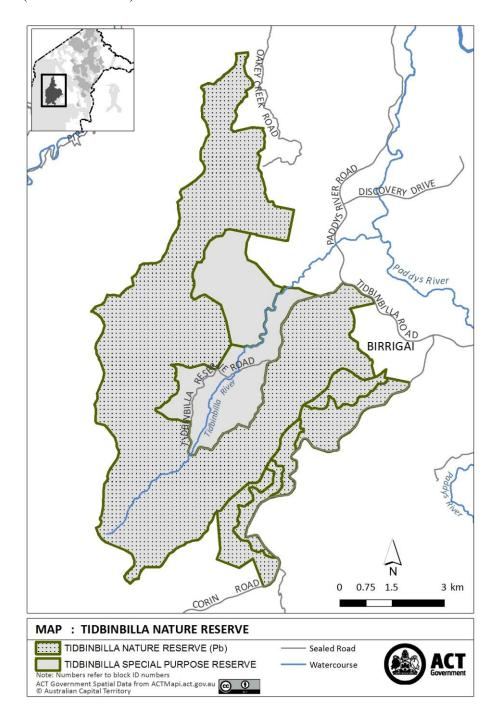
Schedule 1 Closed reserves

(see s 3)

column1	column 2
item	reserve
1	The area identified in schedule 2 known
	as Tidbinbilla Nature Reserve
2	The area identified in schedule 3 known
	as Lower Molonglo River Corridor
3	The area identified in schedule 4 known
	as Molonglo Gorge Nature Reserve
4	The area identified in schedule 5 known
	as Mulligans Flat Woodland Sanctuary
5	The area identified in schedule 6 known
	as Namadgi National Park
6	The area identified in schedule 7 known
	as Lower Cotter Catchment
7	The area identified in schedule 8 known
	as Bullen Range Nature Reserve, west of
	the Murrumbidgee River
8	The area identified in schedule 9 known
	as Stony Creek Nature Reserve, west of
	the Murrumbidgee River
9	The area identified in schedule 10
	known as Sherwood Forest Special
	Purpose Reserve

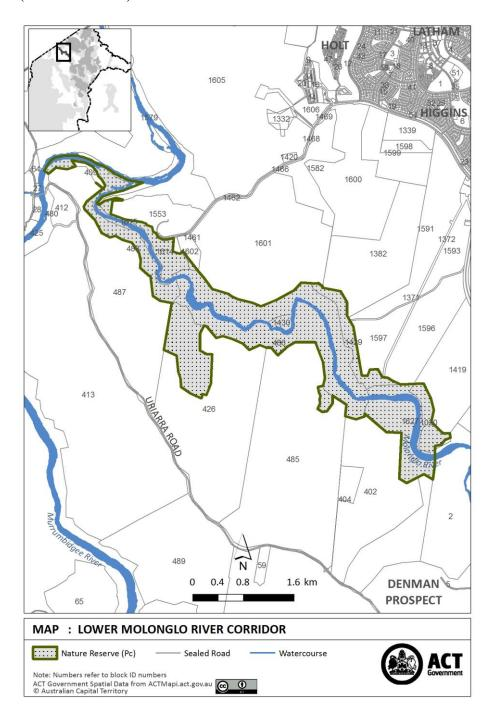
Schedule 2 Tidbinbilla Nature Reserve

(see sch 1 item 1)



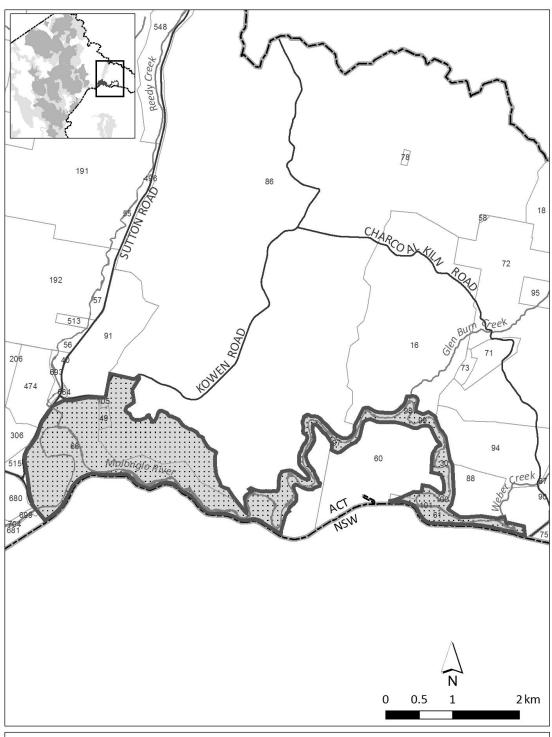
Schedule 3 Lower Molonglo River Corridor

(see sch 1 item 2)



Schedule 4 Molonglo Gorge Nature Reserve

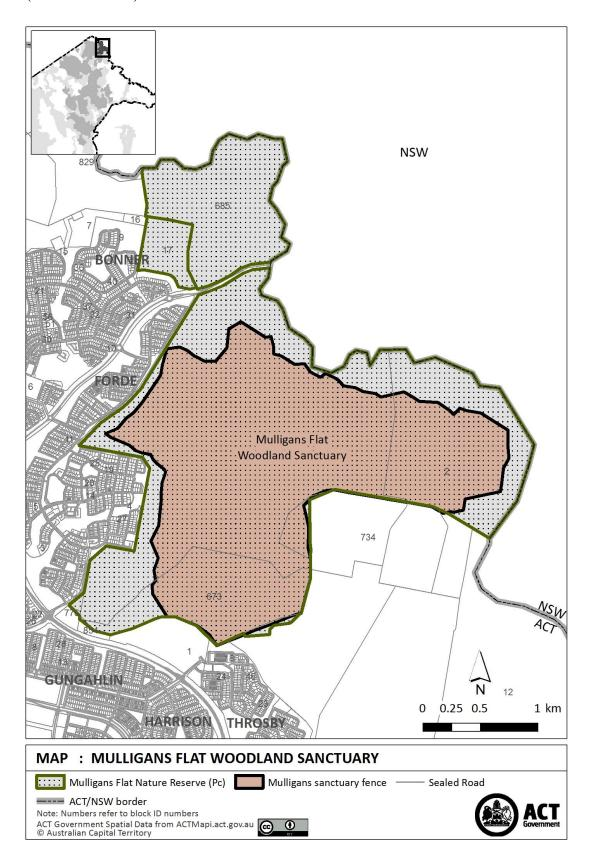
(see sch 1 item 3)





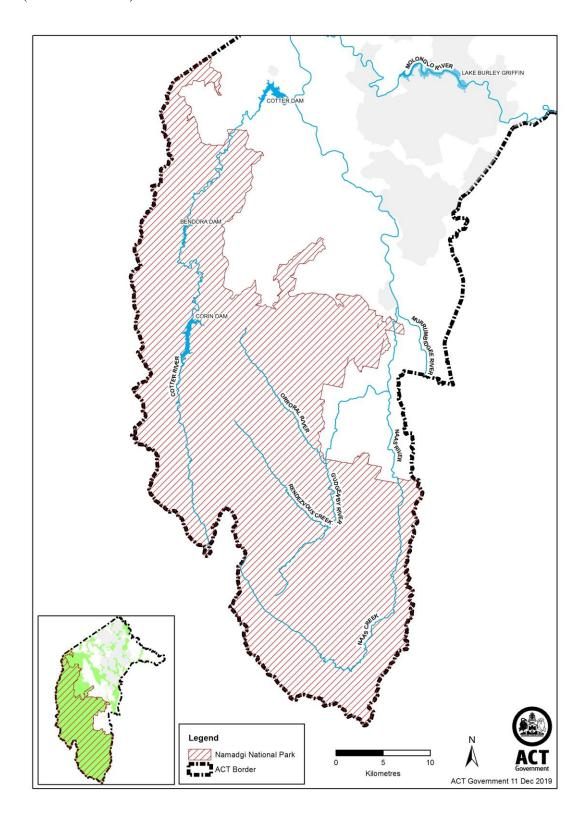
Schedule 5 Mulligans Flat Woodland Sanctuary

(see sch 1 item 4)



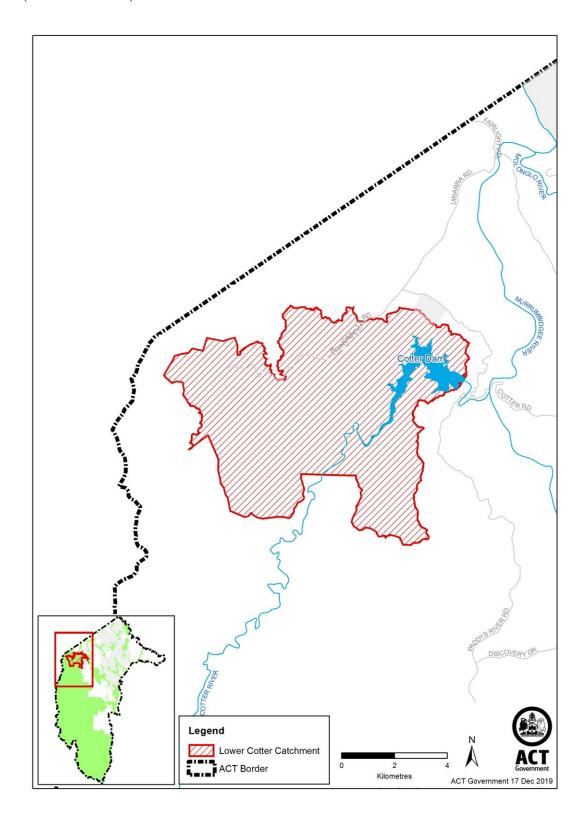
Schedule 6 Namadgi National Park

(see sch 1 item 5)



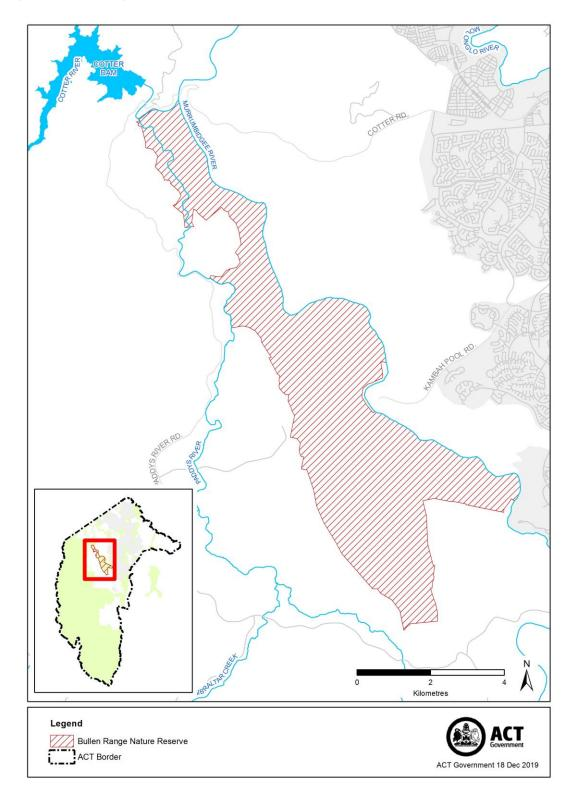
Schedule 7 Lower Cotter Catchment

(see sch 1 item 6)



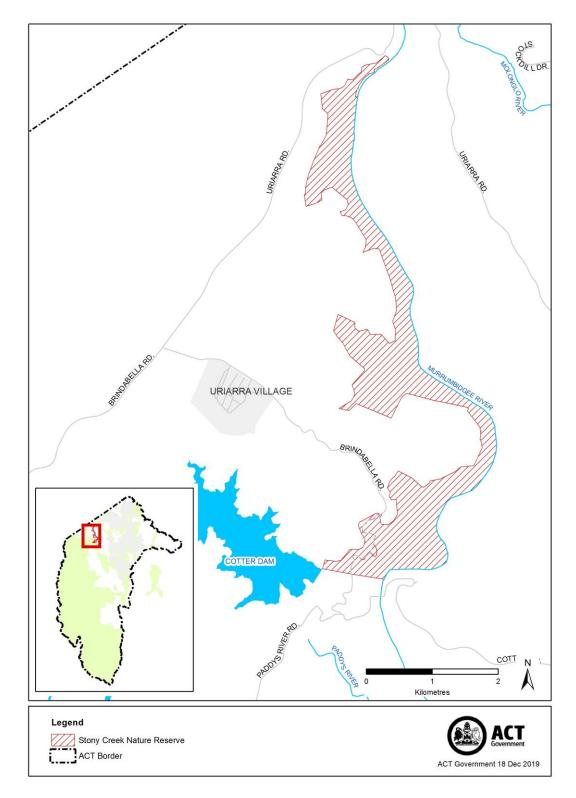
Schedule 8 Bullen Range Nature Reserve, west of the Murrumbidgee River

(see sch 1 item 7)



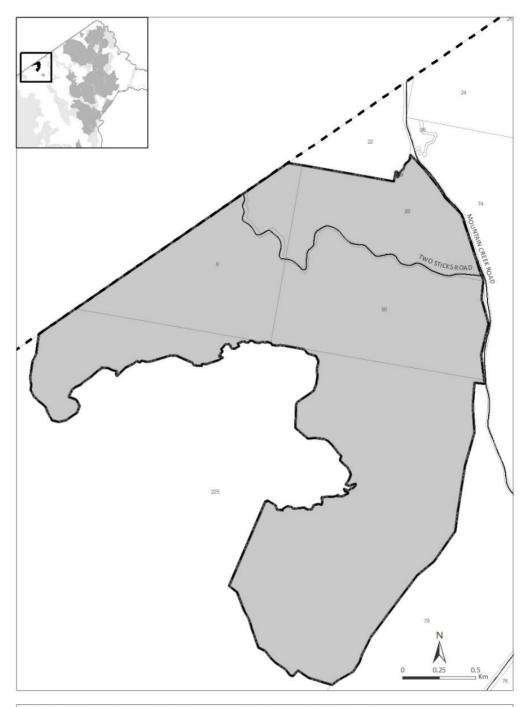
Schedule 9 Stony Creek Nature Reserve, west of the Murrumbidgee River

(see sch 1 item 8)



Schedule 10 **Sherwood Forest Special Purpose Reserve**

(see sch 1 item 9)



MAP 12: SPECIAL PURPOSE RESERVE LOCATION SHERWOOD FOREST, COREE

Special Purpose Reserve (Pd) - - ACT Border

Note: Numbers refer to block ID numbers Interactive maps are available at www.actmapi.act.gov.au (reference number 382)