## Nature Conservation (Closed Reserves) Declaration 2020 (No 1)

#### Notifiable instrument NI2020-6

made under the

Nature Conservation Act 2014, s 259 (Conservator may close reserve)

### 1 Name of instrument

This instrument is the *Nature Conservation (Closed Reserves) Declaration* 2020 (No 1).

#### 2 Commencement

This instrument commences on 2 January 2020.

*Note* Section 259 (5) of the *Nature Conservation Act 2014* provides that a closed reserve declaration may commence on a day or at a time earlier than its notification date.

#### 3 Declaration

I declare public access to the reserves specified in column 2 of schedule 1 is prohibited.

### 4 Expiry

This instrument expires at 11:59pm on 4 January 2020.

Stuart Jeffress Delegate of the Conservator of Flora and Fauna

1 January 2020

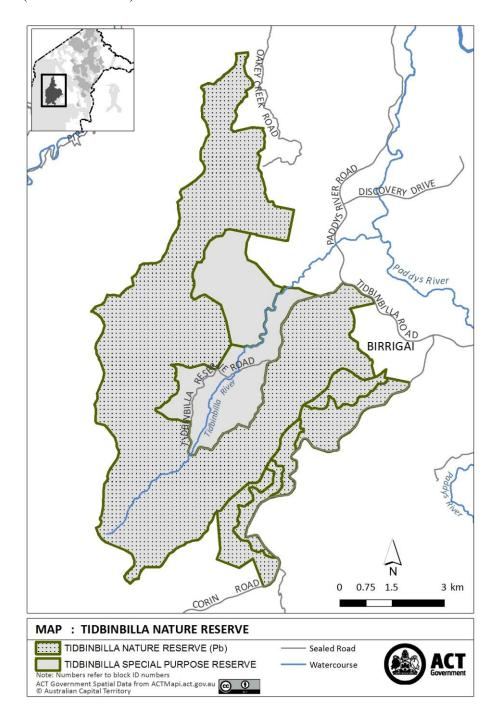
## Schedule 1 Closed reserves

(see s 3)

column1	column 2
item	reserve
1	The area identified in schedule 2 known
	as Tidbinbilla Nature Reserve
2	The area identified in schedule 3 known
	as Lower Molonglo River Corridor
3	The area identified in schedule 4 known
	as Molonglo Gorge Nature Reserve
4	The area identified in schedule 5 known
	as Mulligans Flat Woodland Sanctuary
5	The area identified in schedule 6 known
	as Namadgi National Park
6	The area identified in schedule 7 known
	as Lower Cotter Catchment
7	The area identified in schedule 8 known
	as Bullen Range Nature Reserve, west of
	the Murrumbidgee River
8	The area identified in schedule 9 known
	as Stony Creek Nature Reserve, west of
	the Murrumbidgee River
9	The area identified in schedule 10
	known as Sherwood Forest Special
	Purpose Reserve
10	The area identified in Schedule 11
	known as Goorooyarroo Nature Reserve

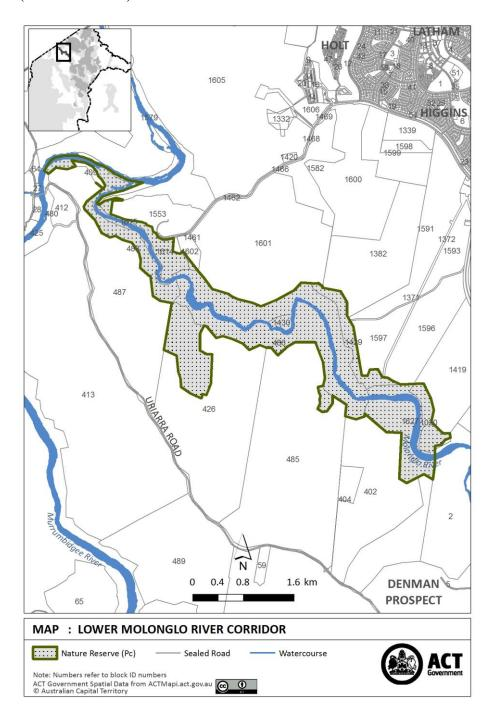
### Schedule 2 Tidbinbilla Nature Reserve

(see sch 1 item 1)



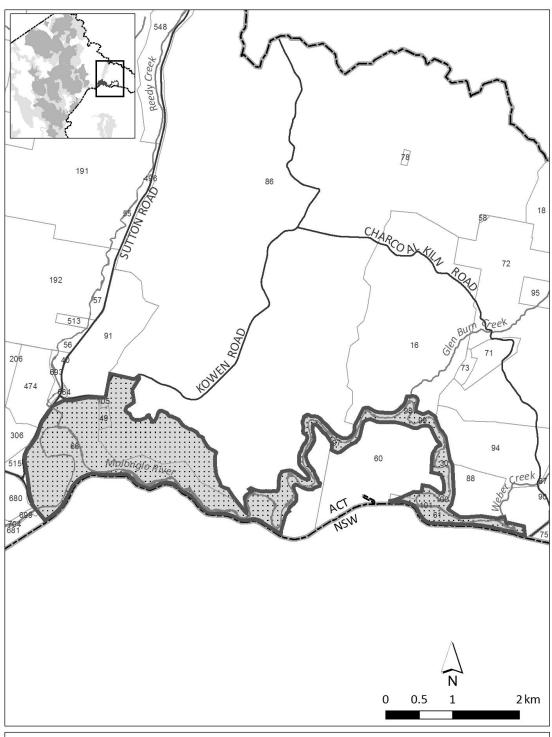
## Schedule 3 Lower Molonglo River Corridor

(see sch 1 item 2)



## Schedule 4 Molonglo Gorge Nature Reserve

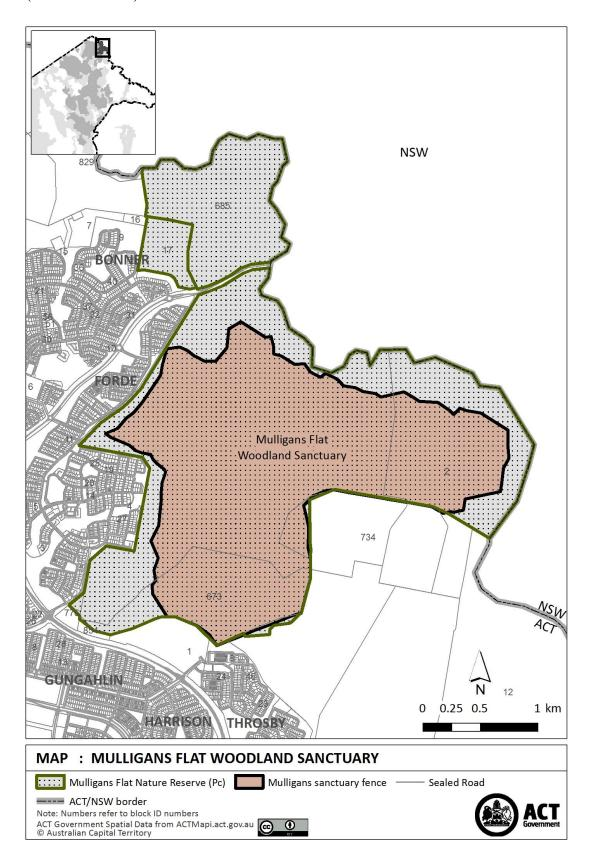
(see sch 1 item 3)





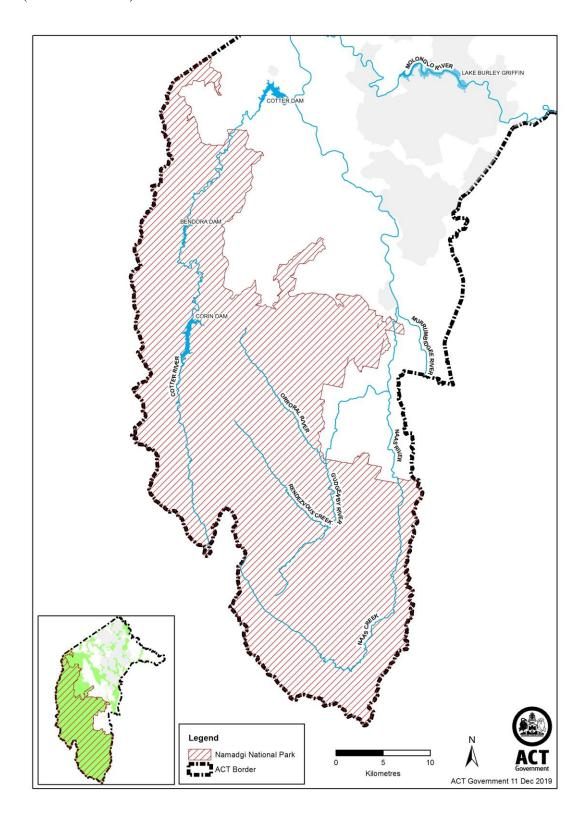
## Schedule 5 Mulligans Flat Woodland Sanctuary

(see sch 1 item 4)



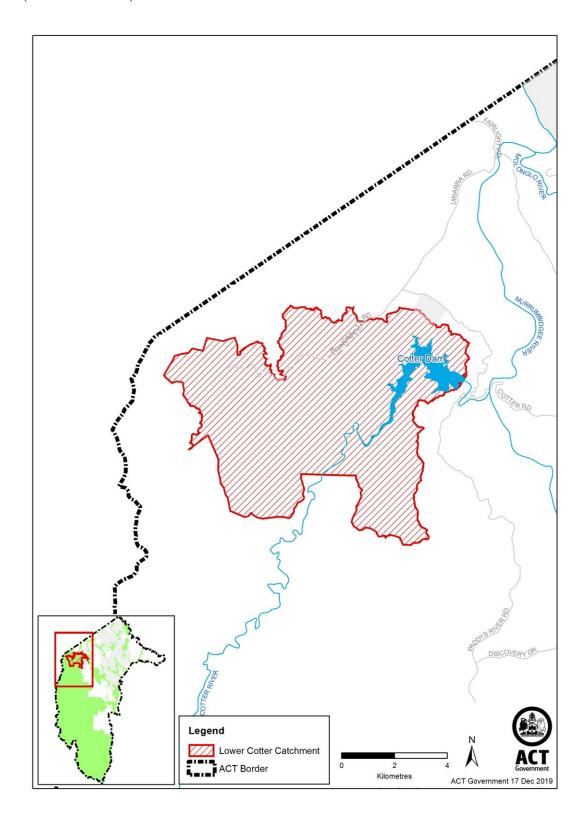
## Schedule 6 Namadgi National Park

(see sch 1 item 5)



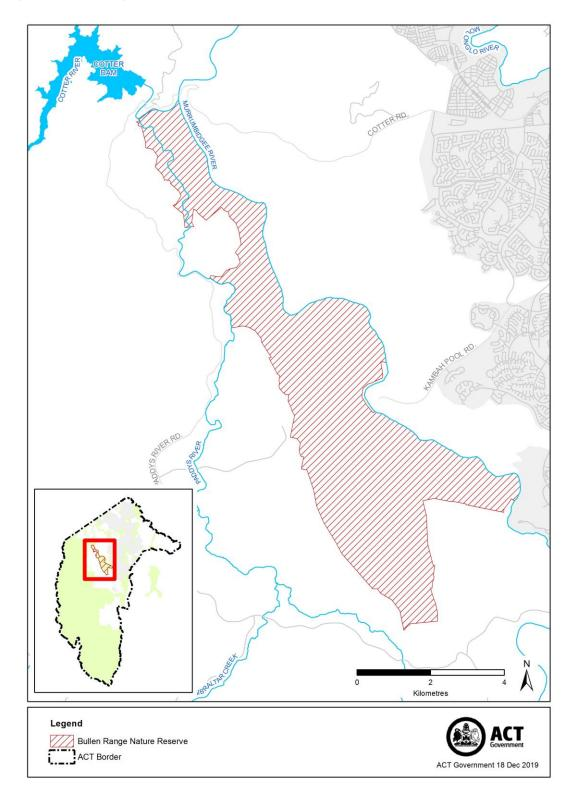
## Schedule 7 Lower Cotter Catchment

(see sch 1 item 6)



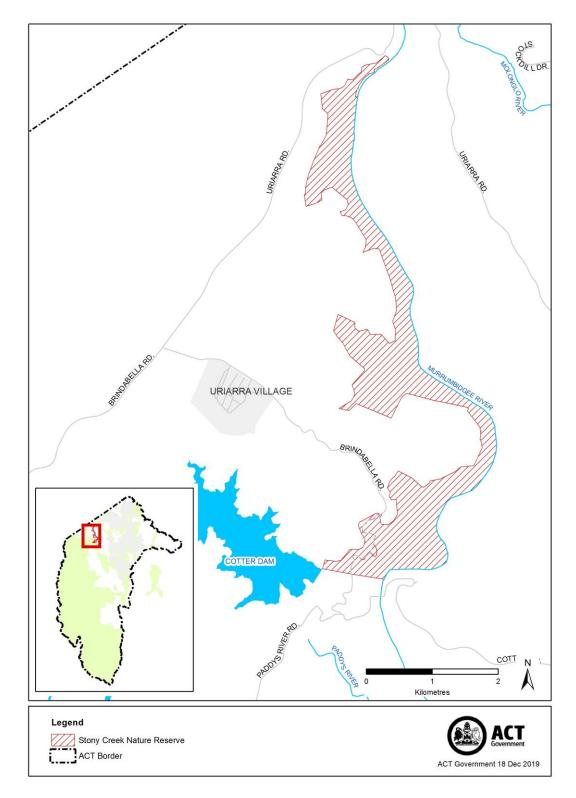
# Schedule 8 Bullen Range Nature Reserve, west of the Murrumbidgee River

(see sch 1 item 7)



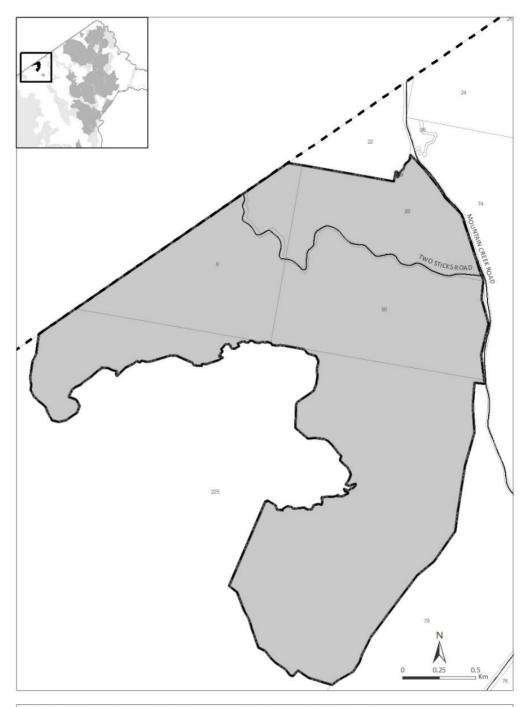
# Schedule 9 Stony Creek Nature Reserve, west of the Murrumbidgee River

(see sch 1 item 8)



#### Schedule 10 **Sherwood Forest Special Purpose Reserve**

(see sch 1 item 9)



#### MAP 12: SPECIAL PURPOSE RESERVE LOCATION SHERWOOD FOREST, COREE

Special Purpose Reserve (Pd) - - ACT Border

Note: Numbers refer to block ID numbers Interactive maps are available at www.actmapi.act.gov.au (reference number 382)