Nature Conservation (Reserves—IUCN Categories) Assignment 2021

Notifiable instrument NI2021-224

made under the

Nature Conservation Act 2014, s 172 (Assignment of reserves to IUCN categories)

1 Name of instrument

This instrument is the *Nature Conservation (Reserves—IUCN Categories) Assignment 2021.*

2 Commencement

This instrument commences on the day after its notification day.

3 Assignment

- (1) The IUCN category identified in column 3 of an item in schedule 1 is assigned to the reserve identified in column 2 of schedule 1 for the item.
- (2) A reserve identified in column 2 of schedule 1 (other than items 10, 16, 19, 20, 21, 23, 24, 33, 36, 50 and 51) is the area identified in the activities declaration for the reserve under the Act, section 256.

Note Declarations made under the Act, section 256 may be found at https://www.legislation.act.gov.au/a/2014-59/#regulate

- (3) The reserve identified in item 10 of schedule 1 is the area identified in the map in schedule 2.
- (4) The reserve identified in item 16 of schedule 1 is the area identified in the map in schedule 3.
- (5) The reserve identified in item 19 of schedule 1 is the area identified in the map in schedule 4.
- (6) The reserve identified in item 20 of schedule 1 is the area identified in the reserve closure instrument under the Act, section 259.

Note Reserve closure declarations made under the Act, s 259 may be found at https://www.legislation.act.gov.au/a/2014-59/#regulate

(7) The reserve identified in item 21 of schedule 1 is the area identified in the map in schedule 5.

- (8) The reserve identified in item 23 in schedule 1 is the area identified in the map in schedule 6.
- (9) The reserve identified in item 24 in schedule 1 is the area identified in the map in schedule 7.
- (10) The reserve identified in item 33 in schedule 1 is the area identified in the map in schedule 8.
- (11) The reserve identified in item 36 in schedule 1 is the area identified in the map in schedule 9.
- (12) The reserve identified in item 50 in schedule 1 is part Belconnen approved rural block 1633 as identified in the map in schedule 10.
- (13) The reserve identified in item 51 in schedule 1 is Tuggeranong approved rural blocks 130, 1441 & 1305 as identified in the map in schedule 11.
 - Note 1 IUCN category is defined in the Act, s 171.
 - Note 2 The Act, s 171 refers to the Environment Protection and Biodiversity Conservation Act 1999 (Cwlth) (EPBC Act), s 346 (1). The EPBC Act, s 346 permits the regulations under the EPBC Act to prescribe IUCN categories. The IUCN categories are prescribed by the Environment Protection and Biodiversity Conservation Regulations 2000 (Cwlth), reg 10.03H.
 - Note 3 IUCN refers to the International Union for Conservation of Nature (see the Act, pt 8.2, note.

4 Revocation

The *Nature Conservation (Reserves—IUCN Categories) Assignment 2016* (NI2016-526) is revoked.

Ian Walker Conservator of Flora and Fauna 13 April 2021

Schedule 1 ACT reserve IUCN categories

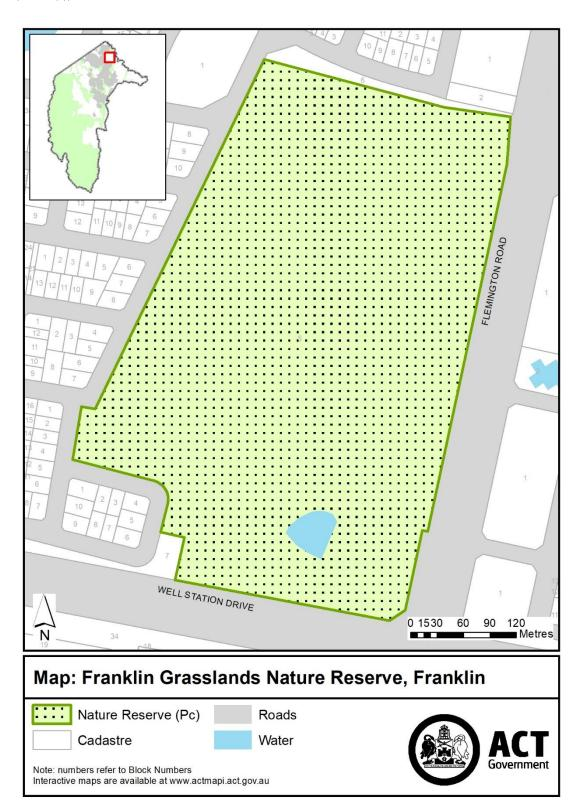
(See s 3 (1))

column 1	column 2 reserve	column 3 IUCN category
1	Aranda Bushland Nature Reserve	IV
2	Black Mountain Nature Reserve	IV
3	Bruce Ridge Nature Reserve	IV
4	Bullen Range Nature Reserve	IV
5	Callum Brae Nature Reserve	IV
6	Cooleman Ridge Nature Reserve	IV
7	Crace Grasslands Nature Reserve	IV
8	Dunlop Grasslands Nature Reserve	IV
9	Farrer Ridge Nature Reserve	IV
10	Franklin Grasslands Nature Reserve	IV
11	Gigerline Nature Reserve	IV
12	Goorooyarroo Nature Reserve	IV
13	Gossan Hill Nature Reserve	IV
14	Gungaderra Grassland Nature Reserve	IV
15	Isaacs Ridge Nature Reserve	IV
16	Jarramlee and West Macgregor Grasslands Nature Reserve	IV
17	Jerrabomberra West Grasslands Nature Reserve	IV
18	Jerrabomberra Wetlands Nature Reserve	IV
19	Justice Robert Hope Park	IV
20	Kinlyside Nature Reserve	IV
21	Kowen Escarpment Nature Reserve	IV
22	McQuoids Hill Nature Reserve	IV
23	Molonglo Gorge Nature Reserve	IV
24	Molonglo River Nature Reserve	IV
25	Mount Ainslie Nature Reserve	IV
26	Mount Majura Nature Reserve	IV
27	Mount Mugga Mugga Nature Reserve	IV
28	Mount Painter Nature Reserve	IV
29	Mount Pleasant Nature Reserve	IV
30	Mount Taylor Nature Reserve	IV
31	Mulanggari Grasslands Nature Reserve	IV

32	Mulligans Flat Nature Reserve	IV
33	Nadjung Mada Nature Reserve (Provisional Name) Note Nadjung Mada Nature Reserve is the provisional name for the nature reserve located in the division of Kenny and it is intended the name will be formally determined under the Public Place Names Act 1989.	IV
34	Namadgi National Park	II
35	Namadgi National Park - Bimberi Wilderness Area	Ib
36	Namadgi National Park - Old Naas Travelling Stock Route Nature Reserve	IV
37	Oakey Hill Nature Reserve	IV
38	O'Connor Ridge Nature Reserve	IV
39	Percival Hill Nature Reserve	IV
40	Red Hill Nature Reserve	IV
41	Rob Roy Range Nature Reserve	IV
42	Stony Creek Nature Reserve	IV
43	Swamp Creek Nature Reserve	IV
44	The Pinnacle Nature Reserve	IV
45	Tidbinbilla	П
46	Tuggeranong Hill Nature Reserve	IV
47	Urambi Hills Nature Reserve	IV
48	Wanniassa Hills Nature Reserve	IV
49	Woodstock Nature Reserve	IV
50	Unnamed reserve - Belconnen	IV
51	Unnamed reserve - Tuggeranong	IV

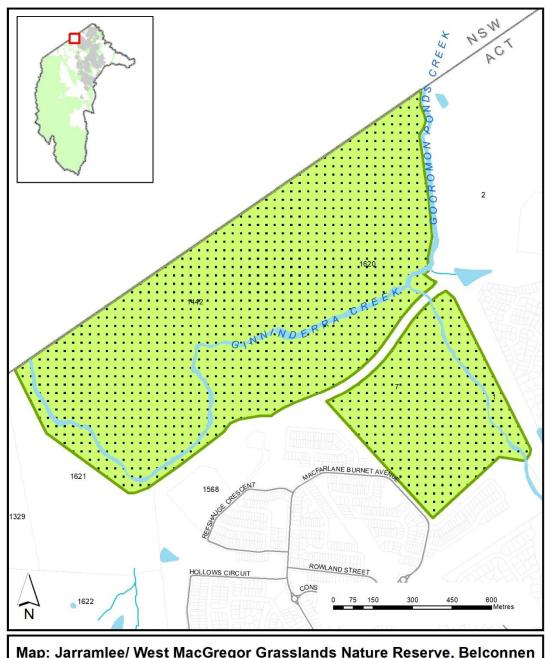
Schedule 2 Franklin Grasslands Nature Reserve

(see s 3 (3))



Schedule 3 Jarramlee and West Macgregor Grasslands Nature Reserve

(see s 3 (4))

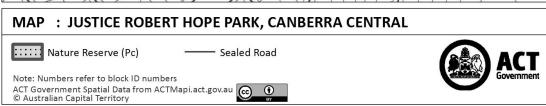




Schedule 4 Justice Robert Hope Park

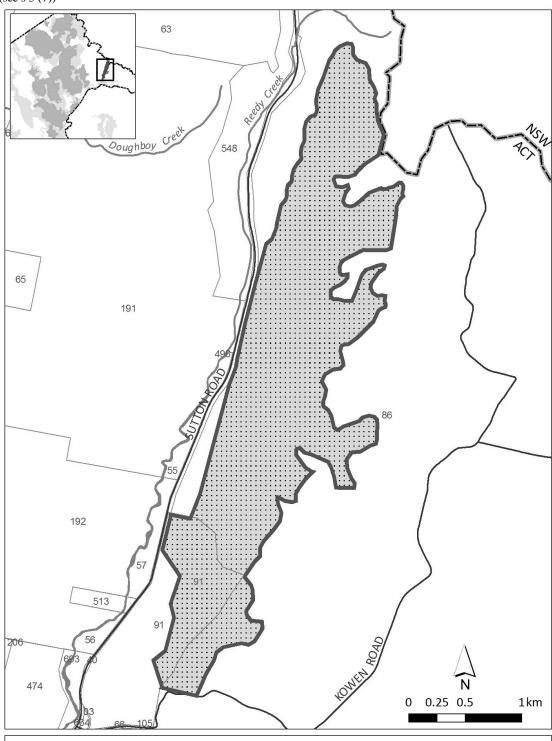
(see s 3 (5))





Schedule 5 Kowen Escarpment Nature Reserve

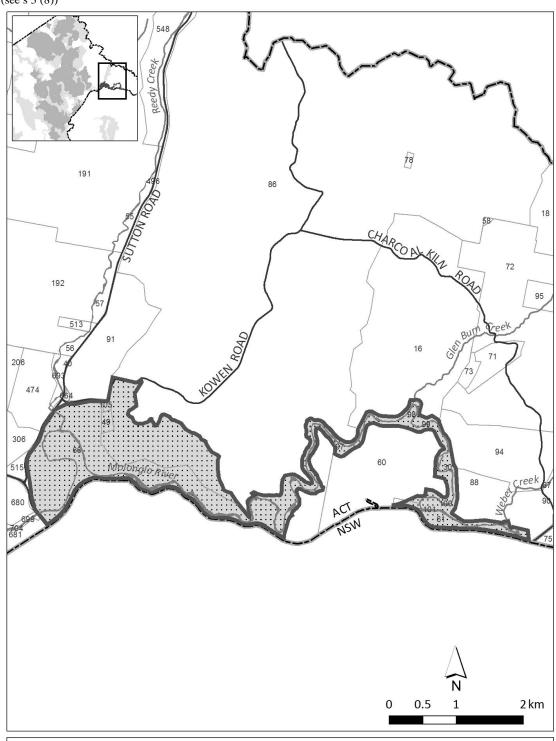
(see s 3 (7))





Schedule 6 Molonglo Gorge Nature Reserve

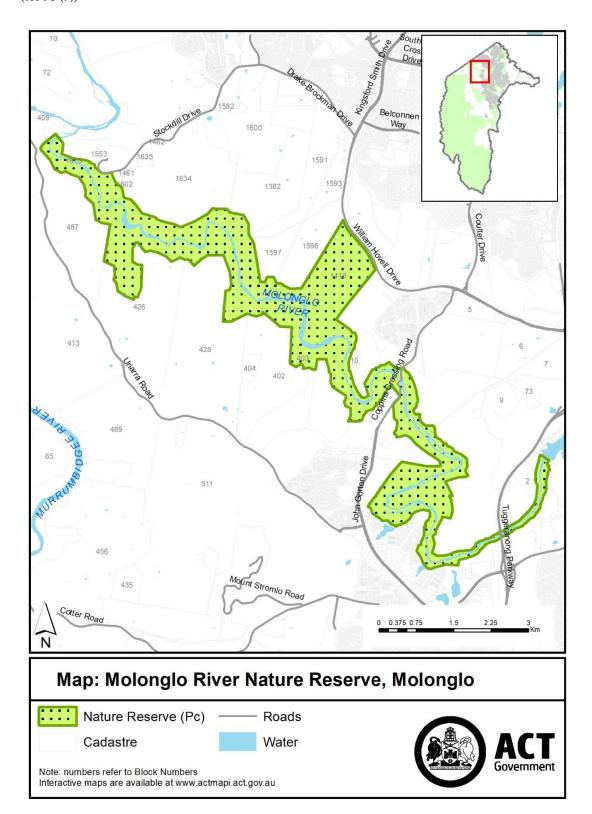
(see s 3 (8))





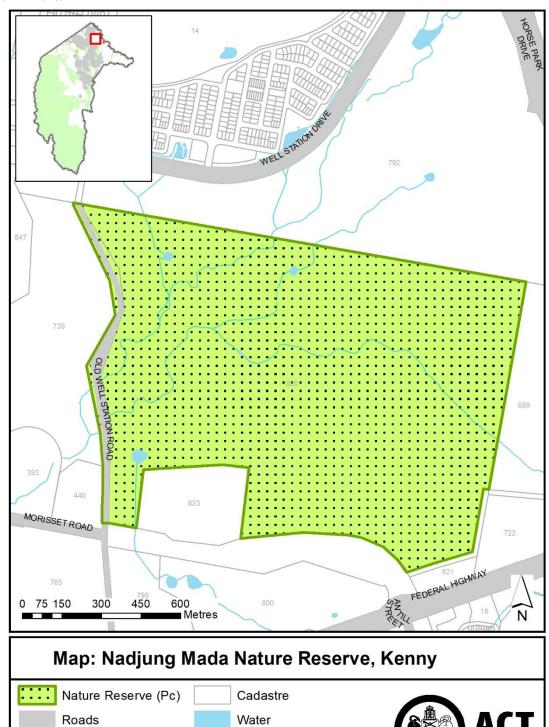
Schedule 7 Molonglo River Nature Reserve

(see s 3 (9))



Schedule 8 Nadjung Mada Nature Reserve (Provisional Name)

(see s 3 (10))



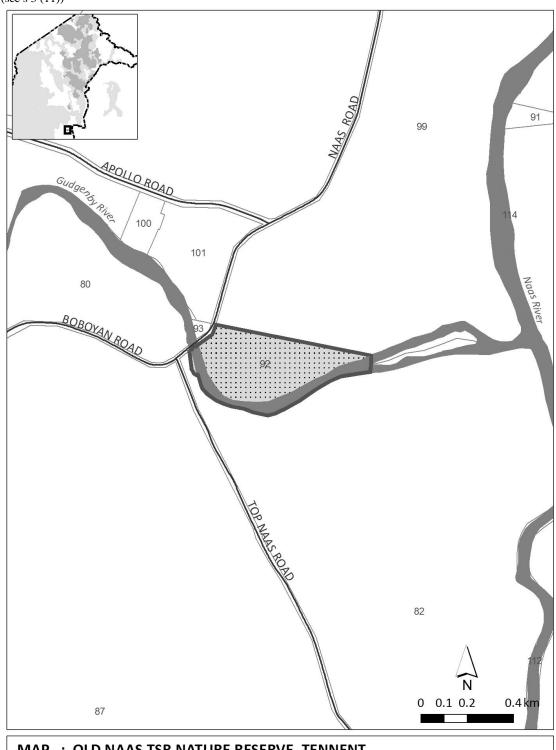
Note: numbers refer to Block Numbers

Interactive maps are available at www.actmapi.act.gov.au

Government

Schedule 9 Namadgi National Park—Old Naas **Travelling Stock Route**

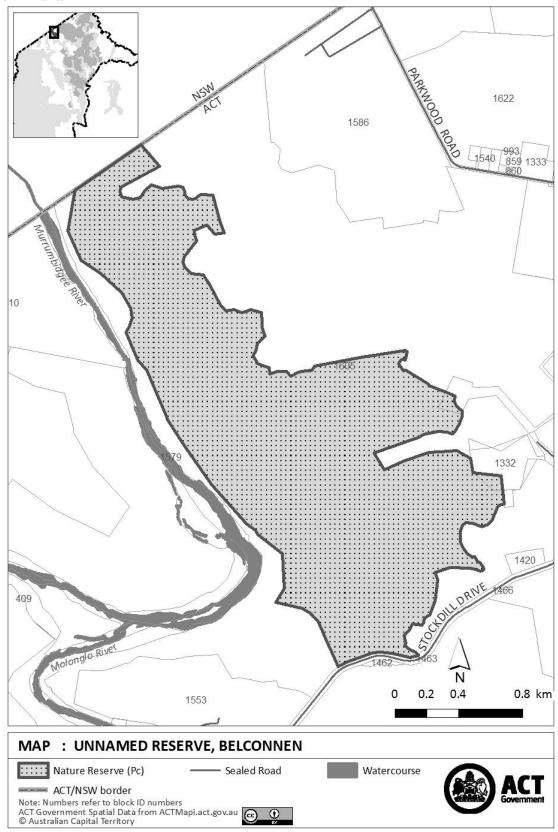






Schedule 10 Unnamed reserve—Belconnen

(see s 3 (12))



Schedule 11 Unnamed reserve—Tuggeranong

(see s 3 (13))

